Monthly Noise & Operations Report

February 2021

U

Prepared by: Korey Barnes Environmental & Noise Analyst



Introduction:

DeKalb-Peachtree Airport (PDK) is located in a highly noise-sensitive area as it is surrounded by residential communities. Aircraft noise is noise pollution generated by an aircraft, and February occur during all phases of flight. For instance, while aircraft are on the ground, taxiing, operating auxiliary power units (APUs), and conducting run-ups February contribute noise pollution to the surrounding areas. While aircraft are in the air, noise pollution can occur underneath and to the sides of departure and arrival paths.

The primary goal of the **PDK Good Neighbor Program** is to serve as a community-based program with aims to reduce aircraft noise levels in the vicinity of the airport. Since its inception, the program has sought to increase awareness of airport operations and develop airport/community partnerships with the surrounding cities of Chamblee, Doraville, Dunwoody, Brookhaven, North Atlanta (including the Buckhead community), and others. The program is a multifaceted one that uses many approaches to convey information in a succinct manner.

The program strives to reduce overall aircraft noise disturbances by soliciting airport-user involvement. Community and airport participation, learning, and cooperation are the keys to the program's success.

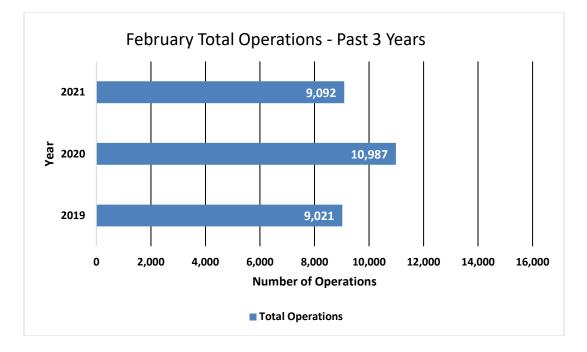
This report provides a monthly summary of airport operations, noise disturbances, and impacts to the surrounding neighborhoods to airport users and the surrounding communities.

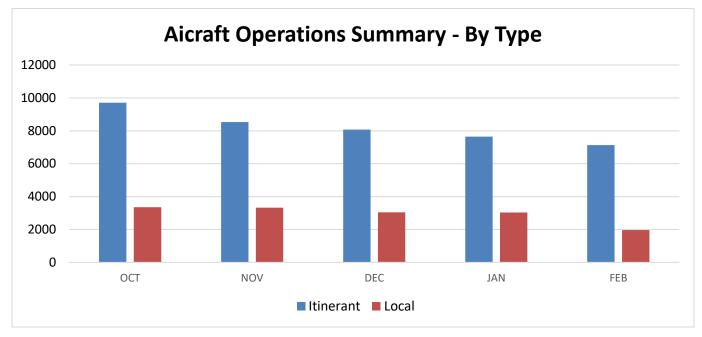
February	2021	Aircraft	Operations:

	This Month	This Month, Last Year (February 2020)	% Change from February 2020	5-Year Average for Month		
Total Operations	9,092	10,987	-17.25%	10,519		
Itinerant	7,134	7,999	-10.81%	7,971		
Local	1,958	2,988	-34.47%	2,548		
Voluntary Curfew Ops	313	280	11.79%	308		
Prior Authorization	125	(2) Noise disturbance calls associated with these flights.(3) Voluntary curfew ops were associated with these flights.				

Prior Authorization	Aircraft certified by the FAA with a max gross take-off weight greater than
(Section 6-93 Code)	75,000 pounds
Operation	One take-off or landing. Touch-and-go counts as two operations
ltinerant	Non-touch-and-go (regular operations)
Local	Operations within 20 miles of Airport
Voluntary Curfew Ops	Operations that occur between the hours of 11:00 p.m. and 6:00 a.m.

February 2021 Aircraft Operations Summary



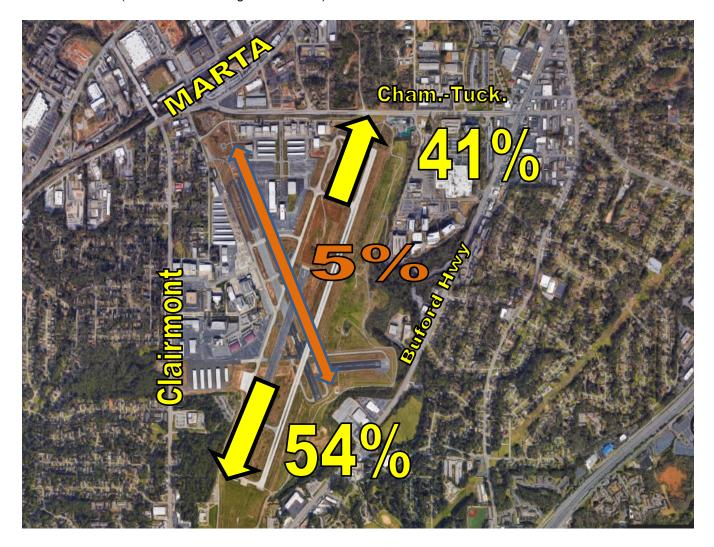


2020 Total Operations	2020 Total Operations as of February 2020	Total 2021 Ops as of February 2021
138,420	24,360	19,764 <mark>(-18.87%)</mark>

	2021 Operations by Month						
	ltinerant	Local	Total Tower- Recorded Operations	Voluntary Curfew			
JAN	7,643	3,029	10,672	262			
FEB	7,134	1,958	9,092	313			
MAR							
APR							
MAY							
JUN							
JUL							
AUG							
SEP							
ОСТ							
NOV							
DEC							

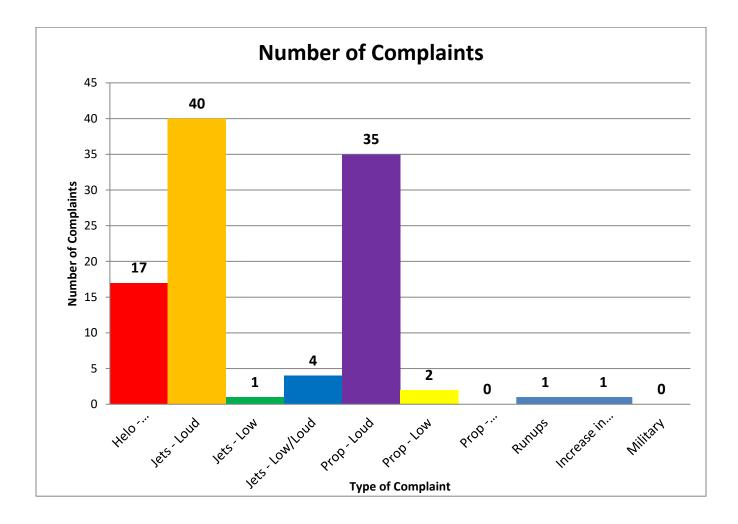
Runway Mode of Operations – February 2021

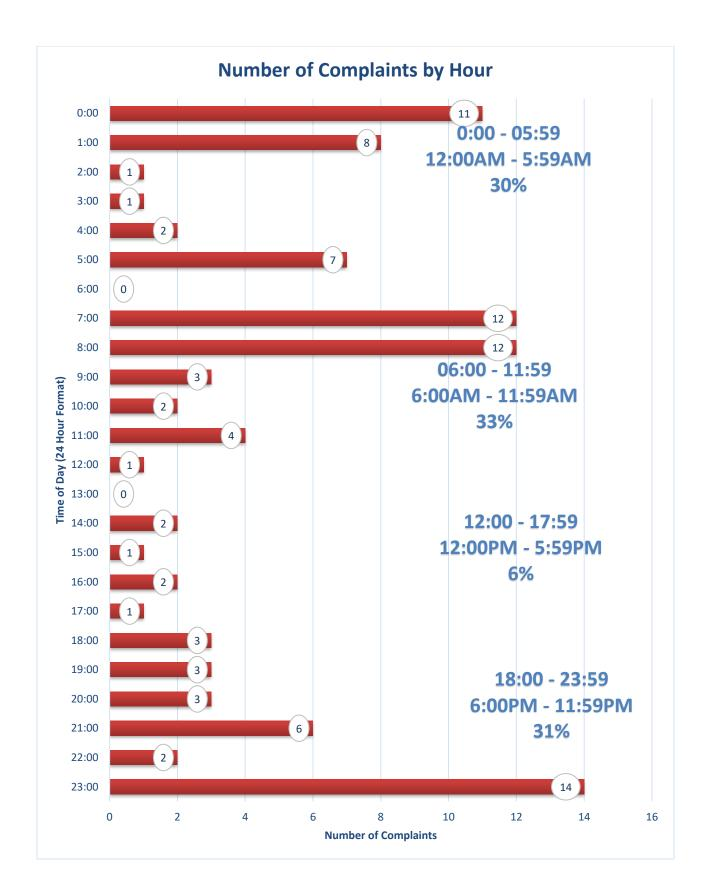
Directional use of runways has a major effect on flight patterns and the areas affected by flight operations. Weather and wind direction generally determines runway selection. When the tower is open, the FAA Air Traffic Control Tower determines the directional use of the runways. When possible, the tower will try to keep operations on a northbound flow (takeoffs and landings *to* the north) for noise abatement.

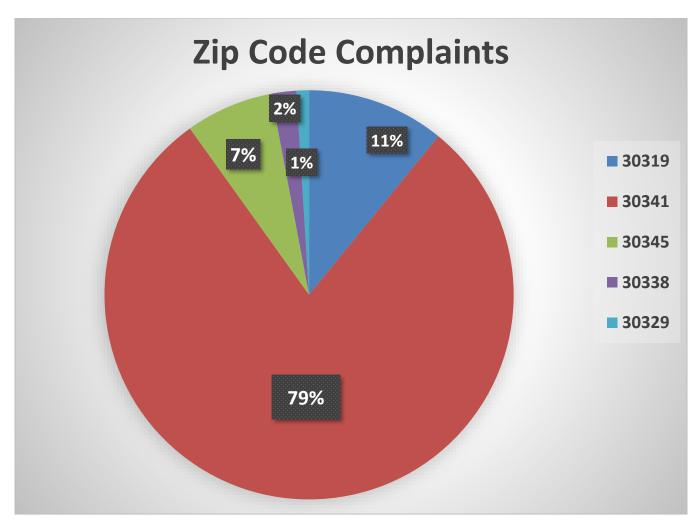


Noise Disturbance Summary

Total complaints for February 2021	Monthly Complaint Average 2021	February 2021 Complaints per Household (minus top two/Households)	February 2021 Complaints per Household All Inclusive
101	90	2.6	7.8





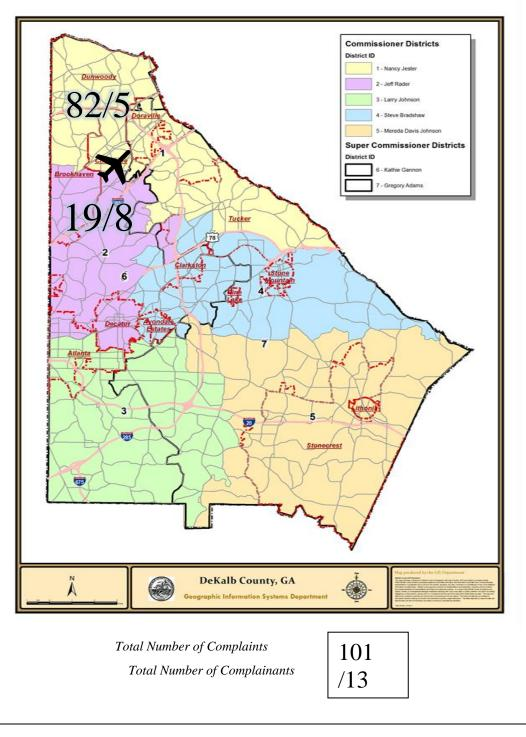


Zip Code Guide								
Zip Code	Zip Code Community % of Complaint							
30319	Brookhaven	11%						
30341	Chamblee - North	79%						
30345	Chamblee – South	7%						
30338	Dunwoody	2%						
30329	North Druid Hills	1%						

Complaints by Caller

Name	Address	City	Zip Code	Complaints
Anon - 2	Nancy Ln NE	Atlanta	30345	1
Lynch	2430 Circlewood Rd NE	Atlanta	30345	1
Bailie	1799 Tobey Rd.	Chamblee	30341	19
Ledford	3811 Harts Mill Ln	Atlanta	30319	6
Anon -1	Dresden Dr	Atlanta	30341	53
Yates	1889 9th Street	Chamblee	30341	5
Chidiac	1208 Pelly Cir NE	Atlanta	30319	3
Brooks	3801 Briarcliff Rd NE	Atlanta	30345	1
Lennon	1802 Tobey Road	Atlanta	30341	3
Gokce	1955 Fairway Circle NE	Atlanta	30319	2
Barnard	2502 Flair Knoll Court	Atlanta	30345	4
Elwell	1513 Laurel Park Cir	Atlanta	30329	1
Nichols	4500 Orleans Ct	Dunwoody	30338	2

Complaints per Commission District



There were **0** complainant(s) outside of DeKalb County with **0** complaint(s) total. There were **0** complainant(s) with an unknown address with **0** complaint(s) total

Correlation Chart of Noise Complaints to Operations

Chart Legend:

= Complaint + high noise event = Complaint + PDK curfew operation

= Complaint + high noise + PDK curfew operation

The airport correlated 101 (100%) out of 101 complaints:

- 97 or 96.0% of the noise complaints were found to be Direct correlations
- 4 or 4.0% were Indirect correlations to operations
- 0 or 0.0% were Not Correlated.
- **Direct** = Linked to a **specific flight operation to/from PDK** over a house/monitor (NOMS or manual correlation).
- Indirect = Not linked to a specific flight operation (take-off thrust, reverse thrust; maintenance run-ups)
 OR flight operation not originating or terminating at PDK.
- Not correlated = There was no noise event and/or aircraft track based on either NOMS correlation or manual research.

Definitions:

NOMS: Noise and Operations Monitoring System	Op Type : Operation; A pproach, D eparture, or O verflight
Name: Name of Complainant	
Offense Start: Date/Time of offense to complainant	Flight ID: Tail number of aircraft or military call sign
Flight Time: Actual Date/Time of correlated offense	NMS: Noise Monitoring Station
Rwy: Runway	LMAX: Maximum A-weighted sound level for a given event

Please contact: *Korey Barnes, Airport Noise and Environmental Analyst*, for more information regarding the PDK Good Neighbor Program at (770) 936-5440 or <u>kbarnes@dekalbcountyga.gov</u>.

PDK maintains a **hotline** that permits residents to report noise concerns by dialing: **(770) 936-5442** or e-mailing: <u>pdknoise@dekalbcountyga.gov</u>

					Aircraft			
Name	Offense Time	Flight Time	RWY	Ops	Туре	Aircraft ID	NMS	Lmax
Anon-1	2/1/2021 0:25	2/1/2021 0:34	21L	А	GLF4	N415QS		
Anon-1	2/1/2021 0:25	2/1/2021 0:34	21L	А	GLF4	N415QS		
Anon-1	2/1/2021 8:12	2/1/2021 7:58	03R	D	H25B	N499PA	NMS03	71.6
Anon-1	2/1/2021 8:23	2/1/2021 8:35	03R	А	GLF6	N922H		
Anon-1	2/1/2021 8:32	2/1/2021 8:37	34	А	B350	N935JC	NMS03	67.7
Anon-1	2/2/2021 0:34	2/2/2021 0:28	03R	D	C560	VET563		
	2/3/2021	2/3/2021						
Anon-1	23:56	23:48	16	А	UNKN	N63AE		
Anon-1	2/4/2021 3:08	2/4/2021 3:06	21R	D	UNKN	N355AE	NMS03	72.9
	2/4/2021	2/4/2021						
Anon-1	23:46	23:51	21R	A	UNKN	N887AE	NMS03	78.3
Amon 1	2/4/2021	2/4/2021	210					70.2
Anon-1	23:50	23:51	21R	A	UNKN	N887AE	NMS03	78.3
Anon-1	2/5/2021 0:15	2/5/2021 0:11	UNK	D	UNKN	N649AE		74.0
Anon-1	2/5/2021 0:30	2/5/2021 0:21	21L	D	AC50	CTL67	NMS03	71.8
Barnar d	2/5/2021 7:20	2/5/2021 7:29	03R	D	C525	N309CJ		
Barnar	2/3/2021 /.20	2/3/2021 7.29	031	U	CJ25	1130903		
d	2/5/2021 7:20	2/5/2021 7:29	03R	D	C525	N309CJ		
Barnar								
d	2/5/2021 7:20	2/5/2021 7:29	03R	D	C525	N309CJ		
Barnar								
d	2/5/2021 7:20	2/5/2021 7:29	03R	D	C525	N309CJ		
Anon-1	2/5/2021 7:40	2/5/2021 7:42	16	D	UNKN	N2AQ		
Chidiac	2/5/2021 8:00	2/5/2021 7:58	03R	D	H25B	N900QC		
Nichols	2/5/2021 8:00	2/5/2021 7:43	03R	D	C172	CGOSM		
Nichols	2/5/2021 8:12	2/5/2021 8:19	03R	А	C560	N220BG		
Chidiac	2/5/2021 8:30	2/5/2021 8:25	03R	D	C560	N220BG		
Anon-1	2/6/2021 1:41	2/6/2021 1:34	16	D	SR22	N732AB		
Anon-1	2/6/2021 1:52	2/6/2021 1:34	16	D	SR22	N732AB		
	2/7/2021	2/7/2021						
Yates	10:02	10:07	21R	D	SR22	N822MS		
Anon-1	2/8/2021 2:18	2/8/2021 2:14	16	D	SR22	N732AB		
Lennon	2/8/2021 5:41	2/8/2021 5:42	03R	D	G280	N284PC		
Lennon	2/8/2021 5:43	2/8/2021 5:42	03R	D	G280	N284PC		
Anon-1	2/8/2021 5:44	2/8/2021 5:42	03R	D	G280	N284PC		
Lennon	2/8/2021 5:53	2/8/2021 5:44	03R	D	BE40	N109NS	NMS03	75.7
	2/8/2021	2/8/2021						
Yates	20:08	20:33	21L	А	GLF4	EDG132		
Chidiac	2/9/2021 0:56	2/9/2021 0:56	21R	D	UNKN	CTL67		

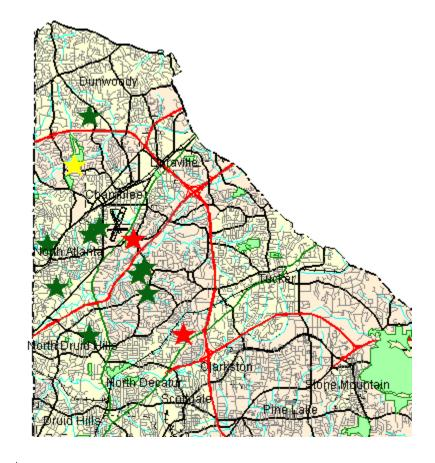
	2/9/2021	2/9/2021						
Anon-1	19:49	19:53	03R	А	GLF4	TFF938		
741011 1	2/9/2021	2/9/2021	0011	<i>/</i> 、		111550		
Brooks	20:46	20:42	34	А	C56X	EJA589	NMS04	74.4
BIOOKS	2/10/2021	2/10/2021	51			237 (303		,
Anon-1	1:08	1:08	03R	D	AC50	CTL67		
7410111	2/10/2021	2/10/2021	0011		7.050			
Anon-1	4:59	4:51	03R	D	CL35	LXJ591	NMS03	71.2
7410111	2/10/2021	2/10/2021	0011			2/0331	1111303	, 1.2
Anon-1	5:04	4:51	03R	D	CL35	LXJ591	NMS03	71.2
711011 1	2/10/2021	2/10/2021	051			2/(3331	1111303	7 1.2
Anon-1	14:00	13:48	21L	D	UNKN	N637P		
	2/11/2021	2/11/2021	211			110571		
Anon-1	14:13	13:57	21L	D	C68A	EJA601	NMS03	72
	2/12/2021	2/12/2021	211			LIAUUI	1111303	12
Anon-1	1:49	1:52	21L	А	E135	N926FM		
AIIOII-1	2/14/2021	2/14/2021	211	~	L133	UNKNOW		
Anon-1	7:43	8:06	8R	D	B738	N		
Anon-1	2/14/2021	2/14/2021	on	U	0730	UNKNOW		
West	7:45	8:06	8R	D	B738	N		
West	2/15/2021	2/15/2021	on	D	0/30			
Anon 1	2715/2021	2715/2021 23:32	21L	D	AC50	CTL66	NMS03	77
Anon-1			211		ACSU		11111303	//
Anon 1	2/15/2021 23:59	2/15/2021 23:47	211	D				
Anon-1			21L	D	PA32	N15554		
Anon 1	2/17/2021 0:23	2/17/2021 0:28	21L	^	C560	N953F		
Anon-1	2/17/2021	2/17/2021	ZIL	A	0.00	119555		
Ledford	11:30	11:21	34	D	UNKN	N46CL		
Leuioru	2/17/2021	2/17/2021	54	D	UNKN	IN40CL		
Yates	2/1//2021 21:05	2/1//2021	21L	А	CL35	EJA700		
Tates	2/18/2021	2/18/2021	211	A		LJA700		
Anon-1	23:06	23:25	21L	А	AC50	CTL67		
Anon-1	2/18/2021	2/18/2021	ZIL	A	ACJU			
Anon-1	2/18/2021 23:40	2/16/2021	21L	А	AC50	CTL67		
Anon-1	2/19/2021	2/19/2021	211	A	ACJU			
Anon-1	4:55	4:48	21L	D	C525	N525JW	NMS03	77.3
AHOH-1			ZIL	U	0525	10222100	10101303	//.5
Anon 1	2/19/2021 11:48	2/19/2021 11:35	03R	D		NEQDI		
Anon-1		2/20/2021	USK	D	H25B	N58BL		
Anon 1	2/20/2021		020		DEDO	CTE 916		
Anon-1	0:31	0:26	03R	D	BE20	CTE816		
Lodford	2/20/2021	2/20/2021	24			NGORUD		
Ledford	16:42	16:37	34	D	UNKN	N608HR		
المطلح سيا	2/20/2021	2/20/2021	021			NGOOLID		
Ledford	18:48	18:44	03L	D	UNKN	N608HR		
Deilie	2/21/2021	2/21/2021	0.0			UNKNOW		
Bailie	7:00	6:40	8R	D	E75S	Ν		

Gokce 21:10 21:06 21 D C560 N469ES NMS02 Anon-1 2/22/2021 2/22/2021 UNKNOW Image: Constraint of the conston the constraint of the conston the constraint of the co		2/21/2021	2/21/2021						
2/22/2021 2/22/2021 0 A359 N Anon-1 0:16 0:10 9R D A359 N 2/22/2021 2/22/2021 2/22/2021 Anon-1 1:17 1:11 21L D FA20 KFS71 NMS03 Anon-1 1:18 1:11 21L D FA20 KFS71 NMS03 Anon-1 1:130 11:33 21L A GLF5 NS50DX Anon-1 11:30 11:33 21L A GLF5 NS50DX 2/22/2021 2/22/2021 2/22/2021 2/22/2021 Yates 19:06 19:02 UNK D UNKN NSQV NMS03 2/23/2021 2/23/2021 2/23/2021 2/23/2021 Jaino+1 16:54 16:55 21L D C650 N750CK NMS03 Anon-1 16:54 16:55 21L D C650 N750CK NMS03 Anon-1 5:04 4:55 03R D <td>Gokce</td> <td></td> <td></td> <td>21L</td> <td>D</td> <td>C560</td> <td>N469ES</td> <td>NMS02</td> <td>76.1</td>	Gokce			21L	D	C560	N469ES	NMS02	76.1
Anon-1 0:16 0:10 9R D A359 N I Anon-1 2/22/2021 2/22/2021 NMS03 Anon-1 1:17 1:11 21L D FA20 KFS71 NMS03 Anon-1 1:18 1:11 21L D FA20 KFS71 NMS03 Anon-1 1:13 1:13 21L A GLF5 N550DX 2/22/2021 2/22/2021 NMS02 <					_				
2/22/2021 2/22/2021 D FA20 KFS71 NMS03 Anon-1 1:17 1:11 21L D FA20 KFS71 NMS03 Anon-1 1:18 1:11 21L D FA20 KFS71 NMS03 Anon-1 1:18 1:11 21L D FA20 KFS71 NMS03 Anon-1 1:30 11:33 21L A GLF5 N550DX 1 Anon-1 11:30 11:32 UNK D UNKN NSQV NMS02 2/22/2021 2/22/2021 2/22/2021 UNK D UNKN NS53AE NMS03 2/23/2021 2/23/2021 10:01 21R D UNKN N330TY Anon-1 16:54 16:58 21R A UNKN N330TY Anon-1 1:00 0:58 03R D UNKN N3084 2/24/2021 2/24/2021 2/24/2021 2/24/2021 A A C50 </td <td>Anon-1</td> <td></td> <td></td> <td>9R</td> <td>D</td> <td>A359</td> <td></td> <td></td> <td></td>	Anon-1			9R	D	A359			
Anon-1 1:17 1:11 21L D FA20 KFS71 NMS03 Anon-1 1:18 1:11 21L D FA20 KFS71 NMS03 Anon-1 1:18 1:11 21L D FA20 KFS71 NMS03 Anon-1 1:130 11:33 21L A GLF5 N550DX - 2/22/2021 2/22/2021 2/22/2021 - - - - 2/2/2/021 2/22/2021 2/22/2021 - - - - Yates 19:06 19:02 UNK D UNKN NS53AE NMS03 Lynch 10:02 2/23/2021 2/23/2021 - - - - Anon-1 16:54 16:55 21R A UNKN N330TY - - Anon-1 1:00 0:55 21L D C650 N750CK NMS03 Anon-1 5:04 4:55 03R D<	-			-					
2/22/2021 2/22/2021 2/22/2021 FA20 KFS71 NMS03 Anon-1 1:18 1:11 212 D FA20 KFS71 NMS03 2/22/2021 2/22/2021 2/22/2021 A GLF5 NS50DX A Elwell 18:46 18:32 UNK D UNKN NSQV NMS02 Yates 19:06 19:02 UNK D UNKN NS53AE NMS03 Lynch 10:02 10:01 21R D UNKN N98PC NMS04 2/23/2021 2/23/2021 2/23/2021 2/23/2021 A UNKN N330TY Anon-1 16:54 16:58 21R A UNKN N330TY Anon-1 1:00 0:58 03R D AC50 CTL67 Anon-1 1:00 0:58 03R D UNKN N2088K Anon-1 5:04 4:55 03R D UNKN N2088K <t< td=""><td>Anon-1</td><td></td><td></td><td>21L</td><td>D</td><td>FA20</td><td>KFS71</td><td>NMS03</td><td>79.6</td></t<>	Anon-1			21L	D	FA20	KFS71	NMS03	79.6
Anon-1 1:18 1:11 21L D FA20 KFS71 NMS03 Anon-1 11:30 11:33 21L A GLF5 NS50DX Image: Constraint of the second se	-								
2/22/2021 2/22/2021 Anon-1 11:33 21L A GLF5 N550DX 2/22/2021 2/22/2021 2/22/2021 2/22/2021 2/22/2021 2/22/2021 2/22/2021 2/22/2021 2/22/2021 2/22/2021 2/22/2021 2/22/2021 2/22/2021 2/22/2021 2/22/2021 2/22/2021 2/22/2021 2/23/2021 2/23/2021 2/23/2021 2/23/2021 2/23/2021 2/23/2021 2/23/2021 2/23/2021 2/23/2021 2/23/2021 2/23/2021 2/23/2021 2/23/2021 2/23/2021 2/23/2021 2/24/202	Anon-1			21L	D	FA20	KFS71	NMS03	79.6
Anon-1 11:30 11:33 21L A GLF5 N550DX Image: constraint of the state of									
2/22/2021 2/22/2021 2/22/2021 NK D UNKN N5QV NMS02 2/22/2021 2/22/2021 2/22/2021 UNK D UNKN N553AE NMS03 2/23/2021 2/23/2021 UNK D UNKN N553AE NMS03 2/23/2021 2/23/2021 UNK D UNKN N98PC NMS04 2/23/2021 2/23/2021 2/23/2021 UNKN N330TY NMS04 Anon-1 16:54 16:55 21L D C650 N750CK NMS03 Anon-1 1:00 0:58 03R D AC50 CTL67 Image: Comparison of the comparison of th	Anon-1			21L	А	GLF5	N550DX		
Elwell 18:46 18:32 UNK D UNKN N5QV NMS02 Yates 19:06 2/22/2021 UNK D UNKN N553AE NMS03 Lynch 10:02 2/23/2021 Z/23/2021 UNKN N98PC NMS04 Anon-1 16:54 16:58 21R A UNKN N33OTY MMS03 Anon-1 16:54 16:58 21R A UNKN N33OTY MMS03 Anon-1 17:75 16:55 21L D C650 N750CK NMS03 Anon-1 10:00 0:58 03R D AC50 CTL67 MMS03 Anon-1 5:04 4:55 03R D UNKN N2088K MMS03 MMS03 Anon-1 5:10 4:55 03R D UNKN N2088K MMS04 MMS04 Anon-1 7:42 7:20 21L D E545 N794BC MMS04 MMS04 MMS04									
2/22/2021 2/22/2021 2/22/2021 UNK D UNKN N553AE NMS03 2/23/2021 2/23/2021 2/23/2021 2/23/2021 2/23/2021 10:01 21R D UNKN N98PC NMS04 10:02 10:01 21R D UNKN N98PC NMS04 10:02 10:01 21R D UNKN N98PC NMS04 10:02 10:01 21R D UNKN N30TY 10:01 21R D C650 N750CK NM503 10:01 212/24/2021 2/24/20	Elwell			UNK	D	UNKN	N5QV	NMS02	70.7
Yates 19:06 19:02 UNK D UNKN N553AE NMS03 I Lynch 10:02 2/23/2021 2/23/2021 UNKN N98PC NMS04 I Anon-1 16:54 16:58 21R A UNKN N330TY I I Anon-1 16:54 16:55 21L D C650 N750CK NMS03 I Anon-1 17:05 16:55 21L D C650 N750CK NMS03 I Anon-1 1:00 0:58 03R D AC50 CTL67 I </td <td>-</td> <td></td> <td></td> <td>-</td> <td></td> <td>-</td> <td></td> <td></td> <td>-</td>	-			-		-			-
2/23/2021 2/23/2021 2/23/2021 NMS04 10:02 10:01 21R D UNKN N98PC NMS04 2/23/2021 2/23/2021 2/23/2021 NMS04 NMS04 NMS04 Anon-1 16:54 16:58 21R A UNKN N330TY NMS03 Anon-1 17:05 16:55 21L D C650 N750CK NMS03 Anon-1 10:00 0:58 03R D AC50 CTL67 P Anon-1 5:04 4:55 03R D UNKN N2088K P Anon-1 5:10 4:55 03R D UNKN N2088K P Anon-1 7:42 7:20 21L D E545 N794BC P Anon-1 7:43 7:20 21L D E545 N794BC P Anon-1 7:43 7:20 21L D E545 N794BC P Anon-1 <td>Yates</td> <td></td> <td></td> <td>UNK</td> <td>D</td> <td>UNKN</td> <td>N553AE</td> <td>NMS03</td> <td>76.2</td>	Yates			UNK	D	UNKN	N553AE	NMS03	76.2
Lynch10:0210:0121RDUNKNN98PCNMS04Anon-1 $2/23/2021$ $2/23/2021$ $2/23/2021$ $2/23/2021$ $3/20212$ $3/20212$ $3/20212$ $3/20212$ <				-					_
2/23/2021 2/24/2021 2/24/2021 <t< td=""><td>Lynch</td><td></td><td></td><td>21R</td><td>D</td><td>UNKN</td><td>N98PC</td><td>NMS04</td><td>78.7</td></t<>	Lynch			21R	D	UNKN	N98PC	NMS04	78.7
Anon-1 16:54 16:58 21R A UNKN N330TY Image: constraint of the state of	-,				_				
2/23/2021 2/23/2021 2/23/2021 C650 N750CK NMS03 Anon-1 17:05 16:55 21L D C650 N750CK NMS03 Anon-1 1:00 0:58 03R D AC50 CTL67 Image: Constant Science	Anon-1			21R	А	UNKN	N330TY		
Anon-117:0516:5521LDC650N750CKNMS03Anon-1 $2/24/2021$ $2/24/2021$ $$	-								
2/24/2021 2/24/2021 2/24/2021 AC50 CTL67 AC50 Anon-1 1:00 0:58 03R D AC50 CTL67 AC50 Anon-1 5:04 4:55 03R D UNKN N2088K AC50 CTL67 C50 C5	Anon-1			21L	D	C650	N750CK	NMS03	83.8
Anon-11:000:5803RDAC50CTL67I $2/24/2021$ $2/24/2021$ II <tdi< td=""><td></td><td></td><td></td><td></td><td></td><td></td><td></td><td></td><td></td></tdi<>									
2/24/2021 2/24/2021 2/24/2021 N2088K Anon-1 5:04 4:55 03R D UNKN N2088K 2/24/2021 2/24/2021 2/24/2021 Herror	Anon-1			03R	D	AC50	CTL67		
Anon-1 5:04 4:55 03R D UNKN N2088K Image: constraint of the state of th									
Anon-1 2/24/2021 2/24/2021 UNKN N2088K Image: constraint of the state of the stat	Anon-1			03R	D	UNKN	N2088K		
Anon-1 5:10 4:55 03R D UNKN N2088K I Anon-1 2/24/2021 2/24/2021 D E545 N794BC I Anon-1 7:42 7:20 21L D E545 N794BC I Anon-1 7:43 7:20 21L D E545 N794BC I Anon-1 7:43 7:20 21L D E545 N794BC I I Anon-1 7:43 7:20 21L D E545 N794BC I I Anon-1 7:49 7:34 21R D P28A N103AV I I Bailie 21:10 2/24/2021 I	-								
Anon-1 2/24/2021 2/24/2021 D E545 N794BC Image: constraint of the state of the	Anon-1			03R	D	UNKN	N2088K		
Anon-1 7:42 7:20 21L D E545 N794BC I Anon-1 7:43 7:20 21L D E545 N794BC I I Anon-1 7:43 7:20 21L D E545 N794BC I I Anon-1 7:43 7:20 21L D E545 N794BC I I Anon-1 7:49 7:34 21R D P28A N103AV I I Anon-1 7:49 7:34 21R D P28A N5010 I I Bailie 2/24/2021 2/24/2021 I I I IIIIIIIIIIIIIIIIIIIIIIIIIIIIIIIIIIII	-					-			
Anon-1 2/24/2021 2/24/2021 D E545 N794BC Image: Second S	Anon-1			21L	D	E545	N794BC		
Anon-1 7:43 7:20 21L D E545 N794BC I Anon-1 2/24/2021 2/24/2021 I <td< td=""><td></td><td></td><td></td><td></td><td></td><td></td><td></td><td></td><td></td></td<>									
2/24/2021 2/24/2021 P28A N103AV N103AV Anon-1 7:49 7:34 21R P28A N103AV N103AV 2/24/2021 2/24/2021 2/24/2021 P28A N55010 N103AV N103AV Bailie 21:10 20:46 UNK O P28A N55010 N103AV Bailie 21:10 20:46 UNK O P28A N55010 N103AV Bailie 21:22 21:09 16 D UNKN N445CH N103AV Bailie 21:45 21:41 21L D F2TH N190SA NMS04 Bailie 21:45 21:41 21L D F2TH N190SA NMS04 Bailie 21:45 21:47 UNK O B350 N350WV NMS04 Anon-1 23:32 23:35 21L A DA62 N465CE Image: Alternative and the set of the	Anon-1		• •	21L	D	E545	N794BC		
Anon-1 T:49 T:34 21R D P28A N103AV Image: Married Marr			2/24/2021						
2/24/2021 2/24/2021 2/24/2021 P28A N55010 Bailie 21:10 20:46 UNK O P28A N55010 Bailie 2/24/2021 2/24/2021 UNKN N445CH Image: Constraint of the second seco	Anon-1			21R	D	P28A	N103AV		
Bailie 21:10 20:46 UNK O P28A N55010 I 2/24/2021 2/24/2021 2/24/2021 I									
Bailie 2/24/2021 2/24/2021 UNKN N445CH Image: style="text-align: center;">Image: style="text-align: center;">Image: style="text-align: center;">Image: style="text-align: style="text-align: center;">Image: style="text-align: center;">Image: style="text-align: center;">Image: style="text-align: style="text-align: center;">Image: style="text-align: style="text-align: center;">Image: style="text-align: style="text-align: center;">Image: style="text-align: style="text-align: style="text-align: center;">Image: style="text-align: style="text-align: style="text-align: center;">Image: style="text-align: style="t	Bailie			UNK	0	P28A	N55010		
Bailie 21:22 21:09 16 D UNKN N445CH 2/24/2021 2/24/2021		2/24/2021	2/24/2021						
2/24/2021 2/24/2021 F2TH N190SA NMS04 Bailie 21:45 21:41 21L D F2TH N190SA NMS04 2/24/2021 2/24/2021 2/24/2021 Bailie Bailie N350WV P Bailie 2/24/2021 2/24/2021 VNK O B350 N350WV P Anon-1 23:32 22:335 21L A DA62 N465CE P 2/24/2021 2/24/2021 2/24/2021 P P P P	Bailie			16	D	UNKN	N445CH		
Bailie 21:45 21:41 21L D F2TH N190SA NMS04 2/24/2021 2/24/2021 - <td></td> <td></td> <td></td> <td></td> <td></td> <td></td> <td></td> <td></td> <td></td>									
2/24/2021 2/24/2021 2/24/2021 Bailie Bailie Bailie N350WV Description 2/24/2021 2/24/2021 2/24/2021 2/24/2021 Anon-1 DA62 N465CE Anon-1 2/24/2021 2/24/2021 2/24/2021 Anon-1 DA62 N465CE Anon-1	Bailie			21L	D	F2TH	N190SA	NMS04	72.2
Bailie 21:54 21:47 UNK O B350 N350WV Image: Non-1 Anon-1 2/24/2021 2/24/2021 A A DA62 N465CE Image: Non-1 Image: Non-1 2/24/2021 Image: Non-1 N465CE Image: Non-1 Image: Non-1 <td></td> <td></td> <td></td> <td></td> <td></td> <td></td> <td></td> <td></td> <td></td>									
2/24/2021 2/24/2021 Anon-1 23:32 23:35 21L A DA62 N465CE Image: Constraint of the second secon	Bailie			UNK	0	B350	N350WV		
Anon-1 23:32 23:35 21L A DA62 N465CE 2/24/2021 2/24/2021 -	-								
2/24/2021 2/24/2021	Anon-1			21L	А	DA62	N465CE		
ANON-1 23:34 23:42 21L A AC50 CIL67	Anon-1	23:34	23:42	21L	А	AC50	CTL67		
2/24/2021 2/24/2021									
Anon-1 23:36 23:28 21L D BE36 GTX512 NMS03	Anon-1			21L	D	BE36	GTX512	NMS03	74.3

	2/24/2021	2/24/2021						
Bailie	2/24/2021 23:39	2/24/2021 23:46	211		C208	0000	NMS04	(7.2.2
Ballie			21L	D	C208	PRY02	11111504	67.3
Amora 1	2/24/2021	2/24/2021	211		C200	00/02		74.2
Anon-1	23:55	23:46	21L	D	C208	PRY02	NMS03	74.3
Deilie	2/24/2021	2/24/2021	241		C200	00000		67.2
Bailie	23:57	23:46	21L	D	C208	PRY02	NMS04	67.3
Dette	2/25/2021	2/25/2021	241		D 204	NICOLOL		
Bailie	0:33	0:19	21L	A	P28A	N6919J		
	2/25/2021	2/25/2021						
Anon-1	7:25	7:20	03R	D	E55P	EJA330		
	2/25/2021	2/25/2021						
Bailie	8:04	8:22	03R	A	LJ75	ТКК800		
	2/25/2021	2/25/2021						
Bailie	8:05	8:22	03R	A	LJ75	TKK800		
	2/25/2021	2/25/2021						
Bailie	8:14	8:22	03R	А	LJ75	TKK800		
	2/25/2021	2/25/2021						
Bailie	8:21	8:35	03R	А	BE55	N4589S		
	2/25/2021	2/25/2021						
Bailie	8:36	8:35	03R	А	BE55	N4589S		
	2/25/2021	2/25/2021						
Bailie	9:10	9:26	03R	А	UNKN	N489AM		
	2/25/2021	2/25/2021						
Bailie	9:15	9:26	03R	А	UNKN	N489AM		
	2/25/2021	2/25/2021						
Bailie	9:26	9:33	03L	Т	UNKN	N704RB		
	2/25/2021	2/25/2021						
Ledford	11:18	11:18	34	D	UNKN	N39HX		
	2/25/2021	2/25/2021						
Gokce	12:48	12:22	03R	D	UNKN	N9058S		
	2/25/2021	2/25/2021						
Ledford	19:39	19:29	03L	А	C172	N7784G		
	2/25/2021	2/25/2021						
Bailie	22:34	22:20	UNK	0	UNKN	N54448		
	2/25/2021	2/25/2021						
Bailie	22:54	23:17	34	А	UNKN	N7109C		
200	2/26/2021	2/26/2021						
Bailie	0:38	0:20	21L	D	C208	PRY02	NMS04	68.3
Jame	2/26/2021	2/26/2021			0200	111.02		00.0
Anon-1	1:06	1:10	21L	А	C750	N970JS	NMS03	71.3
	2/27/2021	2/27/2021	211		0,30	1137033	1111303	/ 1.5
Ledford	18:51	18:59	21R	D	UNKN	N1080H		
Leuioru	2/27/2021	2/27/2021	211/		UNKN	N1000H		
Apon 1	2/2//2021 23:51			0		NOIDK		
Anon-1		23:41	UNK	0	UNKN	N91DK		
Vatas	2/28/2021	2/28/2021				NAAFCU		
Yates	15:31	15:31	UNK	A	UNKN	N445CH		

	2/28/2021	2/28/2021					
Anon-1	20:11	20:15	21L	А	UNKN	N65LJ	

Disturbance Location Pin Map – February 2021






1-5 Complaints6-10 Complaints11+ Complaints

Complainants with Complaints Total

(0 Complainant(s) outside of DeKalb County; and 0 unknown)



Noise Terminology

- Decibels (dB) are the unit of measurement on the loudness scale. Decibels that a human can hear are called "A-weighted" or "dBA" on the sound frequency scale.
- The decibel scale is logarithmic, not linear. The smallest detectable change 1 dB; 3 dB for a human is readily detectable; 10 dB seems twice as loud.
- *Lmax The maximum A-weighted sound level for a given event the highest level registered on the scale or meter; is not related to the duration for the event.*
- DNL A 24-hour time-averaged sound exposure level. It is the noise metric of choice in aircraft sound level measurement. It is also used to define noise contours of equal exposure. All Federal agencies have adopted DNL (LDNA) as the metric for airport noise analysis. (Day Night Level) (Day Night Level A-weighted)
- Leq The steady A-weighted sound level over any specified period. It is used to identify the average sound level over a given period of time.

Voluntary Curfew Operations & Operators Summary/Letter Status

Operations Summary:

The airport identified a total of **312 (99.7%)** of the **313** operations during the voluntary curfew period (11PM-6AM) during the month of **February 2021**. Of the **312** identified operations, **177 (56.7%)** were classified as **medical transport (e.g., Med-Evac) or other critical flights**. These aircraft are identified in **red bold font** below.

- Out of the *identified* operations, **76 one-time** operations were conducted during this period.
- Out of the *identified* operations, **236 multi-time** operations were conducted during this period, (i.e., sum of all aircraft operations in which an aircraft flew more than once during the voluntary curfew).

Operators Identified / Multi-Use:

121 operators were identified using the airport during the voluntary curfew period (does not include unknown aircraft).

45 operators were identified using the airport during the voluntary curfew period for 2 or more times during the month.

20 multi-use operators were identified as Med-Evac and/or emergency flights.

Complaints received from operations conducted during the voluntary curfew period:

101 complaints were received during February 2021.

6 Aircraft with 3 Operations (N63AE, KFS87, CTE816,

44 (43.6%) complaints were received for operations conducted during the voluntary curfew period (**including** those complaints that were found to be non-correlated or indirect).

This Month – February 2021 N#'s (Multi-Use):

<u>38 Aircraft with 2 Operations</u> (FWK772, PRY05, N6919J, KFS48, N408FZ, KFS71, N545HF, N112BR, N773RC, N149WW, RAX716, N151LN, N428ZZ, N175JA, N525JW, N211F, GTX505, N239AE, GTX509, N336AE, N805LC, EJM17, N970JS)

N140SB, N577XW, N335AE)	<u>1 Aircraft with 7 Operations (N914AS)</u>
7 Aircraft with 4 Operations (N887AE, N445CH, N423AE,	<u>1 Aircraft with 8 Operations</u> (N208LS)
LBQ825, EMD28, N732AB, PRY02)	<u>1 Aircraft with 10 Operations</u> (N103AV)
1 Aircraft with 5 Operations (N154JK)	<u>1 Aircraft with 24 Operations</u> (SKQ31)
2 Aircraft with 6 Operations (SKQ43, N377P)	<u>1 Aircraft with 31 Operations</u> (CTL31)
	<u>1 Aircraft with 47 Operations (N414CY)</u>

Last Month – January 2021 N#'s (Multi-Use):

<u>38 Aircraft with 2 Operations</u> (LBQ825, N649AE, N560LC, N911UG, N731CM, KFS98, CTL69, N377P, N154JK, N428ZZ, N165AE, N525LX, N179SF, N62TL, N229AE, N684AE, N311RF, N777MV, N330NX, N891AA, N914AS, DCM4289, N335AE, SIS616)

5 Aircraft with 3 Operations (N887AE, N103AV, N423AE, KFS50, N151LN)

1 Aircraft with 4 Operations (N332AM)

1 Aircraft with 6 Operations (N445CH)

2 Aircraft with 8 Operations (N208LS, SKQ43)

<u>1 Aircraft with 25 Operations (SKQ31)</u>

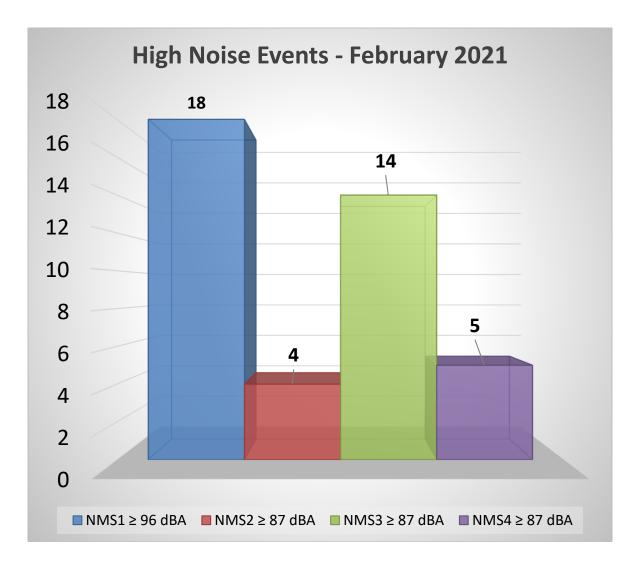
1 Aircraft with 33 Operations (CTL67)

1 Aircraft with 47 Operations (N414CY)

A total of **135** advisory letters were sent to aircraft operators flying during the voluntary curfew period in the month of **February** who were not identified as Med-Evac and/or other emergency flights.

High Noise Event Threshold

The high noise event threshold was developed to work with pilots in methods and techniques that could reduce aircraft noise levels in and around PDK and its residential areas. Noise Monitoring Station (NMS) 1 is located in a commercial district and is set at 93 dBA Lmax or greater. All other monitors, NMS2, 3, & 4 are located in residential areas and are set at 90 dBA Lmax or greater. A Total of 38 advisory letters were sent out this month for aircraft identified as Exceeding PDK's high noise event threshold.



February 2021

1 Aircraft with 3 High Noise Event (N791CP)

<u>1 Aircraft with 2 High Noise Event (N14VJ)</u>

1 Aircraft with 2 High Noise Event (N609MH)

January 2021

1 Aircraft with 3 High Noise Event (N891AA)

Comments/Concerns?

Please visit <u>www.pdkairport.org</u> for airport information. You February also contact the airport about noise concerns at <u>pdknoise@dekalbcountyga.gov</u> or call the noise hotline at (770) 936-5442.