# Monthly Noise & Operation Report

January 2021

U

Prepared by: Korey Barnes Environmental & Noise Analyst



### Introduction:

DeKalb-Peachtree Airport (PDK) is located in a highly noise-sensitive area as it is surrounded by residential communities. Aircraft noise is noise pollution generated by an aircraft, and January occur during all phases of flight. For instance, while aircraft are on the ground, taxiing, operating auxiliary power units (APUs), and conducting run-ups January contribute noise pollution to the surrounding areas. While aircraft are in the air, noise pollution can occur underneath and to the sides of departure and arrival paths.

The primary goal of the **PDK Good Neighbor Program** is to serve as a community-based program with aims to reduce aircraft noise levels in the vicinity of the airport. Since its inception, the program has sought to increase awareness of airport operations and develop airport/community partnerships with the surrounding cities of Chamblee, Doraville, Dunwoody, Brookhaven, North Atlanta (including the Buckhead community), and others. The program is a multifaceted one that uses many approaches to convey information in a succinct manner.

The program strives to reduce overall aircraft noise disturbances by soliciting airport-user involvement. Community and airport participation, learning, and cooperation are the keys to the program's success.

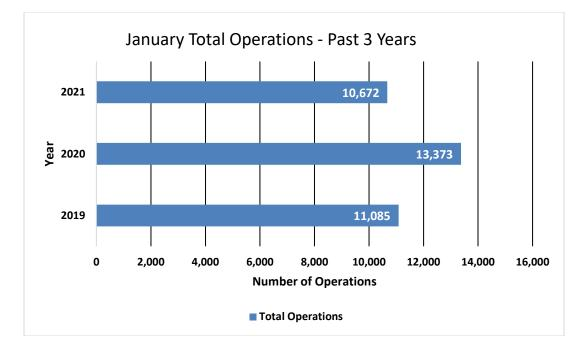
This report provides a monthly summary of airport operations, noise disturbances, and impacts to the surrounding neighborhoods to airport users and the surrounding communities.

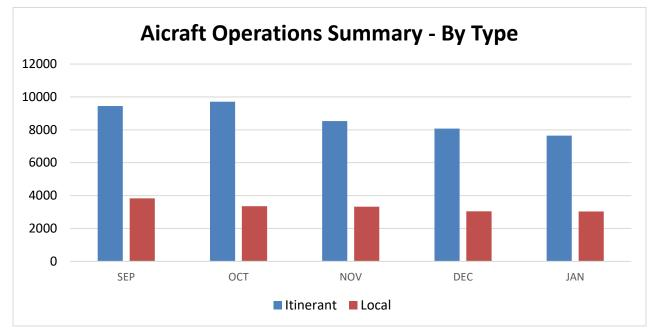
January 2021	Aircraft	<b>Operations:</b>
--------------	----------	--------------------

	This Month	This Month, Last Year (January 2020)	% Change from January 2020	5-Year Average for Month		
Total Operations	10,672	13,373	-20.20%	11,654		
Itinerant	7,643	9,231	-17.20%	8,499		
Local	3,029	4,142	-26.87%	3,155		
Voluntary Curfew Ops	262	309	-15.21%	306		
Prior Authorization	90	<ul><li>(2) Noise disturbance calls associated with these flights.</li><li>(1) Voluntary curfew ops were associated with these flights.</li></ul>				

Prior Authorization	Aircraft certified by the FAA with a max gross take-off weight greater than
(Section 6-93 Code)	75,000 pounds
Operation	One take-off or landing. Touch-and-go counts as two operations
ltinerant	Non-touch-and-go (regular operations)
Local	Operations within 20 miles of Airport
Voluntary Curfew Ops	Operations that occur between the hours of 11:00 p.m. and 6:00 a.m.

## **January 2021 Aircraft Operations Summary**



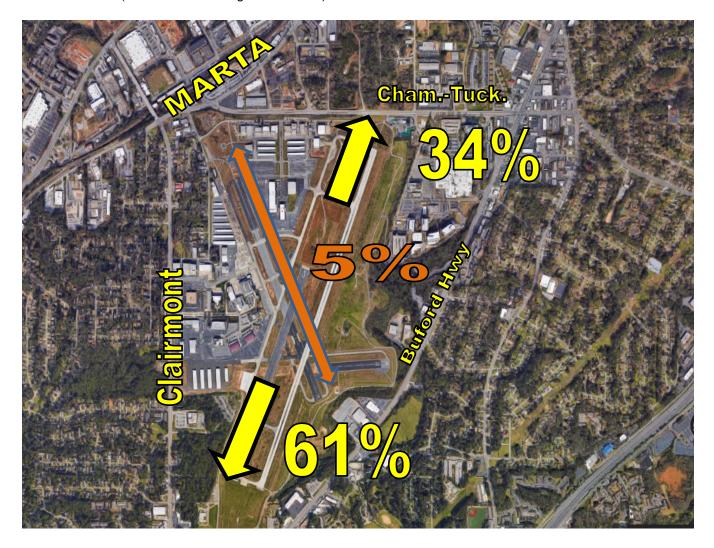


2020 Total Operations	2020 Total Operations as of January 2020	Total 2021 Ops as of January 2021
138,420	13,373	10,672 <mark>(-20.20%)</mark>

	2021 Operations by Month						
	ltinerant	Local	Total Tower- Recorded Operations	Voluntary Curfew			
JAN	7,643	3,029	10,672	262			
FEB							
MAR							
APR							
MAY							
JUN							
JUL							
AUG							
SEP							
ОСТ							
NOV							
DEC							

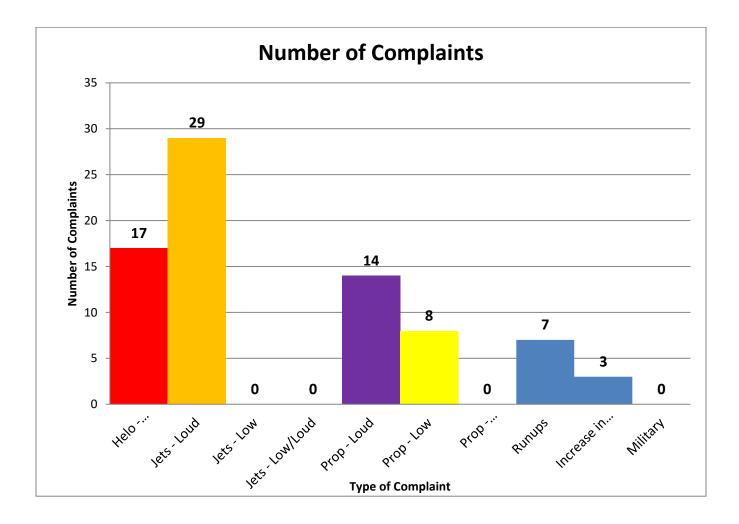
## **Runway Mode of Operations – January 2021**

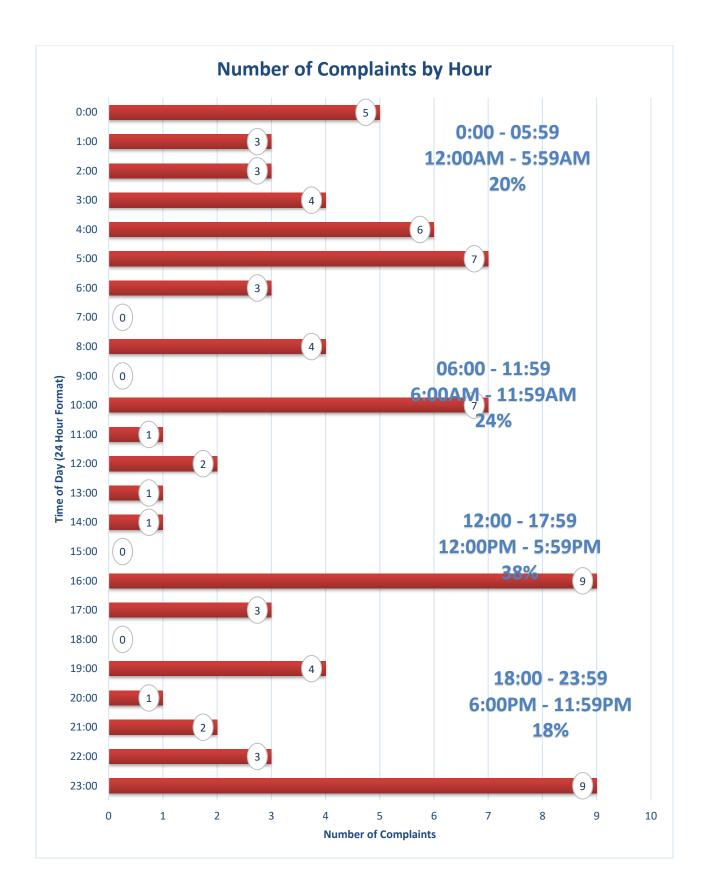
Directional use of runways has a major effect on flight patterns and the areas affected by flight operations. Weather and wind direction generally determines runway selection. When the tower is open, the FAA Air Traffic Control Tower determines the directional use of the runways. When possible, the tower will try to keep operations on a northbound flow (takeoffs and landings *to* the north) for noise abatement.

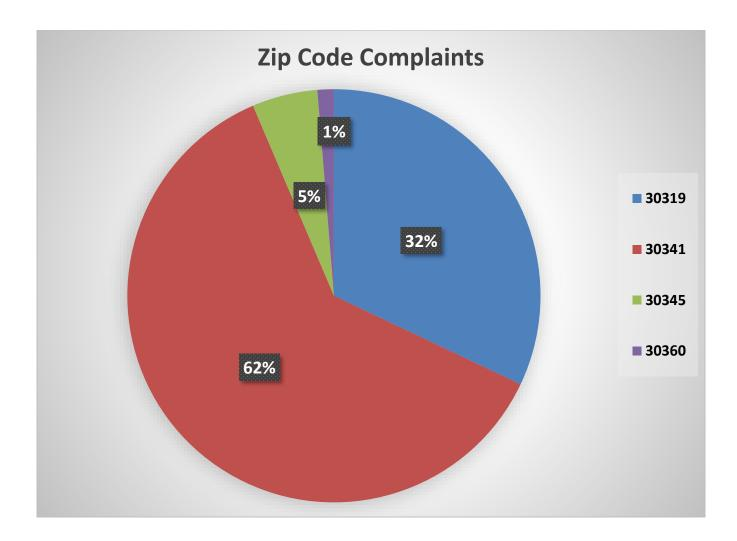


### **Noise Disturbance Summary**

complaints nuary 2021	Monthly Complaint Average 2021	January 2021 Complaints per Household (minus top two/Households)	January 2021 Complaints per Household All Inclusive
78	78	2.1	7.1





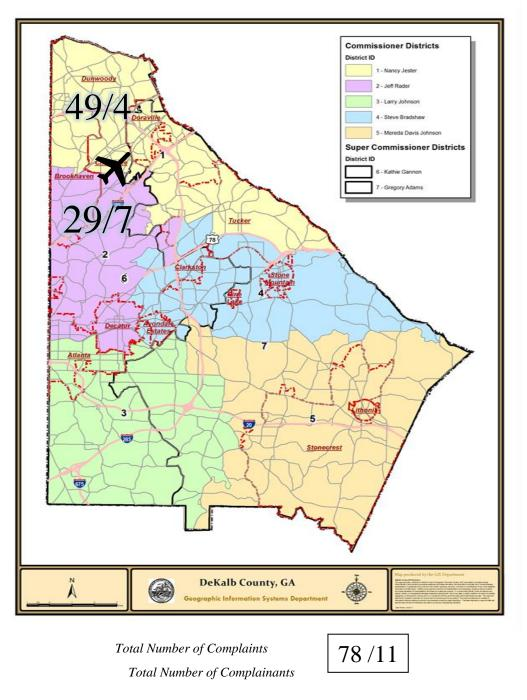


Zip Code Guide					
Zip Code	Community	% of Complaints			
30319	Brookhaven	32%			
30341	Chamblee - North	62%			
30345	Chamblee – South	5%			
30360	Dunwoody	1%			

# **Complaints by Caller**

Name	Address	City	Zip Code	Complaints
Schneeberg	2707 Ashford Rd, NE	Atlanta	30319	17
Sims	1591 Harts Mill Rd NE	Atlanta	30319	1
Anon - 1	2449 Dresden Dr	Atlanta	30341	42
Bailie	1799 Tobey Rd.	Chamblee	30341	3
Ledford	3811 Harts Mill Ln	Atlanta	30319	4
Hunnicut	2132 Meadowcliff Dr NE	Atlanta	30345	1
Friedman	1353 Brookhaven Village Cir NE	Atlanta	30319	2
Yates	1889 9th Street	Chamblee	30341	3
Lowndes	2416 Dunwoody Hollow Dr	Atlanta	30360	1
Fox	2423 Woodacres Rd NE	Atlanta	30345	3
Douglas	2427 Coosawattee Dr NE	Atlanta	30319	1

# **Complaints per Commission District**



There were **0** complainant(s) outside of DeKalb County with **0** complaint(s) total. There were **0** complainant(s) with an unknown address with **0** complaint(s) total

# Correlation Chart of Noise Complaints to Operations

### Chart Legend:

= Complaint + high noise event = Complaint + PDK curfew operation

= Complaint + high noise + PDK curfew operation

The airport correlated 72 (92.3%) out of 78 complaints:

- 65 or 83.3% of the noise complaints were found to be Direct correlations
- 7 or 8.9% were Indirect correlations to operations
- 6 or 7.8% were Not Correlated.
- **Direct** = Linked to a **specific flight operation to/from PDK** over a house/monitor (NOMS or manual correlation).
- Indirect = Not linked to a specific flight operation (take-off thrust, reverse thrust; maintenance run-ups)
  OR flight operation not originating or terminating at PDK.
- Not correlated = There was no noise event and/or aircraft track based on either NOMS correlation or manual research.

### Definitions:

NOMS: Noise and Operations Monitoring System	<b>Op Type</b> : Operation; <b>A</b> pproach, <b>D</b> eparture, or <b>O</b> verflight
Name: Name of Complainant	
Offense Start: Date/Time of offense to complainant	Flight ID: Tail number of aircraft or military call sign
Flight Time: Actual Date/Time of correlated offense	NMS: Noise Monitoring Station
Rwy: Runway	LMAX: Maximum A-weighted sound level for a given event

Please contact: *Korey Barnes, Airport Noise and Environmental Analyst*, for more information regarding the PDK Good Neighbor Program at (770) 936-5440 or <u>kbarnes@dekalbcountyga.gov</u>.

PDK maintains a **hotline** that permits residents to report noise concerns by dialing: **(770) 936-5442** or e-mailing: <u>pdknoise@dekalbcountyga.gov</u>

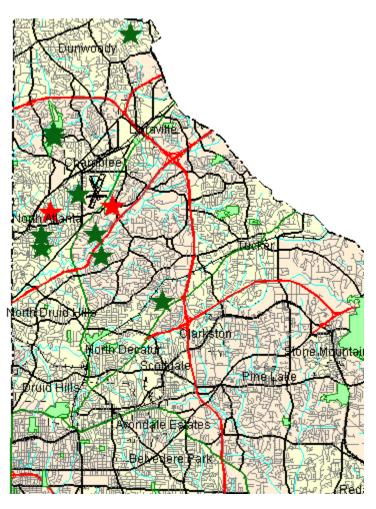
					Aircraft			
Name	Offense Time	Flight Time	RWY	Ops	Туре	Aircraft ID	NMS	Lmax
	1/2/2021	1/2/2021						
F	0:02	0:29	21L	А	AC50	CTL67		
	1/2/2021	1/2/2021						
Schneeberg	16:35	16:16	21R	D	UNKN	N258SB		
	1/2/2021	1/2/2021						
Schneeberg	17:01	16:56	21L	D	UNKN	N628JW		
	1/2/2021	1/2/2021						
F	23:33	23:51	21L	А	C750	FTH102		
	1/3/2021							
F	1:07							
	1/3/2021	1/3/2021						
F	21:00	21:05	21L	А	E135	N311RF	NMS03	83.2
	1/3/2021	1/3/2021						
Bailie	23:30	23:40	UNK	0	UNKN	N887AE	NMS04	67
	1/3/2021	1/3/2021						
F	23:54	23:48	UNK	0	UNKN	LBQ2021	NMS03	70.5
	1/4/2021							
Bailie	0:27							
	1/4/2021	1/4/2021						
Schneeberg	10:10	10:15	UNK	А	UNKN	N544SA		
	1/4/2021	1/4/2021						
Schneeberg	10:17	10:41	03R	А	PC12	CNS422		
	1/4/2021	1/4/2021						
Schneeberg	10:22	10:41	03R	А	PC12	CNS422		
	1/4/2021	1/4/2021						
Schneeberg	10:25	10:41	03R	А	PC12	CNS422		
	1/4/2021	1/4/2021						
Schneeberg	16:04	15:59	03L	А	UNKN	N392CV		
	1/5/2021	1/5/2021						
Hunnicut	5:14	5:03	21L	D	GLF4	N927JA	NMS04	79.8
	1/5/2021	1/5/2021						
F	6:06	6:03	16	D	UNKN	N2AQ		
	1/5/2021	1/5/2021						
Schneeberg	8:53	8:28	UNK	0	UNKN	N796AB		
	1/5/2021	1/5/2021						
Schneeberg	8:58	8:28	UNK	0	UNKN	N796AB		
	1/6/2021							
F	4:25							
	1/6/2021							
F	23:22							
	1/7/2021	1/7/2021						
F	2:34	2:06	UNK	0	UNKN	N147LM		

	1/7/2021	1/7/2021						
Friedman	20:11	20:16	03R	А	C56X	JTL935	NMS02	67.3
Theuman	1/9/2021	1/9/2021	0.51		CJUX	5112555	1111302	07.5
Sims	1:30	1:20	03R	D	AC50	CTL67	NMS01	88.2
51115	1/10/2021	1/10/2021	USK		ACSU		INIVISUL	00.2
-		• •	211	•	65.60			
F	4:47	4:50	21L	A	C560	N560LC		
-	1/10/2021	1/10/2021	025		65.69	NECOLO	NIN 4600	70.4
F	5:38	5:31	03R	D	C560	N560LC	NMS03	79.1
	1/10/2021	1/10/2021						
Schneeberg	8:55	8:55	03R	A	BE33	N186RL		
	1/10/2021	1/10/2021						
Schneeberg	12:46	12:58	21R	Т	UNKN	N7441T		
	1/10/2021	1/10/2021						
Schneeberg	13:20	13:07	21R	D	UNKN	N658A		
	1/10/2021	1/10/2021						
Schneeberg	16:16	16:22	21R	Т	UNKN	N258SB		
	1/10/2021	1/10/2021						
Schneeberg	16:18	16:22	21R	Т	UNKN	N258SB		
	1/10/2021	1/10/2021						
Schneeberg	16:24	15:57	21R	D	C172	N9968F		
	1/10/2021	1/10/2021						
Schneeberg	16:39	16:14	UNK	0	UNKN	N1958C		
, j	1/12/2021	1/12/2021						
F	0:03	0:23	21L	А	C560	N154JK		
	1/12/2021	1/12/2021						
F	23:49	23:46	21R	D	RV7	FFL400	NMS03	69.1
•	1/13/2021	1/13/2021						
Friedman	10:00	9:51	21R	D	SR22	N976BA	NMS02	80.8
	1/14/2021	1/14/2021						0010
Lowndes	16:28	16:28	21L	А	SR22	N702DS		
Lownacs	1/16/2021	1/16/2021	210		51122	1170203		
F	2:49	2:52	21L	А	PC12	SKQ43		
1	1/16/2021	1/16/2021	211		1012	5.045		
F	2:49	2:52	21L	А	PC12	SKQ43		
Г			ZIL	A	PCIZ	3KQ45		
-	1/16/2021	1/16/2021	211		C208	NATACY		76 5
F	3:27	3:21	21L	D	C208	N414CY	NMS03	76.5
-	1/16/2021	1/16/2021	241		DC12	6160.42	NIN 4602	747
F	3:40	3:33	21L	D	PC12	SKQ43	NMS03	74.7
_	1/16/2021	1/16/2021						
F	5:42	5:40	21L	D	SR22	N426DJ	NMS03	81
	1/16/2021	1/16/2021						
F	5:48	5:40	21L	D	SR22	N426DJ	NMS03	81
	1/17/2021	1/17/2021						
Schneeberg	11:14	11:06	21R	D	UNKN	N9522L		
	1/17/2021	1/17/2021						
F	23:13	23:17	21L	А	CL35	EJA765		

	1/17/2021	1/17/2021						
F	23:40	23:45	21L	А	C25B	DCM4289		
F			ZIL	А	CZ3D	DCIVI4269		
F	1/18/2021	1/18/2021		0	ACTD	NOAGUC		
F	5:58	5:53	UNK	0	ASTR	N946HC		
<b>F</b>	1/18/2021	1/18/2021	10			1124.0		
Fox	6:19	6:16	16	D	UNKN	N2AQ		
_	1/19/2021	1/19/2021		_				
F	0:46	0:47	UNK	D	UNKN	CTL67		
_	1/19/2021	1/19/2021						
F	17:23	17:24	21L	А	C25B	N800CU		
	1/19/2021	1/19/2021						
F	17:32	17:17	21L	D	SR22	N414TX	NMS03	74.5
	1/19/2021	1/19/2021						
F	21:18	21:23	21L	А	FA50	N50HN	NMS03	69.7
	1/19/2021	1/19/2021						
F	22:52	22:52	21L	А	GLEX	N683GA		
	1/19/2021	1/19/2021						
F	23:14	23:14	21L	А	B350	N935JC		
	1/20/2021	1/20/2021						
Fox	3:31	3:23	21L	D	PC12	SKQ31	NMS03	69.1
	1/20/2021	1/20/2021						
Fox	6:17	6:04	21L	D	FA50	N291FJ	NMS03	74.8
	1/20/2021	1/20/2021						
Yates	10:38	10:42	03L	А	UNKN	N885GT		
	1/20/2021	1/20/2021						
Bailie	19:05	19:11	21L	D	C25B	JTL83		
20110	1/20/2021	1/20/2021		-				
F	22:00	21:52	21L	D	C560	N900PS		
•	1/21/2021	1/21/2021		_				
F	1:13	1:05	21L	D	AC50	CTL67	NMS03	76
•	1/21/2021	1/21/2021	~ ~ ~		7,650	01207	1111303	, 0
F	10:14	10:18	21L	D	LJ60	N614SG	NMS03	71.2
•	1/22/2021	1/22/2021	211	D	100	1101450	1111303	/ 1.2
Yates	1/22/2021	1/22/2021	UNK	А	UNKN	N98PC		
Tates	1/23/2021	1/23/2021	UNK	~	ONKN	NJOF C		
Ledford	1/25/2021		03L	^		N904WR		
Leaford		14:45	03L	A	UNKN	N904WR		
-	1/25/2021	1/25/2021	241	•	6022	N/42077		
F	5:12	5:06	21L	A	SR22	N428ZZ		
_	1/25/2021	1/25/2021				142245	NIN 4000	60 G
F	23:32	23:37	UNK	A	UNKN	N423AE	NMS03	80.6
_	1/26/2021							
F	5:11							
	1/26/2021	1/26/2021						
Douglas	19:00	18:48	21R	D	UNKN	UNKNOWN		
	1/26/2021	1/26/2021						
F	22:21	22:24	21L	A	FA50	N299PR	NMS03	71.3

	1/20/2021	1/20/2021						
	1/28/2021	1/28/2021						
F	3:57	3:49	34	A	C208	N414CY		
	1/28/2021	1/28/2021						
F	4:07	4:07	03R	D	GLF5	SIS78	NMS03	69.2
	1/28/2021	1/28/2021						
F	4:13	4:07	03R	D	GLF5	SIS78	NMS03	69.2
	1/28/2021	1/28/2021						
F	4:21	4:02	03R	D	C208	N414CY		
	1/28/2021							
F	4:45							
	1/28/2021	1/28/2021						
F	16:55	16:57	UNK	А	UNKN	N98PC		
	1/28/2021	1/28/2021						
F	19:33	19:22	03R	D	E55P	LXJ354		
	1/28/2021	1/28/2021						
Ledford	19:41	19:45	03R	А	UNKN	N98PC		
	1/29/2021	1/29/2021						
Ledford	8:36	8:15	34	D	UNKN	N543BZ		
	1/29/2021	1/29/2021						
Ledford	12:54	12:36	34	D	UNKN	N7109C		
	1/31/2021	1/31/2021						
Yates	0:27	0:48	03L	D	UNKN	N445CH		

# Disturbance Location Pin Map – January 2021






1-5 Complaints6-10 Complaints11+ Complaints

### **Complainants with Complaints Total**

(0 Complainant(s) outside of DeKalb County; and 0 unknown)



### **Noise Terminology**

- Decibels (dB) are the unit of measurement on the loudness scale. Decibels that a human can hear are called "A-weighted" or "dBA" on the sound frequency scale.
- The decibel scale is logarithmic, not linear. The smallest detectable change 1 dB; 3 dB for a human is readily detectable; 10 dB seems twice as loud.
- Lmax The maximum A-weighted sound level for a given event the highest level registered on the scale or meter; is not related to the duration for the event.
- DNL A 24-hour time-averaged sound exposure level. It is the noise metric of choice in aircraft sound level measurement. It is also used to define noise contours of equal exposure. All Federal agencies have adopted DNL (LDNA) as the metric for airport noise analysis. (Day Night Level) (Day Night Level A-weighted)
- Leq The steady A-weighted sound level over any specified period. It is used to identify the average sound level over a given period of time.

# Voluntary Curfew Operations & Operators Summary/Letter Status

### **Operations Summary:**

The airport identified a total of **262 (100%)** of the **262** operations during the voluntary curfew period (11PM-6AM) during the month of **January 2021**. Of the **262** identified operations, **180 (68.7%)** were classified as **medical transport (e.g., Med-Evac) or other critical flights**. These aircraft are identified in **red bold font** below.

- Out of the *identified* operations, **68 one-time** operations were conducted during this period.
- Out of the *identified* operations, **194 multi-time** operations were conducted during this period, (i.e., sum of all aircraft operations in which an aircraft flew more than once during the voluntary curfew).

### **Operators Identified / Multi-Use:**

**104** operators were identified using the airport during the voluntary curfew period (does not include unknown aircraft).

**36** operators were identified using the airport during the voluntary curfew period for 2 or more times during the month.

24 multi-use operators were identified as Med-Evac and/or emergency flights.

#### Complaints received from operations conducted during the voluntary curfew period:

78 complaints were received during January 2021.

**37 (47.4%)** complaints were received for operations conducted during the voluntary curfew period (**including** those complaints that were found to be non-correlated or indirect).

#### This Month – January 2021 N#'s (Multi-Use):

<u>38 Aircraft with 2 Operations</u> (LBQ825, N649AE, N560LC, N911UG, N731CM, KFS98, CTL69, N377P, N154JK, N428ZZ, N165AE, N525LX, N179SF, N62TL, N229AE, N684AE, N311RF, N777MV, N330NX, N891AA, N914AS, DCM4289, N335AE, SIS616)

5 Aircraft with 3 Operations (N887AE, N103AV, N423AE,	<u>1 Aircraft with 25 Operations (SKQ31)</u>
KFS50, N151LN)	<u>1 Aircraft with 33 Operations</u> (CTL67)
1 Aircraft with 4 Operations (N332AM)	1 Aircraft with 47 Operations (N414CY)
1 Aircraft with 6 Operations (N445CH)	

2 Aircraft with 8 Operations (N208LS, SKQ43)

#### Last Month – December 2020 N#'s (Multi-Use):

<u>38 Aircraft with 2 Operations</u> (N508GF, N911UG, N563AM, N154JK, N420AE, KFS88, CTE697, N17FA, N802WJ, N2088K, CTE585, N210CM, N428ZZ, N2UP, N508KD, JTL480, CWG742, N125SB, N684AE, N330NX, N900PS, N3375R, N147LM, N357JG, PXG690)

5 Aircraft with 3 Operations (CTL372, N525JW, PEG16, N103AV, N165AE)

6 Aircraft with 4 Operations (N805LC, N558MT, FTD561, N887AE, N310GV, SKQ44)

3 Aircraft with 5 Operations (N 133PE, N525LX, N332AM)

<u>**1** Aircraft with **8** Operations</u> (N377P)

1 Aircraft with 10 Operations (N208LS)

<u>1 Aircraft with 14 Operations</u> (CTL68)

1 Aircraft with 20 Operations (SKQ31)

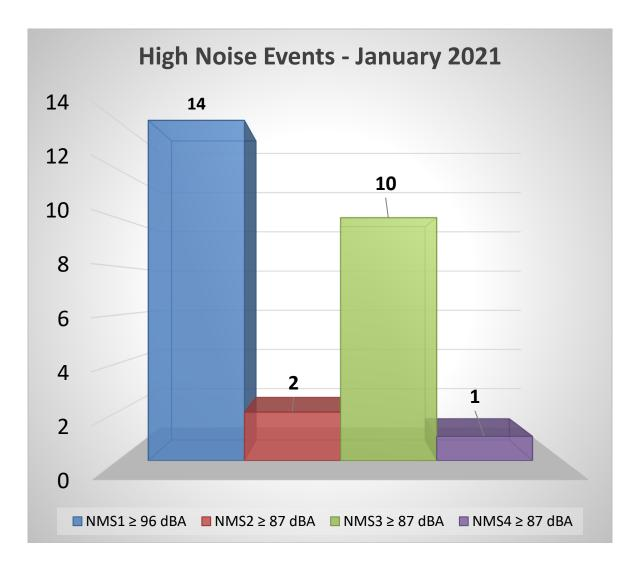
1 Aircraft with 42 Operations (CTL67)

1 Aircraft with 48 Operations (N414CY)

A total of **82** advisory letters were sent to aircraft operators flying during the voluntary curfew period in the month of **January** who were not identified as Med-Evac and/or other emergency flights.

### **High Noise Event Threshold**

The high noise event threshold was developed to work with pilots in methods and techniques that could reduce aircraft noise levels in and around PDK and its residential areas. Noise Monitoring Station (NMS) 1 is located in a commercial district and is set at 93 dBA Lmax or greater. All other monitors, NMS2, 3, & 4 are located in residential areas and are set at 90 dBA Lmax or greater. A Total of 21 advisory letters were sent out this month for aircraft identified as Exceeding PDK's high noise event threshold.



#### January 2021

1 Aircraft with 3 High Noise Event (N891AA)

December 2020

2 Aircraft with 2 High Noise Event (N600MV, DCM5347)

1 Aircraft with 3 High Noise Events (N500GF)

<u>**1** Aircraft with 6 High Noise Events</u> (N329GS)

### **Comments/Concerns?**

Please visit <u>www.pdkairport.org</u> for airport information. You January also contact the airport about noise concerns at <u>pdknoise@dekalbcountyga.gov</u> or call the noise hotline at (770) 936-5442.