

Introduction:

DeKalb-Peachtree Airport (PDK) is located in a highly noise-sensitive area as it is surrounded by residential communities. Aircraft noise is noise pollution generated by an aircraft, and May occur during all phases of flight. For instance, while aircraft are on the ground, taxiing, operating auxiliary power units (APUs), and conducting run-ups May contribute noise pollution to the surrounding areas. While aircraft are in the air, noise pollution can occur underneath and to the sides of departure and arrival paths.

The primary goal of the **PDK Good Neighbor Program** is to serve as a community-based program with aims to reduce aircraft noise levels in the vicinity of the airport. Since its inception, the program has sought to increase awareness of airport operations and develop airport/community partnerships with the surrounding cities of Chamblee, Doraville, Dunwoody, Brookhaven, North Atlanta (including the Buckhead community), and others. The program is a multifaceted one that uses many approaches to convey information in a succinct manner.

The program strives to reduce overall aircraft noise disturbances by soliciting airport-user involvement. Community and airport participation, learning, and cooperation are the keys to the program's success.

This report provides a monthly summary of airport operations, noise disturbances, and impacts to the surrounding neighborhoods to airport users and the surrounding communities.

May 2021 Aircraft Operations:

	This	This Month, Last Year	% Change from May	5-Year Average for					
	Month	(May 2020)	2020	Month					
Total Operations	12,120	11,353	6.76%	13,287					
Itinerant	10,710	7,819	36.97%	9,874					
Local	1,410	3,534	-60.10%	3,412					
Voluntary Curfew Ops	460	259	77.61%	369					
Prior Authorization	130	(6) Noise disturbance calls associated with these flights.(5) Voluntary curfew ops were associated with these flights.							

Prior Authorization Aircraft certified by the FAA with a max gross take-off weight greater than

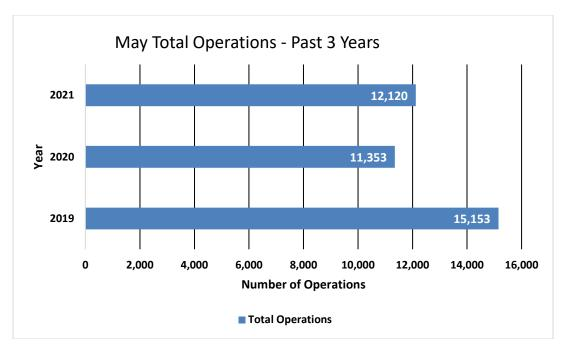
(Section 6-93 Code) 75,000 pounds

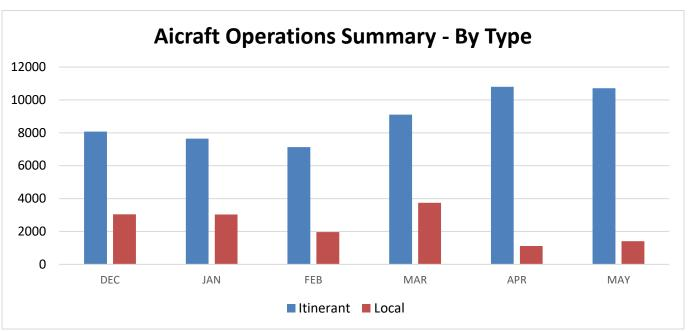
Operation One take-off or landing. Touch-and-go counts as two operations

Itinerant Non-touch-and-go (regular operations)
Local Operations within 20 miles of Airport

Voluntary Curfew Ops Operations that occur between the hours of 11:00 p.m. and 6:00 a.m.

May 2021 Aircraft Operations Summary



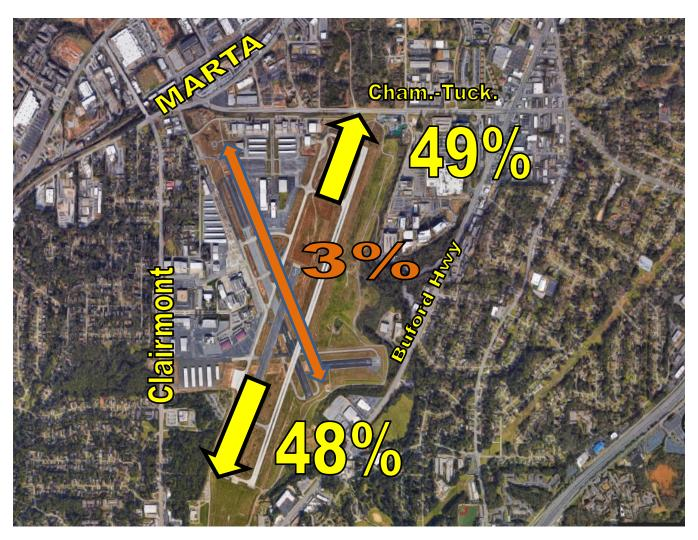


2020 Total Operations	2020 Total Operations as of May 2020	Total 2021 Ops as of May 2021
138,420	52,604	56,655 (7.70%)

	2021	Operati	ons by N	/lonth
	Itinerant	Local	Total Tower- Recorded Operations	Voluntary Curfew
JAN	7,643	3,029	10,672	262
FEB	7,134	1,958	9,092	313
MAR	9,109	3,744	12,853	360
APR	10,803	1,115	11,918	413
MAY	10,710	1,410	12,120	460
JUN				
JUL				
AUG				
SEP				
ОСТ				
NOV				
DEC				

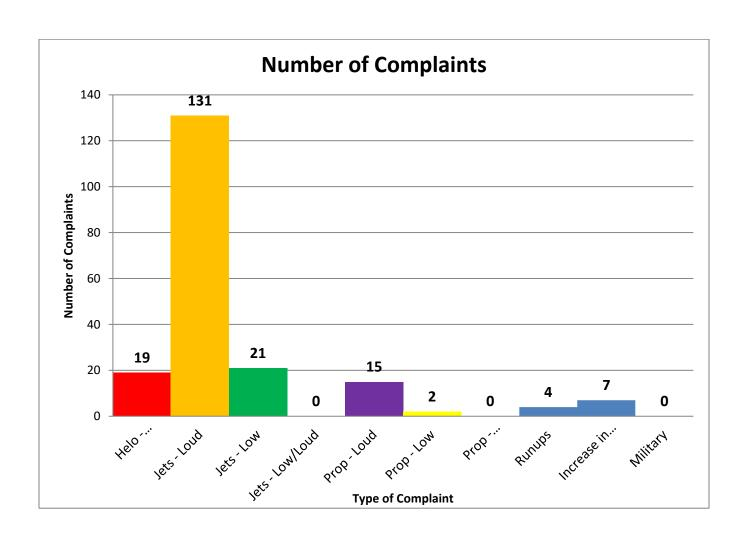
Runway Mode of Operations – May 2021

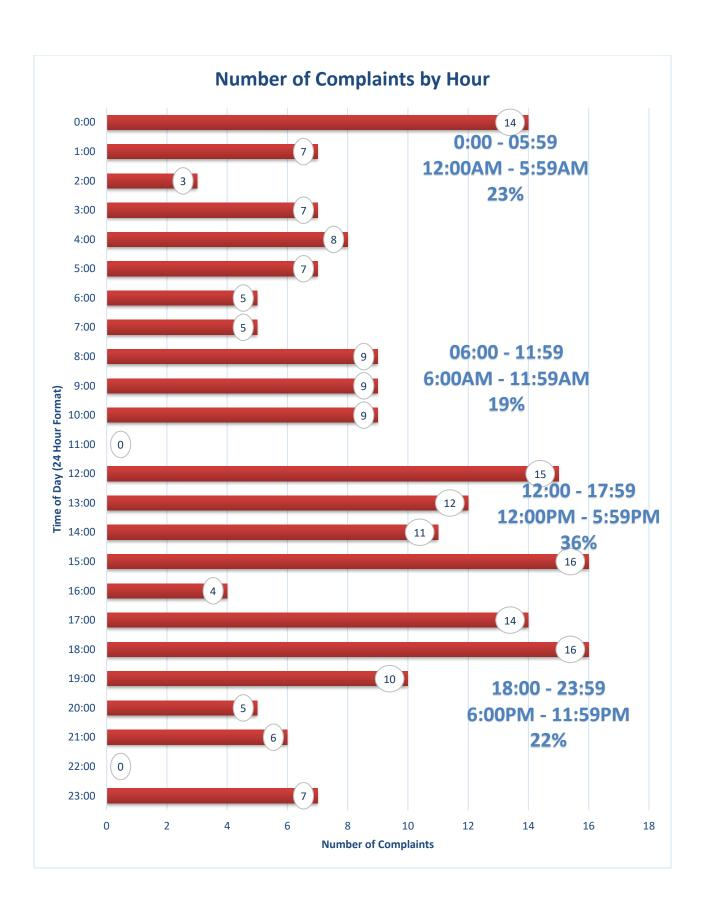
Directional use of runways has a major effect on flight patterns and the areas affected by flight operations. Weather and wind direction generally determines runway selection. When the tower is open, the FAA Air Traffic Control Tower determines the directional use of the runways. When possible, the tower will try to keep operations on a northbound flow (takeoffs and landings *to* the north) for noise abatement.

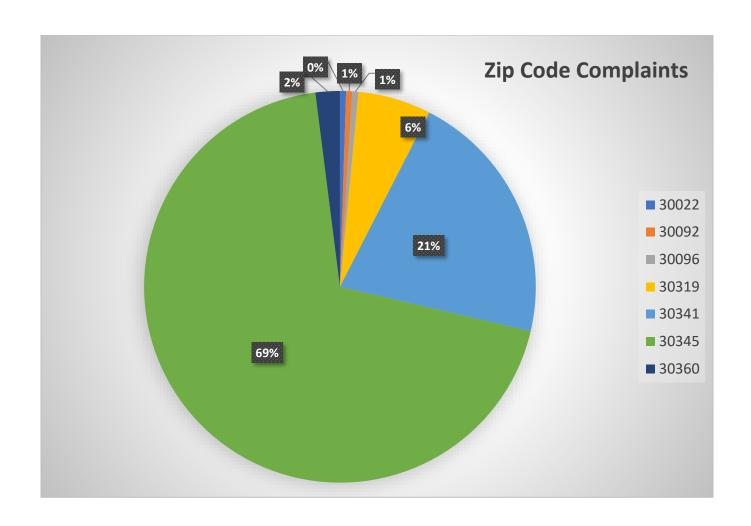


Noise Disturbance Summary

Total complaints for May 2021	Monthly Complaint Average 2021	May 2021 Complaints per Household (minus top two/Households)	May 2021 Complaints per Household
199	173	6.7	10.4





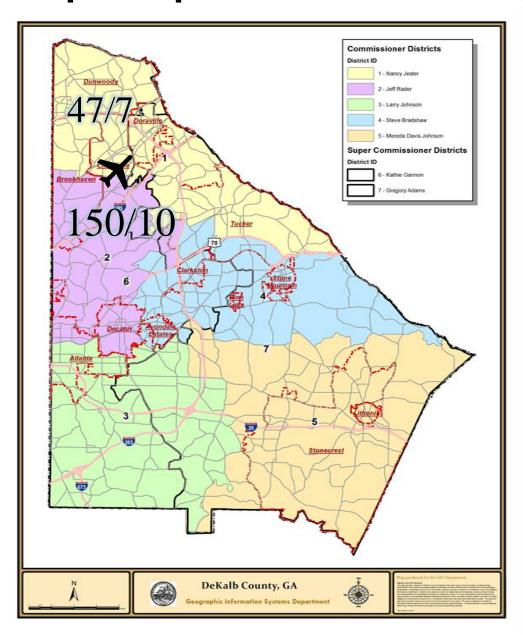


	Zip Code Guide									
Zip Code	Community	% of Complaints								
30319	Brookhaven	6%								
30341	Chamblee - North	21%								
30345	Chamblee – South	69%								
30360	Atlanta	2%								
30096	Duluth	1%								
30022	Doraville	<1%								
30092	Peachtree Corners	1%								

Complaints by Caller

Name	Address	Location	Zip Code	Complaints
Dutro	1641 Council Bluff Dr NE	Atlanta	30345	46
Anon-1	LaVenture Forest	Atlanta	30341	34
Figueroa	2718 Eaton Pl	Atlanta	30341	1
Fox	2423 Woodacres Rd NE	Atlanta	30345	18
Hill	2014 Dering Cir NE	Atlanta	30345	38
Ledford	3811 Harts Mill Ln	Atlanta	30319	6
Lennon	1802 Tobey Road	Atlanta	30341	1
Mosler	1918 Gregory Run NE	Atlanta	30345	28
Nagel	3905 Winters Hill Dr	Atlanta	30360	4
Needle	2586 Warwick Cir NE	Atlanta	30345	1
Rogers	2653 Warwick Cir NE	Atlanta	30345	7
Schneeberg	2707 Ashford Rd, NE	Atlanta	30319	4
Yates	1895 9th St	Atlanta	30341	5
Coggia	1753 Wayland Cir NE	Brookhaven	30319	1
Gokce	1955 Fairway Cir NE	Brookhaven	30319	1
Moots	4340 Hammerstone Ct	Peachtree Corners	30092	1
Poole	2605 N Berkeley Lake Rd NW	Duluth	30096	1
Penn	3039 Skyland Dr NE	Chamblee	30341	1
Barcelona Jr	3420 Merganser Ln	Alpharetta	30022	1

Complaints per Commission District



Total Number of Complaints

Total Number of Complainants

197/17

There were 2 complainant(s) outside of DeKalb County with 2 complaint(s) total.

There were 0 complainant(s) with an unknown address with 0 complaint(s) total

Correlation Chart of Noise Complaints to Operations

Chart Legend:

= Complaint + high noise event = Complaint + PDK curfew operation

= Complaint + high noise + PDK curfew operation

The airport correlated 199 (100%) out of 199 complaints:

- 195 or 98.0% of the noise complaints were found to be Direct correlations
- 4 or 2.0% were Indirect correlations to operations
- 0 or 0.0% were Not Correlated.
- Direct = Linked to a specific flight operation to/from PDK over a house/monitor (NOMS or manual correlation).
- Indirect = Not linked to a specific flight operation (take-off thrust, reverse thrust; maintenance run-ups)
 OR flight operation not originating or terminating at PDK.
- Not correlated = There was no noise event and/or aircraft track based on either NOMS correlation or manual research.

Definitions:

NOMS: Noise and Operations Monitoring System Op Type: Operation; Approach, Departure, or Overflight

Name: Name of Complainant

Offense Start: Date/Time of offense to complainant Flight ID: Tail number of aircraft or military call sign

Flight Time: Actual Date/Time of correlated offense NMS: Noise Monitoring Station

Rwy: Runway LMAX: Maximum A-weighted sound level for a given event

Please contact: Korey Barnes, Airport Noise and Environmental Analyst, for more information regarding the PDK Good Neighbor Program at (770) 936-5440 or kbarnes@dekalbcountyga.gov.

PDK maintains a **hotline** that permits residents to report noise concerns by dialing: **(770) 936-5442** or e-mailing: pdknoise@dekalbcountyga.gov

					Aircraft			
Name	Offense Time	Flight Time	RWY	Ops	Type	Aircraft ID	NMS	Lmax
Anon-1	5/1/2021 0:16	5/1/2021 0:22	03R	Α	UNKN	N9522L		
Anon-1	5/1/2021 3:09	5/1/2021 3:04	21L	D	C208	N414CY	NMS03	75.6
Anon-1	5/1/2021 5:32	5/1/2021 5:38	21L	Α	LJ60	N875CA		
Mosler	5/2/2021 0:27	5/2/2021 0:32	03L	Α	UNKN	N407LS		
Fox	5/2/2021 3:09	5/2/2021 3:04	21L	D	C208	N414CY		
Schneeberg	5/2/2021 8:47	5/2/2021 8:37	UNK	0	UNKN	N608HR		
	5/2/2021	5/2/2021						
Fox	12:25	12:10	21L	D	C525	N525BW		
	5/2/2021	5/2/2021						
Yates	18:37	18:38	21L	Α	PC12	CNS1022		
Barcelona	5/2/2021	5/2/2021	241		CE CO	NOTAE		
Jr	19:36 5/2/2021	19:31 5/2/2021	21L	Α	C560	N953F		
Yates	20:58	20:45	21L	Α	UNKN	EJA627		ļ
Anon-1	5/3/2021 2:37	5/3/2021 2:31	21L	D	C560	N777WY	NMS03	78.2
Anon-1	5/4/2021 1:39	5/4/2021 1:31	21L	D	LJ35	RAX131	NMS03	78.2
Alloli-1	5/4/2021	5/4/2021	ZIL	D .	L)33	NAXISI	INIVISUS	12.1
Figueroa	12:57	12:49	UNK	0	UNKN	UNKNOWN		
1.80.0.00	5/4/2021	5/4/2021						
Anon-1	12:58	13:02	21L	Α	UNKN	EJA327		
	5/4/2021	5/4/2021						
Gokce	17:15	17:16	21L	D	FA50	N990MM		
Anon-1	5/5/2021 5:26	5/5/2021 5:15	21L	D	C650	N841MS	NMS03	76.4
Mosler	5/5/2021 9:52	5/5/2021 9:41	21L	D	BE40	N401RL		
	5/5/2021	5/5/2021						
Nagel	14:38	14:42	21L	Α	BE20	CTE585		
Anon-1	5/6/2021 0:04	5/6/2021 0:16	03R	Α	AC50	CTL67		
	5/6/2021	5/6/2021						
Mosler	10:41	10:43	03R	Α	GLF4	DCM4212		
Naclos	5/6/2021	5/6/2021	020	_	CLEA	NAAAOC		
Mosler	12:50 5/6/2021	12:56 5/6/2021	03R	Α	GLF4	N444QC		
Fox	20:58	21:04	03R	Α	UNKN	N1080H		
Mosler	5/7/2021 0:02	5/7/2021 0:11	03R	Α	PC12	N539PE		
Anon-1	5/7/2021 0:02	5/7/2021 0:11	03R		PC12	N539PE	NMS03	70.3
Mosler	5/7/2021 0:18		03R	A	AC50		INIVIOUS	70.3
		5/7/2021 0:20				CTL67		
Mosler	5/7/2021 0:42	5/7/2021 0:38	UNK	D	UNKN	N355AE		
Mosler	5/7/2021 0:54	5/7/2021 0:38	UNK	D	UNKN	N355AE		
Mosler	5/7/2021 1:12	5/7/2021 1:11	26L	A	B752	UNKNOWN	NIN 4CCC	70.1
Anon-1	5/7/2021 4:10	5/7/2021 4:11	21L	A	LJ60	FTD503	NMS03	72.4
Anon-1	5/7/2021 4:24	5/7/2021 4:30	21L	A	C650	N841MS	NMS03	72.4
Anon-1	5/8/2021 0:18	5/8/2021 0:15	UNK	D	UNKN	N184SF		

Anon-1	5/8/2021 0:22	5/8/2021 0:24	03R	А	AC50	CTL67		
Rogers	5/8/2021 3:08	5/8/2021 3:06	21L	D	GL5T	N247WE	NMS03	81.3
Anon-1	5/8/2021 4:20	5/8/2021 4:38	21L	Α	AEST	CSJ52		02.0
Anon-1	5/8/2021 4:24	5/8/2021 4:38	21L	A	AEST	CSJ52		
Anon-1	5/8/2021 4:27	5/8/2021 4:17	21L	D	C560	N860CR	NMS03	82.5
Rogers	5/8/2021 4:28	5/8/2021 4:17	21L	D	C560	N860CR	NMS03	82.5
Moots	5/8/2021 4:45	5/8/2021 5:05	21L	A	C560	N577XW	11111505	02.0
Fox	5/8/2021 5:25	5/8/2021 5:16	21L	D	AEST	CSJ52		
Fox	5/8/2021 5:35	5/8/2021 5:27	21L	D	UNKN	N885GT		
Fox	5/8/2021 7:17	5/8/2021 7:02	21L	D	PC12	CNS7		
Anon-1	5/9/2021 3:02	5/9/2021 3:07	21L	A	WW24	N27TZ		
Alloll 1	5/9/2021	5/9/2021	ZIL	Α	VV VV Z -T	112/12		
Ledford	15:03	15:19	21L	Α	UNKN	N161GT		
	5/10/2021	5/10/2021						
Nagel	12:12	12:18	21L	Α	UNKN	N424SK		
	5/10/2021	5/10/2021						
Nagel	12:21	12:29	21L	Α	SR22	N717EG		
_	5/11/2021	5/11/2021						
Rogers	1:00	0:55	21L	D	BE9L	N377P		
Pogors	5/11/2021 1:01	5/11/2021 0:55	21L	D	BE9L	N377P		
Rogers	5/11/2021	5/11/2021	ZIL	J D	BESE	11377F		
Fox	5:03	4:57	21L	D	C525	N525JW		
	5/12/2021	5/12/2021			0020			
Anon-1	23:45	23:43	03R	D	UNKN	N918EG		
	5/13/2021	5/13/2021						
Ledford	14:23	14:24	03R	Α	UNKN	N3126W		
	5/15/2021	5/15/2021						
Ledford	13:31	13:24	21L	D	UNKN	N178AF		
Ledford	5/15/2021 13:50	5/15/2021 14:02	211	^	LINUZNI	N78JM		
Leafora	5/15/2021	5/15/2021	21L	Α	UNKN	IN / ØJIVI		
Anon-1	15:35	15:41	21L	Т	UNKN	N258SB		
7.11011 2	5/16/2021	5/16/2021			OTTICE.	1123002		
Mosler	0:01	0:19	21L	Α	CL35	LXJ593		
	5/16/2021	5/16/2021						
Fox	5:24	5:27	03R	Α	BE9L	N329GS		
	5/16/2021	5/16/2021						
Yates	14:13	14:12	21L	Α	C68A	EJA514		
Anon 1	5/16/2021	5/16/2021	211	_	LINUZNI	N0015C		
Anon-1	17:23 5/16/2021	17:12 5/16/2021	21L	D	UNKN	N901DC		
Fox	21:08	21:00	21L	D	BE58	N661WL		
100	5/17/2021	5/17/2021	- 1 L		DESC	INCOTANT		
Anon-1	3:47	3:38	21L	D	WW24	N27TZ	NMS03	82.2

	5/17/2021	5/17/2021					
Fox	6:07	5:58	26L	Α	B763	UNKNOWN	
	5/17/2021	5/17/2021					
Ledford	18:27	18:30	21L	Α	UNKN	N81771	
	5/17/2021	5/17/2021					
Lennon	19:05	19:05	21L	D	UNKN	N428JD	
	5/18/2021	5/18/2021					
Dutro	13:26	13:27	03R	Α	E545	LXJ417	
	5/18/2021	5/18/2021					
Schneeberg	18:28	18:10	UNK	0	UNKN	N1958C	
	5/18/2021	5/18/2021	_				
Mosler	19:55	19:55	03R	Α	ASTR	N207BC	
	5/18/2021	5/18/2021					
Mosler	20:24	20:28	03R	Α	GA5C	N500GU	
	5/19/2021	5/19/2021					
Anon-1	7:51	7:58	21L	Α	J328	UJC560	
	5/19/2021	5/19/2021					
Anon-1	8:07	7:48	21R	D	UNKN	N98PC	
	5/19/2021	5/19/2021					
Mosler	8:26	8:31	03R	Α	C680	N927AC	
	5/19/2021	5/19/2021					
Dutro	8:56	9:02	03R	Α	H25B	ECJ80	
	5/19/2021	5/19/2021					
Dutro	10:20	10:25	03R	Α	GLF4	XGN290	
	5/19/2021	5/19/2021					
Hill	13:15	13:13	21L	D	H25B	JTL58	
	5/19/2021	5/19/2021					
Hill	15:31	15:29	21L	D	E55P	N423N	
	5/19/2021	5/19/2021					
Hill	15:47	15:42	21L	D	CL60	N469ED	
	5/19/2021	5/19/2021					
Hill	15:53	15:35	21L	D	C525	N210MB	
	5/19/2021	5/19/2021					
Dutro	18:54	18:49	21L	D	E545	LXJ426	
	5/19/2021	5/19/2021					
Yates	21:19	21:19	21L	D	UNKN	N7784G	
	5/19/2021	5/19/2021					
Mosler	21:42	21:37	21L	D	BE40	N800SD	
_	5/20/2021	5/20/2021					
Fox	6:07	6:04	16	D	UNKN	N2AQ	
_	5/20/2021	5/20/2021					
Fox	6:14	6:01	21L	D	P28R	N7545J	
_	5/20/2021	5/20/2021	241		5252	NA COVA	
Fox	6:20	6:20	21L	D	B350	N169KA	
	5/20/2021	5/20/2021	025		CLEA	NOTORY	
Mosler	7:18	7:21	03R	Α	GLF4	N958BX	

	5/20/2021	5/20/2021					
Mosler	7:42	7:47	03R	Α	C560	N469ES	
WIOSICI	5/20/2021	5/20/2021	USIN		2300	1440323	
Mosler	10:23	10:25	03R	Α	CL35	LXJ583	
WIOSICI	5/20/2021	5/20/2021	USIN		CLSS	LAJSOS	
Mosler	10:27	10:31	03R	٨	C525	N507HP	
iviosiei	5/20/2021	5/20/2021	USK	Α	C323	N307FF	
Mosler	10:46		020	^	FEED	EJA434	
iviosier		10:51	03R	Α	E55P	EJA434	
Decem	5/20/2021	5/20/2021	020	^	FFFD	E14424	
Rogers	10:47	10:51	03R	Α	E55P	EJA434	
D	5/20/2021	5/20/2021	020		CI 20	EVALUE O A E	
Rogers	12:25	12:51	03R	Α	CL30	FWK945	
D	5/20/2021	5/20/2021	020		1.18.1178.1	NIC 4ON 4V	
Rogers	12:35	12:39	03R	Α	UNKN	N640MY	
	5/20/2021	5/20/2021			0		
Mosler	17:04	17:09	03R	Α	GL5T	EJA104	
_	5/20/2021	5/20/2021					
Dutro	18:01	17:53	UNK	D	CL30	N325WJ	
	5/20/2021	5/20/2021					
Dutro	18:05	18:10	03R	Α	GLF4	N5GF	
	5/20/2021	5/20/2021					
Mosler	18:06	18:10	03R	Α	GLF4	N5GF	
	5/20/2021	5/20/2021					
Mosler	18:14	18:20	03R	Α	GLF6	N922H	
	5/20/2021	5/20/2021					
Dutro	18:15	18:22	03R	Т	C56X	PWA4	
	5/20/2021	5/20/2021					
Mosler	18:16	18:22	03R	Т	C56X	PWA4	
	5/20/2021	5/20/2021					
Dutro	18:21	18:14	UNK	0	BE40	N432MA	
	5/20/2021	5/20/2021					
Dutro	18:57	19:00	03R	Α	C25B	DCM4289	
	5/20/2021	5/20/2021					
Dutro	18:59	19:03	03R	Α	E545	LXJ422	
	5/20/2021	5/20/2021					
Dutro	19:01	19:03	03R	Α	E545	LXJ422	
	5/20/2021	5/20/2021					
Dutro	19:04	19:07	03R	Α	C56X	N735XL	
	5/21/2021	5/21/2021					
Dutro	10:58	11:00	03R	Α	GLF4	N444QC	
	5/21/2021	5/21/2021					
Dutro	13:11	13:32	03R	Α	C750	TWY17	
	5/21/2021	5/21/2021					
Schneeberg	16:00	15:58	UNK	D	UNKN	N5QV	
	5/21/2021	5/21/2021					
Mosler	17:23	17:27	03R	Α	BE20	CTE585	

	5/21/2021	5/21/2021						T
Dutro	17:29	17:42	03R	Т	GLF4	LXJ455		
Dutio	5/21/2021	5/21/2021	031	'	OLI 4	LX1433		
Dutro	17:31	17:42	03R	Т	GLF4	LXJ455		
Dutto			USK	1	GLF4	LAJ455		
Durber	5/21/2021	5/21/2021	020		LINUZNI	ITI 524		
Dutro	17:41	17:42	03R	Α	UNKN	JTL521		
5 1	5/21/2021	5/21/2021	020		BE20	N40264		
Dutro	17:55	17:58	03R	Α	BE20	N1926A		
	5/21/2021	5/21/2021	000		0.54			
Dutro	18:10	18:14	03R	Α	GLF4	N444QC		
	5/21/2021	5/21/2021						
Dutro	20:31	20:39	03R	Α	UNKN	N9522L		
	5/21/2021	5/21/2021						
Mosler	23:57	23:49	03R	D	PAY1	N914AS		
	5/22/2021	5/22/2021						
Mosler	5:23	5:29	03L	Α	UNKN	N457MT		
	5/22/2021	5/22/2021						
Fox	6:25	6:10	21L	D	UNKN	N6919J		
	5/22/2021	5/22/2021						
Hill	8:30	8:29	21L	D	BE40	JTL480		
	5/22/2021	5/22/2021						
Hill	8:34	8:29	21L	D	BE40	JTL480		
	5/22/2021	5/22/2021						
Hill	8:43	8:24	UNK	D	UNKN	N178AF		
	5/22/2021	5/22/2021						
Poole	9:05	8:42	21L	D	UNKN	N84400		
	5/22/2021	5/22/2021						
Hill	9:18	9:09	21L	D	F900	N888ZA		
	5/22/2021	5/22/2021						
Hill	9:23	9:25	21L	D	GLF4	N1TM		
	5/22/2021	5/22/2021						
Hill	9:25	9:25	21L	D	GLF4	N1TM		
	5/22/2021	5/22/2021						
Hill	9:26	9:26	21L	D	EA50	N500ZH	<u></u>	
	5/22/2021	5/22/2021						
Hill	9:33	9:27	21L	D	GLEX	N683GA		
	5/22/2021	5/22/2021						
Dutro	9:58	9:50	21L	D	CL35	N31TF		
	5/22/2021	5/22/2021						
Hill	14:50	14:51	21L	D	GALX	N868SC		
	5/22/2021	5/22/2021						
Hill	15:04	15:03	21L	D	GLF4	EDG58		
	5/22/2021	5/22/2021						
Hill	15:16	15:12	21L	D	C525	N430JF		
	5/22/2021	5/22/2021						
Hill	16:19	16:19	21L	D	GLF4	N401JS		
			1				1	1

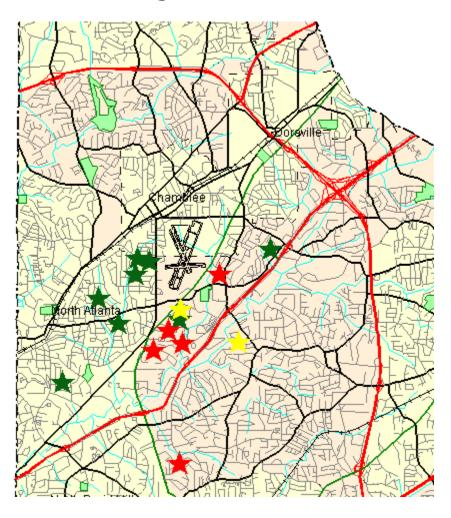
	5/23/2021	5/23/2021						
Mosler	1:19	1:20	03L	Α	UNKN	N445CH		
	5/23/2021	5/23/2021	001		0.11111	10000		
Dutro	13:40	13:45	03R	Α	UNKN	N207ST		
	5/23/2021	5/23/2021						
Dutro	13:47	13:45	03R	Α	UNKN	N207ST		
	5/23/2021	5/23/2021						
Dutro	13:55	14:00	03R	Α	C56X	N837JS		
	5/23/2021	5/23/2021						
Dutro	14:49	15:00	03R	Α	CL30	FWK945		
	5/23/2021	5/23/2021						
Dutro	15:04	15:13	03R	Т	E55P	LXJ348		
	5/23/2021	5/23/2021						
Dutro	15:21	15:25	03R	Α	BE40	JTL345		
	5/23/2021	5/23/2021						
Dutro	15:31	15:35	03R	Α	E55P	N68TJ		
	5/23/2021	5/23/2021						
Dutro	15:39	15:43	03R	Α	BE10	N24EM		
	5/23/2021	5/23/2021	0011					
Dutro	16:45	16:46	UNK	Α	UNKN	LXJ408		
2 0.0.0	5/23/2021	5/23/2021	0		- Cranar	2.0.00		
Ledford	17:07	17:07	03R	Α	UNKN	N94AD		
2001010	5/24/2021	5/24/2021	0011	7,	O T T T T T T T T T T T T T T T T T T T	113 17 12		
Mosler	0:29	0:30	03R	Α	GLF5	N446VG		
11103101	5/24/2021	5/24/2021	0011	7,	02.13	1111010		
Dutro	15:51	15:55	03R	Α	BE9L	N329GS		
2 0.0.0	5/24/2021	5/24/2021	0011			1102000		
Dutro	15:59	16:05	03R	Α	C441	N441LS		
	5/24/2021	5/24/2021	0011		0112			
Dutro	18:34	18:40	03R	Α	HDJT	N120GE		
_ 0.0.0	5/25/2021	5/25/2021						
Anon-1	3:03	2:59	21L	D	PC12	SKQ31	NMS03	69
_	5/25/2021	5/25/2021						
Dutro	8:06	8:12	03R	Α	LJ60	N711SE		
_ 0.0.0	5/25/2021	5/25/2021						
Anon-1	23:27	23:27	21L	Α	CL30	N773RC		
_	5/25/2021	5/25/2021						
Anon-1	23:54	23:59	21L	Α	SF50	N626HH		
_	5/25/2021	5/25/2021						
Anon-1	23:57	23:59	21L	Α	SF50	N626HH		
	5/26/2021	5/26/2021						
Dutro	10:29	10:31	UNK	Α	CL35	EJA741		
	5/26/2021	5/26/2021	0	1.				
Hill	12:56	12:55	21L	D	GLF4	DCM4212		
	5/26/2021	5/26/2021			J., ,	2011117212		
Hill	13:16	13:16	21L	D	C68A	EJA535		
11111	13.10	13.10	_ <u> </u>		COOA	LIMJJJ		

	5/26/2021	5/26/2021						
Yates	17:24	17:22	21R	Α	UNKN	N704RB		
	5/27/2021	5/27/2021		, ,	J. C.	111 6 1112		
Anon-1	0:06	0:05	21L	D	C525	N525JW	NMS03	74.5
7011 2	5/27/2021	5/27/2021			6323	11323311	11111303	7 1.5
Anon-1	1:04	1:04	21L	D	C560	N469ES	NMS03	77
741011 1	5/27/2021	5/27/2021				1410323	14171303	, ,
Anon-1	3:21	3:20	21L	D	C208	N414CY	NMS03	73.4
741011 1	5/27/2021	5/27/2021	210		C200	1141461	14141303	75.4
Fox	4:01	3:53	26L	Α	MD11	UNKNOWN		
TOX	5/27/2021	5/27/2021	201		IVIDII	ONKINOVIN		
Dutro	7:56	7:53	03R	Α	BE58	FNX1652		
Dutio	5/27/2021	5/27/2021	USIN	A	BLJO	TIVATOSZ		
Dutro	8:40	8:41	03R	_	CECV	GAJ583		
Dutro			USK	Α	C56X	GAJ583		
Nogel	5/27/2021	5/27/2021	211	_	DC13	NECDA		
Nagel	14:37	14:39	21L	Α	PC12	N56JW		
	5/27/2021	5/27/2021	245					
Schneeberg	17:38	17:38	21R	D	UNKN	N73924		
	5/28/2021	5/28/2021						
Anon-1	0:53	0:53	16	D	AC50	CTL67	NMS03	74.9
	5/28/2021	5/28/2021						
Anon-1	1:15	1:16	UNK	Α	UNKN	N523CT		
	5/28/2021	5/28/2021						
Hill	12:55	12:53	21L	D	C525	N210MB		
	5/28/2021	5/28/2021						
Hill	13:02	13:01	21L	D	E55P	EJA416		
	5/28/2021	5/28/2021						
Hill	13:03	13:03	21L	D	C56X	N654PD		
	5/28/2021	5/28/2021						
Hill	15:16	15:12	21L	D	C700	N75RA		
	5/28/2021	5/28/2021						
Dutro	19:42	19:41	21L	D	ASTR	N321AJ		
	5/28/2021	5/28/2021						
Fox	23:28	23:25	21L	D	H25B	N58BL		
	5/29/2021	5/29/2021						
Hill	9:57	9:55	21L	D	CL35	EJA753		
	5/29/2021	5/29/2021						
Hill	10:43	10:45	21L	D	HDJT	JIT45		
	5/29/2021	5/29/2021				33		
Anon-1	12:20	11:55	21L	D	UNKN	N6711G	NMS03	75
, 110/11 1	5/29/2021	5/29/2021	<u> </u>		JIVINIV	140/110	14141202	,,
Hill	12:37	12:37	21L	D	FA20	N81P		
1 /1111	5/29/2021	5/29/2021	Z1L	ע ן	I AZU	INOTL		
 			211	L	CEON	EIVESS		
Hill	12:52	12:51	21L	D	C68A	EJA523		
	5/29/2021	5/29/2021	241	_	FAF0	N14.2 C.N.4V./		
Hill	12:57	12:57	21L	D	FA50	N136MV	1	

	5/29/2021	5/29/2021						
Dutro	17:01	17:03	UNK	Α	C560	N778JS		
Datio	5/29/2021	5/29/2021	ONK		C300	1477633		
Dutro	17:20	17:21	03R	Α	E55P	EJA418		
Dutio	5/29/2021	5/29/2021	USIN	<u> </u>	LJJF	LJA418		
Dutro	20:57	20:58	03R	Α	C525	DCM5874		
Dutio	5/30/2021	5/30/2021	USN	A	C323	DCIVI3674		
Fov	2:45	2:46	03L	_	C208	N208LS		
Fox	5/30/2021	5/30/2021	USL	Α	C208	INZUOLS		
Dutro	13:36	13:37	03R	Α	E545	LXJ408		
Dutio	5/30/2021	5/30/2021	USK	A	E343	LAJ406		
Dutro	14:04	14:05	03R	_	FA50	N50HN		
Dutro	5/30/2021	5/30/2021	USK	Α	FASU	אוחטכאו		
Dutro	14:16	14:17	03R	_	LJ35	USC101		
Dutro			USK	Α	LJ35	03C101		
Dutro	5/30/2021 14:20	5/30/2021	03R	_	C25B	N16BG		
Dutro		14:21	USK	Α	CZSB	INTORG		
Anon 1	5/31/2021	5/31/2021	16	D	C200	NATACY		
Anon-1	2:56 5/31/2021	2:56	16	U	C208	N414CY		
Durtus		5/31/2021	241		CCEO	NZOZCV		
Dutro	12:21	12:20	21L	D	C650	N787CV		
11:11	5/31/2021	5/31/2021	241		FAF0	DCMC7F0		
Hill	14:35	14:34	21L	D	FA50	DCM6759		
11:11	5/31/2021	5/31/2021	241		DC12	NESODE		
Hill	14:41	14:40	21L	D	PC12	N539PE		
Cassia	5/31/2021	5/31/2021	241		FAF0	NEOLIN		
Coggia	15:19	15:18	21L	D	FA50	N50HN		
Hill	5/31/2021 15:35	5/31/2021 15:35	21L	D	CL30	N26FE		
ПШ	5/31/2021	5/31/2021	ZIL	D	CLSU	INZOFE		
Hill	16:42	16:41	21L	D	C750	TWY17		
ПШ	5/31/2021	5/31/2021	ZIL	D	C/30	1 1 1 1 1 1		
Hill	17:38	17:38	21L	D	C680	JTL630		
ПШ	5/31/2021	5/31/2021	ZIL	D	C080	J11030		
Hill	18:53	18:53	21L	D	H25B	N104RF		
ПШ	5/31/2021	5/31/2021	ZIL	D	П23В	NIU4KF		
Hill	19:38	19:16	21R	D	UNKN	N885GT		
11111	5/31/2021	5/31/2021	Z 1 1\	<i>U</i>	CIVINI	INCOONI	1	
Hill	19:53	19:52	21L	D	GLF5	N942JT		
	5/31/2021	5/31/2021	<u> </u>	, U	J. J.	1424211	1	
Hill	19:57	19:57	21L	D	GLF4	HI1025		
1 (111)	5/31/2021	5/31/2021	Z1L		JL14	1111023	+	
Needle	19:58	19:57	21L	D	GLF4	HI1025	NMS03	81
INCCUIC	5/31/2021	5/31/2021	Z1L	U	JU14	1111023	INIVIOUS	01
Hill	21:01	21:01	21L	D	E35L	N728PH		
1 (1111	5/31/2021	5/31/2021	Z1L	U	LJJL	IN/ ZOFII	1	
Hill	21:47	21:46	211	D	F900	N167PD		
ПШ	21:4/	21:46	21L	D	F900	N167BD		

	5/31/2021	5/31/2021					
Fox	21:47	21:46	21L	D	F900	N167BD	
	5/31/2021	5/31/2021					
Penn	23:08	23:25	16	Т	UNKN	N911UG	

Disturbance Location Pin Map – May 2021







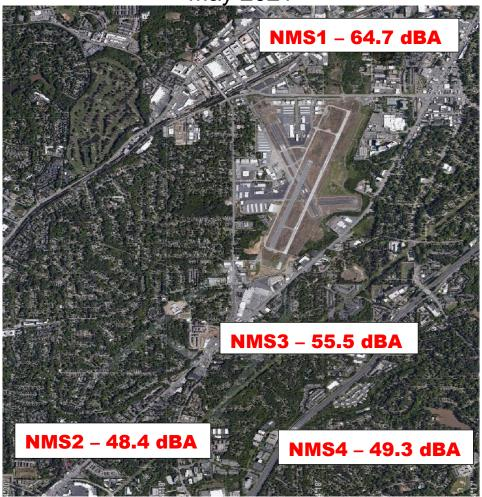
11+ Complaints

Complainants with Complaints Total

(2 Complainant(s) outside of DeKalb County; and 0 unknown)

Monthly Noise Levels at Monitors

May 2021



Noise Terminology

- Decibels (dB) are the unit of measurement on the loudness scale. Decibels that a human can hear are called "A-weighted" or "dBA" on the sound frequency scale.
- The decibel scale is logarithmic, not linear. The smallest detectable change 1 dB; 3 dB for a human is readily detectable; 10 dB seems twice as loud.
- Lmax The maximum A-weighted sound level for a given event the highest level registered on the scale or meter; is not related to the duration for the event.
- DNL A 24-hour time-averaged sound exposure level. It is the noise metric of choice in aircraft sound level measurement. It is also used to define noise contours of equal exposure. All Federal agencies have adopted DNL (LDNA) as the metric for airport noise analysis. (Day Night Level) (Day Night Level A-weighted)
- Leq The steady A-weighted sound level over any specified period. It is used to identify the average sound level over a given period of time.

Voluntary Curfew Operations & Operators Summary/Letter Status

Operations Summary:

The airport identified a total of **458** (**99.5%**) of the **460** operations during the voluntary curfew period (11PM-6AM) during the month of **May 2021**. Of the **458** identified operations, **249** (**54.4%**) were classified as **medical transport** (e.g., **Med-Evac**) or other critical flights. These aircraft are identified in **red bold font** below.

- Out of the *identified* operations, **93 one-time** operations were conducted during this period.
- Out of the *identified* operations, **365 multi-time** operations were conducted during this period, (i.e., sum of all aircraft operations in which an aircraft flew more than once during the voluntary curfew).

Operators Identified / Multi-Use:

168 operators were identified using the airport during the voluntary curfew period (does not include unknown aircraft).

75 operators were identified using the airport during the voluntary curfew period for 2 or more times during the month.

31 multi-use operators were identified as Med-Evac and/or emergency flights.

Complaints received from operations conducted during the voluntary curfew period:

199 complaints were received during May 2021.

53 (27%) complaints were received for operations conducted during the voluntary curfew period (**including** those complaints that were found to be non-correlated or indirect).

This Month - May 2021 N#'s (Multi-Use):

<u>40 Aircraft with 2 Operations</u> (N914AS, N247WE, N420XX, USC101, N398AM, CTE585, N9686M, N706MT, N457MT, N382AM, N469ES, N407LS, N475TA, N9298S, N196AH, N41GX, N154JK, N6981H, N542MT, N777WY, N545HF, N2551U, N553BW, N891AA, N288SF, N265CM, CTL68, N125SB, N608HF, KFS23, N6149J, N9341S, N626HH, RAX131, N332AM, CSJ52, N349SB, N11JE, N446VG)

<u>12 Aircraft with 3 Operations</u> (N16BG, N355AE, N485AE, N27TZ, N885GT, N63AE, N400WK, N681GH, N184SF, DCM6007, N577LF, N119RP)

9 Aircraft with 4 Operations (N908CB, N860CR, N841MS, EMD28, N895CR, N918EG, N910U, N577XW, CTL66)

5 Aircraft with 5 Operations (N133PE, N911UG, N151LN, N329SG, N423AE)

1 Aircraft with 7 Operations (N525JW)

2 Aircraft with 8 Operations (N208LS, SKQ43)

1 Aircraft with 11 Operations (N377P)

1 Aircraft with 14 Operations (N103AV)

1 Aircraft with 16 Operations (N445CH)

1 Aircraft with 30 Operations (SKQ31)

1 Aircraft with 39 Operations (CTL67)

1 Aircraft with 48 Operations (N414CY)

Last Month - April 2021 N#'s (Multi-Use):

<u>40 Aircraft with 2 Operations</u> (CTL314, N6149J, N550AJ, N320GV, N649AE, N325AM, N9341S, EMD28, N5904A, N330NX, N628JW, N151LN, N81771, N154JK, N125SB, FWK913, RLI379, GRP19, N553AE, N430RR, EJA427, N445CH, N278EH, N4488H, N63AE, HPJ650, N208PC, N469ES, N864AM, N477GJ, N914AS, N140SB, N927AM, N174B, RAX123, N519SF, EJA543, N525JW, VTE611, N377P

7 Aircraft with 3 Operations (N48AE, N61942, N605AG, FFL400, JLG533 FTD503, N485AE

7 Aircraft with 4 Operations (N405TB, N332AM, CTE585, SKQ43, CTL68, N309CJ, N348AJ)

1 Aircraft with 5 Operations (N895CR)

2 Aircraft with 6 Operations (N208LS, CTE816)

1 Aircraft with 8 Operations (N918EG)

1 Aircraft with 10 Operations (N329GS)

1 Aircraft with 14 Operations (N6919J)

1 Aircraft with 17 Operations (N103AV)

1 Aircraft with 28 Operations (SKQ31)

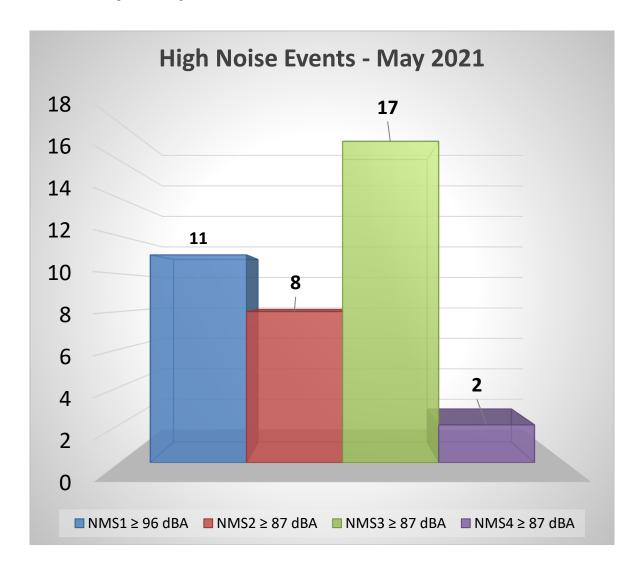
1 Aircraft with 44 Operations (CTL67)

1 Aircraft with 52 Operations (N414CY)

A total of **209** advisory letters were sent to aircraft operators flying during the voluntary curfew period in the month of **May** who were not identified as Med-Evac and/or other emergency flights.

High Noise Event Threshold

The high noise event threshold was developed to work with pilots in methods and techniques that could reduce aircraft noise levels in and around PDK and its residential areas. Noise Monitoring Station (NMS) 1 is located in a commercial district and is set at **96 dBA Lmax** or greater. All other monitors, NMS2, 3, & 4 are located in residential areas and are set at **87 dBA Lmax** or greater. A Total of **37** advisory letters were sent out this month for aircraft identified as Exceeding PDK's high noise event threshold.



May 2021

<u>**2** Aircraft with **2** or more High Noise Event</u> LXJ595, N500GF

April 2021

0 Aircraft with **2 or more** High Noise Event

Comments/Concerns?

Please visit www.pdkairport.org for airport information. You May also contact the airport about noise concerns at pdknoise@dekalbcountyga.gov or call the noise hotline at (770) 936-5442.