**Public Hearing: YES** ⊠ **NO** □ **Department:** Planning & Sustainability

#### **SUBJECT:**

COMMISSION DISTRICT(S): Commission District 03 Super District 06

Application of Toll Brothers c/o Kathryn Zickert, Smith, Gambrell, & Russell LLC to rezone property from O-I (Office Institutional) zoning district to RSM (Small Lot Residential Mix) zoning district to allow the construction of single-family attached townhomes, at 1065 Fayetteville Road.

PETITION NO: D3-2022-2262 Z-22-1246092

PROPOSED USE: Single-family, attached townhomes.

**LOCATION:** 1065 Fayetteville Road, Atlanta, Georgia 30316

PARCEL NO.: 15-147-07-001

**INFO. CONTACT:** Planning & Sustainability

**PHONE NUMBER:** 404-371-2155

#### **PURPOSE:**

Application of Toll Brothers c/o Kathryn Zickert, Smith, Gambrell, & Russell LLC to rezone property from O-I (Office Institutional) zoning district to RSM (Small Lot Residential Mix) zoning district to allow the construction of single-family attached townhomes. The property is located on the east side of Interstate 20, the north side of Graham Circle, and the west side of Fayetteville Road, at 1065 Fayetteville Road in Atlanta, Georgia. The property has approximately 1,068 feet of frontage along Interstate 20, 536 feet of frontage along Graham Circle, 612 feet of frontage along Fayetteville Road and contains 17.2 acres.

#### **RECOMMENDATION:**

COMMUNITY COUNCIL: (Feb. 8, 2023) Approval. (Oct. 12, 2022) Denial.

PLANNING COMMISSION: (March 7, 2023) Pending. (Nov. 1, 2022) Full Cycle Deferral.

**PLANNING STAFF:** 30-Day Deferral.

STAFF ANALYSIS: The applicant is requesting a rezoning from the O-I (Office Institutional) Zoning District to the RSM (Small Lot Residential Mix) Zoning District for development of a 102-unit (fee simple) townhome community. The requested rezoning to RSM is consistent with the Comprehensive Plan. The subject property is located in the Suburban (SUB) future land use character area, which includes RSM as a permissible zoning district (pg. 116) and lists "townhomes" as a primary land use (pg. 115). The proposed zoning appears to be suitable based on its surroundings. Interstate 20 (I-20) abuts the subject property to the west. The proposal provides a reasonable land use transition from the interstate to nearby single-family, detached residential uses north and east of the subject property. Moreover, the subject property would be within 300 feet of another RSM zoned townhome development (Collection at East Lake). From a wider viewpoint, the subject property would add to the desired pattern of moderate density zoning (e.g., MR-2, RSM, and MR-1) along the I-20 corridor. The applicant is requesting a density bonus of two (2) dwelling units per acre (2DUs/acre) for the maximum density allowed within RSM of six (6) dwelling units per acre (6DUs/acre). In exchange for the density bonus, the applicant proffers the installation of a pocket park, a dog park, and a greenway/pedestrian trail as enhanced open space. A variance is required for stream buffer encroachment for pedestrian trail network. The Board of Commissioners, at its November 17, 2022 zoning meeting, deferred the request for two cycles based on the following issues: lack of details regarding stormwater management; access; proposed encroachment into the Sugar Creek floodplain;

and community concerns about suitability, fire safety, flooding, and soil composition. Some of the outstanding issues raised have been addressed. The revised site plan removes all residential lots from the floodplain. A larger swath of dedicated open space for a pocket park is included. A linear greenway is proposed at the center of the development. Other revisions include a reduction in unit size. Sixty-one (61) townhome units are proposed to be 15 feet wide. Homes along Graham Circle will face the right-of-way and contain rear-loaded garages. While improved since its initial presentation, the proposal still has some challenges and will require a number of variances from the Zoning Board of Appeals. The project proposes individual, fee-simple, townhomes, but compliance with applicable setbacks for each individual lot is incomplete. Additionally, minimum lot width for single-family, attached units is 25 feet. 15-foot-wide lots may be considered by the Zoning Board of Appeals, assuming there is a demonstrated physical hardship on-site that requires zoning relief. The proposed retaining wall height may also be subject to variance approval. Details regarding stormwater management are absent. Lastly, two access points are proposed with one full access ingress/egress at Fayetteville Road and an emergency only access on Graham Circle. Graham Circle is a narrow street with on-street parking, however, use of only one access may pose internal circulation and traffic issues. Insight from transportation staff has been requested. Based upon review of Section 7.3.5. (D, E, G, and H) of the Zoning Ordinance, staff recommends a "30-Day Deferral to the April 25, 2023 Board of Commissioners' a.m. public hearing for further consideration and refinement of this proposal".

**PLANNING COMMISSION VOTE:** (March 7, 2023) Pending. (November 1, 2022) Full Cycle Deferral 7-1-0. Vivian Moore moved, Jon West seconded for a one-full cycle deferral to the January 2023 zoning agenda. Tess Snipes opposed.

**COMMUNITY COUNCIL VOTE/RECOMMENDATION:** (February 8, 2023) Approval 5-2-0. (October 12, 2022) Denial 3-2-1. Council recommended denial due to concerns about fire safety with the units being too close to each other, potential flooding impacts, and the fact that geological studies had not yet been done regarding adequacy of the soils. The Council indicated that even though the Planning & Sustainability Department was charged with ensuring these issues were addressed during the land development permit phase, it appeared that in many cases these issues remained during or after construction.

# DeKalb County

#### **DeKalb County Department of Planning & Sustainability**

#### 178 Sams Street, Decatur, GA 30030

(404) 371-2155 / www.dekalbcountyga.gov/planning

Planning Commission Hearing Date: March 7, 2023
Board of Commissioners Hearing Date: March 30, 2023

#### **STAFF ANALYSIS**

Case No.:	Z-22-1246092		<b>Agenda #:</b> 202	2-226	52
Location/Address:	1065 Fayetteville Road		Commission Di	strict	: 03 Super District: 06
Parcel ID(s):	15-147-07-001				
Request:	Rezone from the O-I (Office Institutional) Zoning District to RSM (Small Lot Residential Mix) Zoning District to allow the construction of single-family attached townhomes.				
Property Owner(s):	Beasley Family Towers, LLC				
Applicant/Agent:	Toll Brothers, Inc. c/o Kathryn M. Zickert-Smith, Gambrell and Russell, LLP				
Acreage:	17.2 acres				
Existing Land Use:	Utilities				
Surrounding Properties:	North: R-75 East: R-75 South: City of Atlanta West: MR-2 (across I-20)				
Comprehensive Plan:	SUB	X Co	onsistent		Inconsistent
	,		L		

**Staff Recommendation:** 30-day deferral.

The applicant is requesting a rezoning from the O-I (Office Institutional) Zoning District to the RSM (Small Lot Residential Mix) Zoning District for development of a 102-unit (fee simple) townhome community. The requested rezoning to RSM is consistent with the *Comprehensive Plan*. The subject property is located in the Suburban (SUB) future land use character area, which includes RSM as a permissible zoning district (pg. 116) and lists "townhomes" as a primary land use (pg. 115).

The proposed zoning appears to be suitable based on its surroundings. Interstate 20 (I-20) abuts the subject property to the west. The proposal provides a reasonable land use transition from the interstate to nearby single-family, detached residential uses north and east of the subject property. Moreover, the subject property would be within 300 feet of another RSM zoned townhome development (*Collection at East Lake*). From a wider viewpoint, the subject property would add to the desired pattern of moderate density zoning (e.g., MR-2, RSM, and MR-1) along the I-20 corridor.

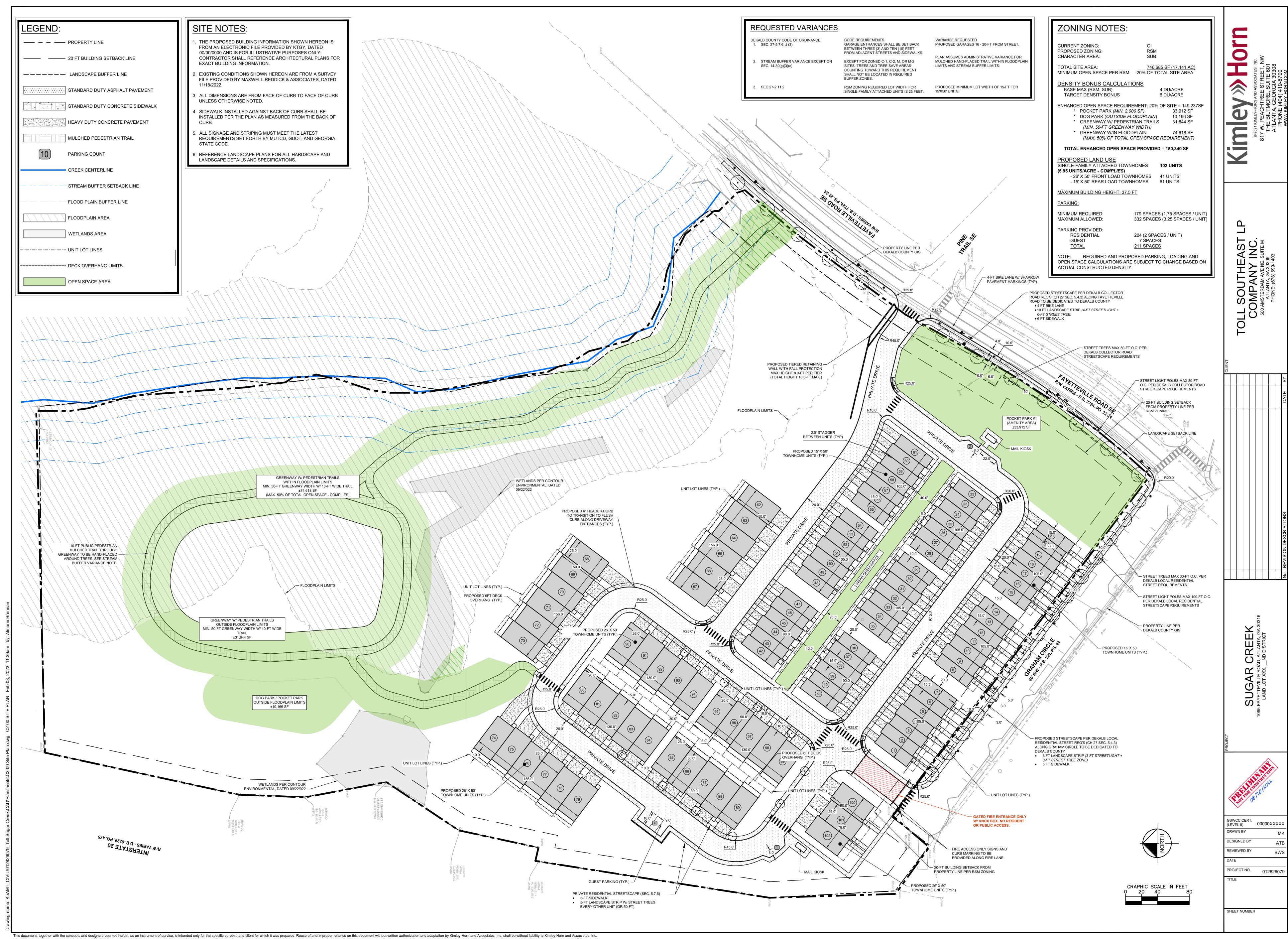
The applicant is requesting a density bonus of two (2) dwelling units per acre (2DUs/acre) for the maximum density allowed within RSM of six (6) dwelling units per acre (6DUs/acre). In exchange for the density bonus, the applicant proffers the installation of a pocket park, a dog park, and a

greenway/pedestrian trail as enhanced open space. A variance is required for stream buffer encroachment for pedestrian trail network.

The Board of Commissioners, at its November 17, 2022 zoning meeting, deferred the request for two cycles based on the following issues: lack of details regarding stormwater management; access; proposed encroachment into the Sugar Creek floodplain; and community concerns about suitability, fire safety, flooding, and soil composition. Some of the outstanding issues raised have been addressed. The revised site plan removes all residential lots from the floodplain. A larger swath of dedicated open space for a pocket park is included. A linear greenway is proposed at the center of the development. Other revisions include a reduction in unit size. Sixty-one (61) townhome units are proposed to be 15 feet wide. Homes along Graham Circle will face the right-of-way and contain rear-loaded garages.

While improved since its initial presentation, the proposal still has some challenges and will require a number of variances from the Zoning Board of Appeals. The project proposes individual, fee-simple, townhomes, but compliance with applicable setbacks for each individual lot is incomplete. Additionally, minimum lot width for single-family, attached units is 25 feet. 15-foot-wide lots may be considered by the Zoning Board of Appeals, assuming there is a demonstrated physical hardship on-site that requires zoning relief. The proposed retaining wall height may also be subject to variance approval. Details regarding stormwater management are absent. Lastly, two access points are proposed with one full access ingress/egress at Fayetteville Road and an emergency only access on Graham Circle. Graham Circle is a narrow street with on-street parking, however, use of only one access may pose internal circulation and traffic issues. Insight from transportation staff has been requested.

Based upon review of Section 7.3.5. (D, E, G, and H) of the *Zoning Ordinance*, staff recommends a 30-day deferral for further consideration and refinement of this proposal.





## Rezoning Application to Amend the Official Zoning Map of DeKalb County, Georgia

Date Received:	Application No:			
Applicant Name: <u>Toll Brothers, Inc. c/o Kathryn M. Zickert-Smith, Gambrell and Russell, LLP</u> Applicant E-Mail Address: <u>kzickert@sgrlaw.com</u> Applicant Mailing Address: <u>1105 West Peachtree Street, N.E., Suite 1000, Atlanta, Georgia 30309</u>				
Applicant Daytime Phone: 404-815-3	704 Fax: 404-685-7004			
Owner Name: Beasley Family Tower	Owner Name: <u>Beasley Family Towers, LLC</u> If more than one owner, attach list of owners.			
Owner Mailing Address: 3033 Riviera	a Drive, #200, Naples, Florida 34103-2750			
Owner Daytime Phone:				
Address of Subject Property: 1065 Fayetteville Road, Atlanta, Georgia 30316				
Parcel ID#:15 147 07 001				
Acreage: 17.2 ac Commission District: 3, 6				
Present Zoning District(s): O-I				
Proposed Zoning District: RSM	1			
Present Land Use Designation: Suburban				
Proposed Land Use Designation (if applicable): N/A				



Chief Executive Officer

#### DEPARTMENT OF PLANNING & SUSTAINABILITY

Director

Michael Thurmond Andrew A. Baker, AICP

#### REZONING APPLICATION CHECKLIST

Submit 4 printed, collated sets of the complete application (no staples, no binders) and a PDF version on a flash drive

- X 1. Schedule a mandatory Pre-Application Conference with Planning & Sustainability staff by appointment. Obtain Pre-Application form (to be completed in pre-application meeting). Please call 404-371-2155 for appointment. X 2. Hold a Pre-Submittal Community Meeting with surrounding neighborhood associations and residents. Provide documentation of the meeting (meeting notice and sign in sheets). Letter(s) from homeowners association(s) may also be provided. X 3. Submit **Application** (Submit 4 printed, collated sets and a PDF version on a flash drive. Please assemble materials in the following order.) X A. Application form with name and address of applicant and owner, and address of subject property; X B. Pre-submittal community meeting notice and sign-in sheet and other documentation of meeting, if any; X C. Letter of application and impact analysis Letter of application identifying a) the proposed zoning classification, b) the reason for the rezoning or special use or modification request, c) the existing and proposed use of the property, d) detailed characteristics of the proposed use (e.g. floor area, height of building(s), number of units, mix of unit types, number of employees, manner and hours of operation), d)(optional) statement of conditions discussed with the neighborhood or community, if any. Impact analysis of the anticipated impact of the proposed use and rezoning on the surrounding properties in response to the standards and factors specified in Article 7.3 of the DeKalb County Zoning Ordinance, as attached. If a Major Modification, please include previously approved conditions and Board of Commissioner D. Authorization Form, if applicant is not the owner. Must be signed by all owners of the subject property and notarized. Authorization must contain the mailing address and phone number of any applicant or agent who is authorized to represent the owner(s) of the subject property. Please include warranty deed, if property ownership is less than 2 years. X E. Campaign disclosure statement (required by State law). F. Legal boundary survey of the subject property, (showing boundaries, structures, and improvements), prepared and sealed within the last year by a professional engineer or land surveyor registered in the State of Georgia. (If survey shows property on opposite sides of a public street right-of-way, file a separate application for each property.) G. Site Plan, printed to scale, folded, of any existing and or proposed development/redevelopment. For projects larger than 1 acre, site plan should be at least 1:50 scale. The site plan must include the following: X a. complete boundaries of subject property; X b. dimensioned access points and vehicular circulation drives; X c. location of all existing and proposed buildings, structures, setbacks and parking; x d. location of 100 year floodplain and any streams; e. notation of the total acreage or square footage of the subject property; X f. landscaping, tree removal and replacement, buffer(s); and g. site plan notes of building square footages, heights, density calculations, lot coverage of impervious surfaces, parking ratios, open space calculations, and other applicable district standards. X H. Reduced Site Plan, reduced to 8.5" x 11". X I. Written Legal Description of metes and bounds of the subject property (can be printed on site plan or survey). J. Building Form Information. Elevation (line drawing or rendering), or details of proposed materials, in compliance

**INCOMPLETE APPLICATIONS WILL NOT BE ACCEPTED** 

x K. Completed, signed Pre-application Form (Provided at pre-application meeting.)

with Article 5 of the Zoning Ordinance.



#### **IMPACT ANALYSIS**

(Please respond to the following standards and factors on a separate sheet.)

Section 27-7.3.5. The following standards and factors are found to be relevant to the exercise of the county's zoning powers and shall govern the review of all proposed amendments to the Official Zoning Map:

- A. Whether the zoning proposal is in conformity with the policy and intent of the Comprehensive Plan.
- B. Whether the zoning proposal will permit a use that is suitable in view of the use and development of adjacent and nearby properties.
- C. Whether the property to be affected by the zoning proposal has a reasonable economic use as currently zoned.
- D. Whether the zoning proposal will adversely affect the existing use of usability of adjacent or nearby properties.
- E. Whether there are other existing or changing conditions affecting the use and development of the property which give supporting grounds for either approval or disapproval of the zoning proposal.
- F. Whether the zoning proposal will adversely affect historic building, sites, districts, or archaeological resources.
- G. Whether the zoning proposal will result in a use which will or could cause excessive or burdensome use of existing streets, transportation facilities, utilities, or schools.
- H. Whether the zoning proposal adversely impacts the environment or surrounding natural resources.



#### **AUTHORIZATION**

The property owner should complete this form or a similar signed and notarized form if the individual who will file the application with the County is not the property owner.

Date:	
TO WHOM IT MAY CONCERN:	
(I) (WE) Beasley Family Towers, LLC	
Name of	owner(s)
being (owner) (owners) of the subject property descri authority to	ibed below or attached hereby delegate
Kathryn M. Zickert, Smith, Gambrell & Russel	II, LLP
Name of Agent	or Representative
to file an application on (my) (our) behalf.	
Notary Public  JERRINE C. FLOWERS MY COMMISSION # HH 257523 EXPIRES: June 29, 2026  Notary Public	Owner Beasley Family Towers, LLC Owner
Notary Public	Owner
Notary Public	Owner



#### **DISCLOSURE OF CAMPAIGN CONTRIBUTION**

In accordance with the Conflict of Interest in Zoning Act, OCGA Chapter 36-67A, the following questions must be answered.

Have you, the applicant, made \$250.00 or more in campaign contribution to a local government official within two years immediately preceding the filling of this application?

If the answer is yes, you must file a disclosure report with the governing authority of DeKalb County showing:

- The name and official position of the local government official to whom the campaign 1. contribution was made.
- The dollar amount and description of each campaign contribution made during the two years immediately preceding the filing of this application and the date of each such contribution.

The disclosure must be filed within 10 days after the application is first filed and must be submitted to the C.E.O. and to the Board of Commissioners of DeKalb County, 1300 Commerce Drive, Decatur, GA 30030.

Notary

**JERRINE C. FLOWERS** COMMISSION # HH 257523 EXPIRES: June 29, 2026

Expiration Date/Seal

\*Notary seal not needed if answer is "no".

Signature of Applicant /Date Beasley Family Towers, LLC

Check one: Owner X Agent



#### **DISCLOSURE OF CAMPAIGN CONTRIBUTION**

In accordance with the Conflict of Interest in Zoning Act, OCGA Chapter 36-67A, the following
questions <u>must</u> be answered.
Have you, the applicant, made \$250.00 or more in campaign contribution to a local government official within two years immediately preceding the filling of this application?
YesNo*
If the answer is yes, you must file a disclosure report with the governing authority of DeKalb County showing:
<ol> <li>The name and official position of the local government official to whom the campaign contribution was made.</li> </ol>
<ol> <li>The dollar amount and description of each campaign contribution made during the two years immediately preceding the filing of this application and the date of each such contribution.</li> </ol>
The disclosure must be filed within 10 days after the application is first filed and must be submitted to the C.E.O. <u>and</u> to the Board of Commissioners of DeKalb County, 1300 Commerce Drive, Decatur, GA 30030.
Notary Signature of Applicant /Date Toll Brothers
Check one: Owner Applicant_ X
Expiration Date/ Seal

\*Notary seal not needed if answer is "no".



#### **DISCLOSURE OF CAMPAIGN CONTRIBUTION**

In accordance with the Conflict of Interest in Zoning Act, OCGA Chapter 36-67A, the following questions <u>must</u> be answered.

Have you, the applicant, made \$250.00 or more in campaign contribution to a local government official within two years immediately preceding the filling of this application?

Yes	Χ	No	*

If the answer is yes, you must file a disclosure report with the governing authority of DeKalb County showing:

- 1. The name and official position of the local government official to whom the campaign contribution was made.
- 2. The dollar amount and description of each campaign contribution made during the two years immediately preceding the filing of this application and the date of each such contribution.

The disclosure must be filed within 10 days after the application is first filed and must be submitted to the C.E.O. <u>and</u> to the Board of Commissioners of DeKalb County, 1300 Commerce Drive, Decatur, GA 30030.

Dennis J. Webb, Jr.

Signature of Applicant /Date

Check one: Owner\_\_\_\_\_ Agent\_ X\_\_\_\_

\*Notary seal not needed if answer is "no".

Expiration Da



#### DISCLOSURE OF CAMPAIGN CONTRIBUTION

In accordance with the Conflict of Interest in Zoning Act, OCGA Chapter 36-67A, the following questions must be answered.

Have you, the applicant, made \$250.00 or more in campaign contribution to a local government official within two years immediately preceding the filling of this application?

Yes	X	No	*

If the answer is yes, you must file a disclosure report with the governing authority of DeKalb County showing:

- 1. The name and official position of the local government official to whom the campaign contribution was made.
- The dollar amount and description of each campaign contribution made during the two years immediately preceding the filing of this application and the date of each such contribution.

The disclosure must be filed within 10 days after the application is first filed and must be submitted to the C.E.O. and to the Board of Commissioners of DeKalb County, 1300 Commerce Drive, Decatur, GA 30030.

**Expiration Da** 

Kathryn M. Zickert

Signature of Applicant /Date

Check one: Owner

\_Agent\_X

<sup>\*</sup>Notary seal not needed if answer is "no".



#### **DISCLOSURE OF CAMPAIGN CONTRIBUTION**

	nce with the Conflict of Interest in Zoning Act, O must be answered.	CGA Chapter 36-67A, the f	ollowing
55 (5)	the applicant, made \$250.00 or more in campain thin two years immediately preceding the filling		overnment
Yes	NoX_*		
If the answ showing: 1.	The name and official position of the local government of the local government of the local government.		V (
2.	The dollar amount and description of each cam years immediately preceding the filing of this a contribution.		
	ure must be filed within 10 days after the applic D. <u>and</u> to the Board of Commissioners of DeKalb		
Notary		Signature of Applica	nt /Date
		Check one: Owner	AgentX
Expiration I	Date/ Seal		
*Notary sea	al not needed if answer is "no".		

1105 W. Peachtree St. NE, Suite 1000 Atlanta, Georgia 30309-3608 Tel: 404 815-3500 www.sgrlaw.com



J. Alexander Brock
Direct Tel: 404-815-3603
Direct Fax: 404-685-6903
jabrock@sgrlaw.com

August 30, 2022

#### Via Email: bhsander@dekalbcountyga.gov

ATTN: Barbara Sanders-Norwood DeKalb County Board of Commissioners 1300 Commerce Drive Decatur, Georgia 30030

This letter is intended to provide campaign contributions as required by state law for Kathryn M. Zickert, Dennis J. Webb, Jr., J. Alexander Brock and Smith, Gambrell & Russell, LLP. This information is being provided in conjunction with Special Land Use Permit application that will be filed for the property at 3507 Memorial Drive. Please be advised that over the past two years (2020-2022) our total contributions have been as follows:

Jan. 2021 Robert Patrick \$500.00 [Kathryn M. Zickert]

June 2021 Robert Patrick \$500.00 [Kathryn M. Zickert]

April 2022 Friends of Larry Johnson for \$1,000.00 [SGR-PAC]

April 2022 Michelle for DeKalb for \$2,000.00 (Michelle Long Spears) [SGR-PAC]

April 2022 Friends of Lorraine Johnson for \$1,000.00 [SGR-PAC]

April 2022 Friends of Lorraine Johnson for \$500.00 [Kathryn M. Zickert]

April 2022 Friends of Lorraine Johnson for \$500.00 [Dennis J. Webb, Jr.]

April 2022 Michelle for DeKalb for \$500.00 (Michelle Long Spears) [Dennis J. Webb, Jr.]

June 2022 Michelle for DeKalb for \$1,600 (Michelle Long Spears) [SGR-PAC]

June 2022 Michelle for DeKalb for \$500 (Michelle Long Spears) [Dennis J. Webb, Jr.]

June 2022 Michelle for DeKalb for \$250 (Michelle Long Spears) [Dennis J. Webb, Jr.]

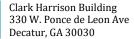
August 2022 Michelle for DeKalb for \$500 (Michelle Long Spears) [Dennis J. Webb, Jr.]

Please let me know if you require any additional information.

Sincerely,

J. Alexander Brock

## **Pre-Application Meeting**





Chief Executive Officer
Michael Thurmond

#### **DEPARTMENT OF PLANNING & SUSTAINABILITY**

Director

Andrew A. Baker, AICP

## PRE-APPLICATION FORM REZONE, SPECIAL LAND USE PERMIT, MODIFICATION, AND LAND USE

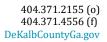
(Required prior to filing application: signed copy of this form must be submitted at filing)

Applicant Name: Alex Brock et al. Phone: _404-815-3603 Email:jabrock@sgrlaw.com				
Property Address: _1065 Fayetteville Rd., Atlanta, GA 30316				
Tax Parcel ID:15-147-07-001 Comm. District(s):3 & 6 Acreage:17.13 acres				
Existing Use:2 cell towers Proposed Use:townhome development				
Supplemental Regs: Overlay District:N/A DRI:TBD				
<b>Rezoning</b> : YesX No				
Existing Zoning:O-I Proposed Zoning:RSM Square Footage/Number of Units: <u>104</u>				
Rezoning Request:Site will require a rezoning to accommodate the request.				
Land Use Plan Amendment: Yes NoX				
Existing Land Use:SUB Proposed Land Use:Consistentx Inconsistent				
Special Land Use Permit: Yes No Article Number(s) 27				
Special Land Use Request(s)				
Major Modification:				
Existing Case Number(s):				
Condition(s) to be modified:				



#### WHAT TO KNOW BEFORE YOU FILE YOUR APPLICATION

Pre-submitta	l Community	Meeting: _	8/30/22	Revie	ew Calendar I	Dates:	X	_PC:	BOC:
_XL	etter of Intent	:XIn	npact Analys	sis:X_	_ Owner Aut	horizatio	on(s):	Car	npaign
Disclosure: _	Zoning	Conditions	:X	Comm	unity Council	Meeting	g:	X P	ublic Notice,
Signs:X	XTree	Survey, Co	onservation:	X	_ Land Distu	rbance I	Permit (	LDP): _	X
Sketch Plat:	X	Bldg. Per	mits:X_	Fire	Inspection: _	X	_Busin	ess Lice	nse:
St	ate License: _		Lighting Pl	an:	_ Tent Permit	:	Subm	ittal For	mat: NO
STAPLES, N	NO BINDERS	PLEASE							
			Rev	iew of Site	e Plan				
Density:6	6-8DU/ac	Density	Bonuses: _	Yes, e	nhanced oper	n space (	walking	g trail, p	ocket park,
outdoor gath	ering area)	Mix of	Uses:NO	OO	en Space:	_20%	Enh	anced O	pen Space:
_Yes	Setbacks:	front	sides	side c	orner r	ear	Lot	Size: _	
Frontage:	S1	reet Width	s:private	e La	ındscape Strip	s:yes		Buffers	:yes
Parking Lot 1	Landscaping:	· · · · · · · · · · · · · · · · · · ·	Parking - Au	to:driv	eways	_ Park	ing - Bi	cycle: _	
Screening: _		Streetscape	s:yes	Sidewa	lks: _yes	Fencing	/Walls:	perim	eter Bldg
Height:37	ft Bldg. (	Orientation	internal_	Bldg. S	Separation:	Bld	g. Mate	rials: _b	oard &
batten, some	brick R	oofs:	Fenestratio	n:	_ Façade Des	ign:	Ga	rages: _	80-90% of
front facade_	Pedestr	ian Plan:	will do	_ Perimete	er Landscape	Strip:			
Possible Var	iances:								
Comments:									
Planner:	Brani	lon White			Date	8/23/	2022	_	
				Filing Fees					
REZONING:			75, R-60, MHF	-			\$500.00		
	RNC, MR-2, OI, OD, OIT,			MU-2, MU-	3, MU-4, MU-5		\$750.00 \$750.00		
			<b>,</b> <del></del>						
I AND HEE M	AD AMENDM	UNIT					\$500.00		



Clark Harrison Building 330 W. Ponce de Leon Ave Decatur, GA 30030



#### **DEPARTMENT OF PLANNING & SUSTAINABILITY**

SPECIAL LAND USE PERMIT

\$400.00

# Public Notification & Community Meeting

1105 W. Peachtree St. NE, Suite 1000 Atlanta, Georgia 30309-3608 Tel: 404 815-3500

www.sgrlaw.com



Kathryn M. Zickert Direct Tel: 404-815-3704 Direct Fax: 404-685-7004

kzickert@sgrlaw.com

August 5, 2022

Petitioner: Toll Brothers, Inc. (Kathryn M. Zickert) Re:

**Subject: Community Meeting Notice** 

Dear Neighbor,

You are receiving this notice because you own property within 500' of 1065 Fayetteville Road, (the "Subject Property"). The Petitioner is seeking a Special Land Use Permit to allow for the development of 104 townhomes. It will need a new Special Land Use Permit to accomplish this goal.

You are invited to participate in a Community Meeting on the proposal on Tuesday, August 30, 2022 at 7:00 PM at the Gresham Library located at 2418 Gresham Road, SE, Atlanta, Georgia 30316 (404.244.4374). The application has not been filed yet so we do not know the public process dates as yet.

The Special Land Use Permit application will be presented at the DeKalb County Planning Commission and the Board of Commissioners at a future date. Further details on these meetings (including whether the hearings will be live or virtual) will be made available on the County's website: www.dekalbcountyga.gov.

Should you have any questions regarding this application, please feel free to contact me.

With kind regards,

Kathryn M. Zickert

Kathyn M & clut

**Jake Meek** cc: Luke Geckeler

#### PROPERTY OWNER NOTIFICATION LIST

D	PROPERTY OWNER NOTIFICATION LIST	
Property Owner	Address	ATLANTA GA 20216
PRESLEY RENEE	2173 LEFFERTS PL 2153 LEFFERTS PL	ATLANTA GA 20216
WILLIAMS CHELSEA MIA		ATLANTA GA 30316
O DWYER PROPERTIES LLC	850 OLD ALPHARETTA RD	ALPHARETTA CA 30005
O DWYER PROPERTIES LLC	850 OLD ALPHARETTA RD	ALPHARETTA GA 30005
GATES AT FLAT SHOALS LLC	325 MONTEVALLO DR	ATLANTA GA 30342
GREGORY RUSSELL	2164 LEFFERTS PL	ATLANTA GA 30316
VEGA EDUARDO ALBERTO EMIR VALLEJO	2168 LEFFERTS PL	ATLANTA GA 20216
MORGAN LOIS ELAINE	2042 BENCAL DR SE	ATLANTA GA 30316
CORDIA GEORGIA 2 LLC	2727 LBJ FREEWAY 806	DALLAS TX 75234
SMITH JAMES	2072 BENCAL DR SE	ATLANTA GA 30316 ATLANTA GA 30316
ECHOLS RUSSELL ECHOLS STACEY	850 FAYETTEVILLE RD SE	
CHRIS 180 SUPPORT ORGANIZATION INC GREATER PINEY GROVE BAPTIST	1017 FAYETTEVILLE RD STE B	ATLANTA GA 30316
	1879 GLENWOOD AVE SE	ATLANTA GA 30316
FORSTER EVAN	2172 LEFFERTS PL	ATLANTA GA 20216
HOUSTON DAVID W O DWYER PROPERTIES LLC	860 GLENWOOD BCH APT 534	ATLANTA GA 30316
WHATLEY VICTORIA E	850 OLD ALPHARETTA RD 2166 LEFFERTS PL	ALPHARETTA GA 30005 ATLANTA GA 30316
CHRIS PROPERTIES GRAHAM	1017 FAYETTEVILLE RD STE B	
		ATLANTA GA 30316
ORR TIKIRA LYGETTE	11408 88TH AVENUE CT SW	LAKEWOOD WA 98498
DEKALB COUNTY CARTER GUS JR	1300 COMMERCE DR 2083 BENCAL DR SE	DECATUR GA 30030
		ATLANTA GA 20216
COFER JESSIE M	2037 BENCAL DR SE	ATLANTA GA 20216
FAYETTEVILLE RD CHURCH OF GOD	1003 FAYETTEVILLE RD SE	ATLANTA GA 30316
FB FLAT SHOALS ROAD LLC	4145 POWELL RD	POWELL OH 43065
KALMACHLANDE JETTA	139 PINETREE CIR	DECATUR GA 30032
HOLLOWAY ARTHUR W	196 SOUTH AVE SE	ATLANTA GA 30315
LEE TERRENCE LENARD	2151 LEFFERTS PL	ATLANTA GA 30316
FLETCHER MIKKO	2147 LEFFERTS PL	ATLANTA GA 30316
LUNDBERG ALEXANDER	1100 TALIWA TRL NE	MARIETTA GA 30068
GUTHRIE AUDREY J	2071 BENCAL DR SE	ATLANTA GA 20216
CULBREATH CHANDRA	2055 BENCAL DR SE	ATLANTA GA 30316
CASHEL INVESTMENTS LLC	850 OLD ALPHARETTA RD	ALPHARETTA GA 30005
ODWYER PROPERTIES LLC	850 OLD ALPHARETTA RD	ALPHARETTA CA 20005
ODWYER PROPERTIES LLC	850 OLD ALPHARETTA RD	ALPHARETTA CA 20005
ODWYER PROPERTIES LLC CHRIS 180 SUPPORT ORGANIZATION INC	850 OLD ALPHARETTA RD	ALPHARETTA GA 30005
	1017 FAYETTEVILLE RD STE B	ATLANTA GA 30316
BANKS PAUL W OM SAI ENTERPRISE INC	3883 CHERU DR	DECATUR GA 30034
	2000 FLAT SHOALS RD SE	ATLANTA GA 20216
OM SAI ENTERPRISES INC DICKENSON COPELAND CARMEN M	2000 FLAT SHOALS RD SE 996 FAYETTEVILLE RD SE	ATLANTA GA 30316 ATLANTA GA 30316
CHRIS 180 SUPPORT ORGANIZATION INC	1017 FAYETTEVILLE RD STE B	ATLANTA GA 30316
DEKALB COUNTY	1300 COMMERCE DR	DECATUR GA 30030
FAYETTEVILLE ROAD CHURCH OF	1003 FAYETTEVILLE RD SE	ATLANTA GA 30316
GRAY HALLIE A JR	2079 BENCAL DR SE	ATLANTA GA 30316
CHRIS 180 SUPPORT ORGANIZATION INC	1017 FAYETTEVILLE RD STE B	ATLANTA GA 30316
PARKS TARYLN T	2174 LEFFERTS PL	ATLANTA GA 30316
BILES ROBBIE HOOD ESTATE PERS REP	1950 FLAT SHOALS RD	ATLANTA GA 30316
ZONGOR MICHAEL E	2244 WINDER CIR	FRANKLIN TN 37064
HOLLOWAY ARTHUR W	196 SOUTH AVE SE	ATLANTA GA 30315
EMERSON JOY C	2087 BENCAL DR SE	ATLANTA GA 30315 ATLANTA GA 30316
GRAY HALLIE ARNETT JR	2079 BENCAL DR SE	ATLANTA GA 30316
PUGH ANDREA	2041 BENCAL DR	ATLANTA GA 30316
WEST CHIQUETTA	2176 LEFFERTS PL	ATLANTA GA 30316
CASH SHELBY	2323 PIEDMONT RD NE UNIT 4309	ATLANTA GA 30310 ATLANTA GA 30324
O DWYER PROPERTIES LLC	850 OLD ALPHARETTA RD	ALPHARETTA GA 30005
ODWYER PROPERTIES LLC	850 OLD ALPHARETTA RD	ALPHARETTA GA 30005
BEASLEY FAMILY TOWERS INC	3033 RIVIERA DR # 200	NAPLES FL 34103
FB FLAT SHOALS ROAD LLC	4145 POWELL RD	POWELL OH 43065
SHREEHARI98 LLC	1046 FAYETTVILLE RD SE	ATLANTA GA 30316
TERSYLBRAN INC	400 MARKET PL	ROSWELL GA 30075
GOOODWIN TEASHIA ADKINS	3556 TAMASSEE LN	BIRMINGHAM AL 35226
MENDHEIM SYNETRA	2048 FLAT SHOALS RD SE	ATLANTA GA 30316
OM SAI ENTERPRISES INC	2000 FLAT SHOALS RD SE	ATLANTA GA 30316
SMITH ASHLEY LYNN	691 14TH ST NW UNIT 103	ATLANTA GA 30318
O DWYER PROPERTIES LLC	850 OLD ALPHARETTA RD	ALPHARETTA GA 30005
JOHNSON QUENTIN	2170 LEFFERTS PL	ATLANTA GA 30316
OMKAR SINGH ENTERPRISES INC	1981 FLAT SHOALS RD SE	ATLANTA GA 30316
DAVIS LAWRENCE	961 FAYETTEVILLE RD SE	ATLANTA GA 30316
DALE RICHARD	2088 BENCAL DR SE	ATLANTA GA 30316
DEKALB COUNTY	1300 COMMERCE DR	DECATUR GA 30030
DEIG IED COOKITI	1000 CONNINENCE DIV	DEG (TON ON JOUGO

MARSHALL RICHARD LOUIS	2063 BENCAL DR SE	ATLANTA GA 30316
ROHDE TYMON P	2045 BENCAL DR	ATLANTA GA 30316
SMITH BRUCE MOORE JR	2178 LEFFERTS PL	ATLANTA GA 30307
JOHNSON DARRON	900 N STAFFORD ST CONDO 1502	ARLINGTON VA 22203
ODWYER PROPERTIES LLC	850 OLD ALPHARETTA RD	ALPHARETTA GA 30005
ODWYER PROPERTIES LLC	850 OLD ALPHARETTA RD	ALPHARETTA GA 30005
AIJ FLAT SHOALS LLC	5887 GLENRIDGE DR STE 440	ATLANTA GA 30328
CHRIS PROPERTIES LLC	1017 FAYETTEVILLE RD SE # B	ATLANTA GA 30316
OM SAI ENTERPRISE INC	2000 FLAT SHOALS RD SE	ATLANTA GA 30316
CHRIS PROPERTIES LLC	1017 FAYETTEVILLE RD	ATLANTA GA 30316
DEY SUBAN	2038 BENCAL DR SE	ATLANTA GA 30316
DEKALB COUNTY	1300 COMMERCE DR	DECATUR GA 30030
CHRIS 180 SUPPORT ORGANIZATION INC	1017 FAYETTEVILLE RD STE B	ATLANTA GA 30316
TRUST OF GREATER PINEY GROVE	1879 GLENWOOD AVE SE	ATLANTA GA 30316
BONILLA JOSE RAUL	987 FAYETTEVILLE RD SE	ATLANTA GA 30316
FAYETTEVILLE RD CHURCH OF GOD	1003 FAYETTEVILLE RD SE	ATLANTA GA 30316

## Toll Brothers, Inc.

1065 Fayetteville Road Rezoning August 30, 2022 @ 7:00 p.m. COMMUNITY MEETING

NAME	ADDRESS	E-MAIL/PHONE NUMBER
Chiquette Wes	Collecture & Exist 610	Chiquettawestegmail.com 4-580 5592
Fleronica marshay Richard Mershau	2063 Bencal Dr	404.663.339D Vm11672 ast-com
YvameNich	986 HAYETTEVILLE & 362/6	yvonne hicks @ hotmail. com
		signoves a bell south, net
Catherine Freeman	2023 Bencal DR SEA 303 K	Signoves & bell south, net Charty Cat 2023 @g mail. Com 4048373-5413
Reginal Freeman	2023 Bencal Drive	
D. Cope   que	996 Fage Heulle	23 copular dogmail: Com 404 988-3022

## Toll Brothers, Inc.

1065 Fayetteville Road Rezoning August 30, 2022 @ 7:00 p.m. COMMUNITY MEETING

NAME	ADDRESS	E-MAIL/PHONE NUMBER
Inla Ulugo	1779 Fagellelourt	404 378-9484
Audrey Guthre	2071 Bencal DR	ass SFAITH AUDREY Q aos. Com
Audrey Guthre Nikita Cobb Barret	Atl Ga 30316	NIKITA COBBIQ GMAIL. Com NIKITA COBBIQ GMAN. edu  190-335-4827c
ANita Deale-Gen	2079 Bencal DRSE YKHINHA, GA 30316	1901-335-4827C V NOORT 25EW 44@ Yahow. Com 404-424-6724C
HAllie GRAY, Jr.	2019 Beneal Dr. SE AHANTA GA 30316	ar Nott- aray @bollsouth. edet
Culbreath, Chandra	2055 Bencal Dr. Attanta Ga. 30376	Chandra 2055@ Comcast. net
Renee Trestey	2173 Lefferts R	Renpresky & gmal. com
Romel Elah	850 Fayetteral Rd	russthervler 200 AOL. som

## Toll Brothers, Inc.

1065 Fayetteville Road Rezoning August 30, 2022 @ 7:00 p.m. COMMUNITY MEETING

NAME	ADDRESS	E-MAIL/PHONE NUMBER
Cynthia Kelley-Maddox	1960 Bencal Drive S.E. ALL ON 30316-	Cynthia maddox 21@ Yahoo, com (404) 645-1735

### Letter of Intent

#### STATEMENT OF INTENT/ WRITTEN JUSTIFICATION

and

Other Material Required by DeKalb County Zoning Ordinance for the Rezoning Application

of

#### TOLL BROTHERS, INC.

for

± 17.2 Acres of Land located in Land Lots 147 and 148, 15th District

#### O-I to RSM

Submitted for the Applicant by:

Kathryn M. Zickert Dennis J. Webb, Jr. J. Alexander Brock Smith, Gambrell & Russell, LLP 1105 W. Peachtree Street, NE Atlanta, GA 30309 404-815-3500

#### I. INTRODUCTION

This Application seeks to rezone  $\pm$  17.2 acres of land located in the northwest quadrant of the intersection of Fayetteville Road and Graham Circle ("Subject Property") from O-I (Office Institutional) to RSM (Residential Small Lot) for a townhome development. The Subject Property is more particularly located at 1065 Fayetteville Road, DeKalb County, Atlanta, Georgia (Parcel ID 1514707001). The property is currently improved with two radio broadcast towers with the remaining area consisting primarily of forested areas and the floodplain of Sugar Creek which borders the property to the northeast. The Applicant intends to redevelop the Subject Property for one hundred and two (102) fee-simple, single family attached townhome residences and associated amenities, including trails and pocket parks ("Proposed The Proposed Development is preserving a large portion of site area as Development"). enhanced open space, including natural woodland and vegetation adjacent to Sugar Creek. The enhanced open space will include  $\pm 12,280$  square feet ("sf") of pocket parks,  $\pm 66,200$  sf of greenway with pedestrian trails, and  $\pm 74,200$  sf of greenway within the floodplain, for a total of  $\pm 152,680$  sf of enhanced open space ( $\pm 20.2\%$  of the total site area). The enhanced open space will allow a 50% density bonus or a total of 6 units per acre for the RSM district<sup>2</sup> (a density of  $\pm 5.93$  units per acre is proposed). The preserved open space will enhance the overall quality of the Proposed Development and be a valuable benefit to its residents.

The applicant and developer, Toll Brothers., Inc. ("Toll Bros." or "Applicant") is an award-winning FORTUNE 500 company founded in 1967, and is the nation's leading builder of luxury homes. Toll Bros. currently builds in 24 states nationwide and has built many communities in the metro Atlanta area. Its stated goal is to build to the highest standards that

<sup>&</sup>lt;sup>1</sup> The radio towers are the former broadcast towers for the WWWE 1100 AM and WAEC 860 AM radio stations.

<sup>&</sup>lt;sup>2</sup> Refer to DeKalb County Code of Ordinances §2.12.5, Tables 2.5 and 2.6.

each market allows, which it seeks to apply to the Proposed Development. The Subject Property is in a fitting location for such high-quality development.

The Proposed Development and the requested RSM zoning are appropriate given what exists in the surrounding area today. To the north and east of the Subject Property are two undeveloped properties owned by the Greater Piney Woods Baptist Church and zoned R-75 (Residential Medium Lot-75). To the south, the Subject Property borders the right-of-way of Graham Circle. Across Graham Circle is the CHRIS 180 administrative offices and assisted living facility which is located within the City of Atlanta and zoned RG-3 (Residential General District) and C-1-C (Community Business District Conditional). To the west, the Subject Property abuts the right-of-way of U.S. Interstate 20 ("I-20") and to the east the Subject Property fronts approximately 623 feet of Fayetteville Road.

The Subject Property is also ±435 feet north of the intersection of Fayetteville Road and Flat Shoals Road, which is a developed commercial node within the City of Atlanta. The commercial node is within walking distance of the Proposed Development, but is in need of revitalization. The node currently consists of several older gas stations and ±10,433 square foot shopping center containing a liquor store, cellular store, and nail salon among other tenants. Adjacent to the shopping center is a Family Dollar retail store located at 2021 Flat Shoals Road in Unincorporated DeKalb. One of the key components to commercial revitalization is the introduction of high-quality residences to support the local businesses, such as the Proposed Development.

In addition, the Proposed Development will act as a transition in use and intensity from the commercial node to the south and the existing single family residential to the north. The primary goal of land use planning is to eliminate or minimize the potential adverse effect of the dissimilar uses of adjacent tracts of land by establishing a harmonious transition between them. The traditional method of achieving this goal is through both "off-site" and "on-site" transition. Off-site transition consists of avoiding the placement of dissimilar uses next to each other by placing uses of intermediate density between them. The proposed townhomes and RSM zoning will allow a transition in intensity and residential density between the commercial node at Fayetteville Road and Flat Shoals to the single family residential homes along Bencal Drive. The Proposed Development will also provide on-site transition, which might either supplement or replace off-site transition and consists of measures imposed on a particular property to protect neighborhoods from adverse effects. To achieve the onsite transition, the proposed site design will preserve approximately 3.5 acres as open space ( $\pm 20.2\%$  of the total site area) closest to the neighboring residential. The green space will remain mostly in its current natural condition with a mix of forest and undergrowth, while a portion will be enhanced with trails and landscaped pocket parks. Moreover, the Subject Property is separated from the closest single family lots along Bencal Drive by the Greater Piney Grove Baptist Church and the Mt Gerizim Church of God properties, which are mostly wooded and landscaped. Furthermore, the Greater Piney Grove Baptist Church property is significantly impacted by stream buffers along Sugar Creek making any future development highly unlikely. As a result, there is over 100 feet of forested buffer between the Subject Property and the closest lot line of the adjacent residence on Bencal Drive. Consequently, there will be no negative impact from the Proposed Development on the existing residential.

In sum, the proposed RSM zoning will allow the development of attractive, modern, upscale housing that is appropriate and harmonious with the existing surrounding development. This document is submitted as a Statement of Intent with regard to this Application, a

preservation of the Applicant's constitutional rights, a Written Justification for the Application as required by the DeKalb County Zoning Ordinance §27-7.3.5.

#### II. IMPACT ANALYSIS

Α.

## THE ZONING PROPOSAL IS IN CONFORMITY WITH THE POLICY AND INTENT OF THE COMPREHENSIVE PLAN

The DeKalb County 2035 Comprehensive Plan ("Comp Plan") designates the Subject Property as being within the Suburban ("SUB") character area. The SUB character area fully allows the proposed RSM zoning district and the townhome use. The intent of the SUB character area is to encourage new development at a density of up to 8 dwelling units per acre with increased connectivity and accessibility. *See DeKalb County 2035 Comprehensive Plan*, pg. 77. The Proposed Development will have a proposed density of ±5.93 units per acre and will install a streetscape with sidewalk along Fayetteville Road and Graham Circle. The sidewalks will provide pedestrian connectivity between the proposed residences and the surrounding community. The Proposed Development also fosters a number of general policies for the SUB character area in the County's Comprehensive Plan:

- Residential Protection Protect stable neighborhoods from in-compatible development that could alter established single-family residential development patterns and density.
- Traditional Neighborhood Principles In appropriate locations encourage residential
  development to conform with traditional neighborhood development principles including
  a higher mix of uses, improved pedestrian vehicular activity and increased pedestrian
  access to retail and other activities.
- Walkability Locate development and activities within easy walking distance of transportation facilities.

- Greenspace Wherever possible, connect to a regional network of greenspace and trails, available to pedestrians.
- Connectivity Promote strong connectivity and continuity between existing and new developments.
- Density Promote moderate density, traditional neighborhood development style residential subdivisions, which may utilize alley ways and rear vehicular access. as well as automobile dependency.

It should also be noted that the Proposed Development aligns with the current draft of DeKalb County's 2050 Comprehensive Land Use Plan ("2050 Comp Plan"). The 2050 Comp Plan has not been adopted as of the filing of this application, however the Applicant feels that it is important to note that the Proposed Development will align with the goals of the soon-to-be-adopted plan. The 2050 Comp Plan designates the Subject Property as being within the Walkable Neighborhoods character area, which allows the townhome with a density of 8 to 12 units per acre. The Walkable Neighborhoods character area is described as being "developed with elements of both the Traditional Neighborhood and Suburban character areas. This area includes smaller lot sizes and more connectivity than Suburban areas." The Proposed Development meets this intent through the smaller lot townhome residences that will have internal sidewalks throughout, which will connect to a proposed streetscape and nearby existing retail and commercial uses, thus promoting walkability.

6

<sup>&</sup>lt;sup>3</sup> The latest draft of the 2050 Comp Plan was obtained from the DeKalb County Planning and Sustainability website at <a href="https://www.dekalbcountyga.gov/planning-and-sustainability/2021-comprehensive-plan-5-year-update">https://www.dekalbcountyga.gov/planning-and-sustainability/2021-comprehensive-plan-5-year-update</a> (last visited on August 24, 2022).

## THE PROPOSED REZONING PERMITS A USE THAT IS SUITABLE IN VIEW OF THE USE AND DEVELOPMENT OF ADJACENT AND NEARBY PROPERTY

The Proposed Development is suitable given the surrounding existing development. The Subject Property is located between undeveloped land to the north, a commercial node to the south, and I-20 to the west. The overall area consists of a mix of older single family detached residential, multifamily residential, commercial, and limited newer townhome and small lot residential. The Proposed Development will add more upscale housing options within walking distance of nearby commercial and act as a transition between the existing commercial and residential uses.

C.

### THE SUBJECT PROPERTY DOES NOT HAVE A REASONABLE ECONOMIC USE AS PRESENTLY ZONED.

The current O-I zoning restricts the development of the Subject Property to office, institutional, multifamily residential, and limited other uses. Since the COVID pandemic, development of new office space has experienced a decline and developing the Subject Property for office use is not practical. Residential development, particularly townhomes, are in demand, however. The Subject Property's proximity to downtown Atlanta and Decatur makes it attractive for residents who want to live in proximity to their employment as well as being near the multitude of restaurants and shops that those urban areas have to offer. As the area continues to grow, there will be a continued demand for a greater mix of residential unit types, including townhome development, beyond the single-family residential and aging multifamily that currently dominates the area. The Proposed Development will meet the market demand,

however the Subject Property must be rezoned to accommodate such a development. Absent a rezoning to a more appropriate district, the Subject Property is likely to remain undeveloped.

D.

## THE PROPOSED REZONING WILL NOT ADVERSELY AFFECT THE EXISTING USE OR USABILITY OF ADJACENT OR NEARBY PROPERTY

See Paragraph II.B above.

E.

## THERE ARE OTHER EXISTING OR CHANGING CONDITIONS AFFECTING THE USE AND DEVELOPMENT OF THE PROPERTY

The area in which the Subject Property is located has lagged change and growth compared to other areas of DeKalb County. Many of the surrounding homes and multifamily were developed over 40 years ago, with few exceptions of newer housing being introduced into the area. The newer developments, including Brighton Village and the Collection at East Lake, are a mix of attached townhomes and smaller lot single family detached in RSM districts. The change in demand is due to the preferences for modern young professionals that want to live in proximity to urban centers (e.g. downtown Atlanta and Decatur), and do not want the maintenance issues associated with traditional single family detached and their larger yards. The Proposed Development seeks to fill this demand by introducing upscale townhome residences.

F.

## THE ZONING PROPOSAL WILL NOT ADVERSELY AFFECT HISTORIC BUILDINGS, SITES, DISTRICTS OR ARCHAEOLOGICAL RESOURCES

The Applicant knows of no historic buildings, sites, districts, or archaeological resources either on the Subject Property or located in the immediate vicinity that would suffer adverse impacts from the zoning requested.

# THE REQUESTED REZONING WILL NOT RESULT IN A USE WHICH WILL OR COULD CAUSE EXCESSIVE OR BURDENSOME USE OF EXISTING STREETS, TRANSPORTATION FACILITIES, UTILITIES, OR SCHOOLS

The Proposed Development will not significantly impact existing transportation facilities. The Applicant used the Institute of Traffic Engineers (ITE) Trip Generation Manual (Ninth Edition) to calculate vehicle trips for Residential Condominium/Townhomes (ITE 230). According to ITE, the 102 townhome units are expected to generate approximately 592.62 trips during a weekday, ±44.88 trips during a weekday a.m. peak hour, and ±53.04 trips during a weekday p.m. peak hour. The proposed trips, however are not anticipated to negatively affect adjacent roadways. Proposed Development has direct access to Fayetteville Road, which is classified as a Collector per the DeKalb County Recommended Functional Classification Map. In addition, it is a short distance from I-20, which provides quick access to regional travel. These types of roads are intended to carry a large volume of traffic and are anticipated to easily accommodate the small number of trips from the Proposed Development. Moreover, these trips will be mitigated by the close access to mass transit. The project is served by MARTA Bus Route 74, which has two bus stops within 450 feet of the Subject Property.

Any school children living in the development will attend header Ronald E. McNair Discovery Learning Academy (Elementary), Ronald E. McNair Middle School, and Ronald E. McNair High School. All three schools are under capacity according to DeKalb County Schools' current enrolment & capacity data on its website. *See DeKalb County School District Operations website* at https://www.dekalbschoolsga.org/operations/planning/ (last visited August 30, 2022). Regardless, townhome development typically does not attract families with school-

age children, particularly when compared to traditional single family detached subdivision. As a result, the proposed townhomes are not anticipated to have any negative impact on local schools.

As for utilities, the Subject Property has access to water and sewer.

## IV. NOTICE OF CONSTITUTIONAL CHALLENGE TO UNDERLYING ZONING AND PRESERVATION OF CONSTITUTIONAL RIGHTS

The Applicant respectfully submits that the existing zoning on the Subject Property is unconstitutional and that a refusal to approve the proposed rezoning, or any attempt to rezone the Subject Property to an intervening classification, would be unlawful, arbitrary, capricious, irrational and a manifest abuse of discretion, all in violation of the Fifth Amendment and Fourteenth Amendment of the Constitution of the United States, and Article I, Section I, Paragraph I and Article I, Section III, Paragraph I of the Constitution of the State of Georgia.

A refusal to approve the proposed rezoning, or any attempt to rezone the Subject Property to an intervening classification, would discriminate unfairly between the owner of the Subject Property and other property owners similarly situated, in violation of the Fifth Amendment and Fourteenth Amendment of the Constitution of the United States, and Article I, Section I, Paragraph II of the Constitution of the State of Georgia.

A refusal to approve the proposed rezoning, or any attempt to rezone the Subject Property to an intervening classification, would amount to a taking of property, in violation of the Fifth Amendment and Fourteenth Amendment of the Constitution of the United States, and Article I, Section I, Paragraph I and Article I, Section III, Paragraph I of the Constitution of the State of Georgia.

A refusal to approve the proposed rezoning, or any attempt to rezone the Subject Property to an intervening classification, would be unjustified from a fact-based standpoint and instead would result only from constituent opposition, which would be an unlawful delegation of authority in violation of Article IX, Section II, Paragraph IV of the Constitution of the State of Georgia.

A refusal to approve the proposed rezoning, or any attempt to rezone the Subject Property to an intervening classification, would be invalid inasmuch as the Zoning Ordinance of DeKalb County is unlawful, null and void because its adoption and map adoption/maintenance did not and does not comply with the requirements of its predecessor ordinance and/or the Zoning Procedures Law, O.C.G.A. § 36-66-1, *et seq*.

DeKalb County's Zoning Ordinance lacks adequate standards for the Board of Commissioners to exercise its power to review this Application. Specifically, the "standards and factors" set out in Section 27-7.3.5 are not sufficient to contain the discretion of the Board of Commissioners and to provide the Courts with a reasonable basis for judicial review. Because the stated standards (individually and collectively) are too vague and uncertain to provide reasonable guidance, the Zoning Ordinance is unlawful and violates, among other things, the Fifth Amendment and Fourteenth Amendment of the Constitution of the United States and Article I, Section I, Paragraphs I and II of the Constitution of the State of Georgia.

Any limitation on the time for presentation of the issues before the Board of Commissioners, which has the power to zone and rezone property, is a violation of the guarantees of free speech under the First Amendment of the Constitution of the United States and Article I, Section I, Paragraph V of the Constitution of the State of Georgia. Further, said limitations are in violation of the right to petition and assemble, in violation of the First Amendment of the Constitution of the United States and Article I, Section I, Paragraph IX of the Constitution of Georgia, as well as the due process clauses of the United States and Georgia Constitutions.

The Applicant raises the defenses of lack of standing and failure to exhaust administrative remedies.

#### V. CONCLUSION

For the foregoing reasons, the Applicant respectfully requests that the Rezoning Application at issue be approved. The Applicant also invites and welcomes any comments from Staff or other officials of DeKalb County.

This 1st day of September, 2022.

Respectfully Submitted,

Kathryn M. Zickert Dennis J. Webb, Jr. J. Alexander Brock Attorneys for Applicant

Smith, Gambrell & Russell, LLP 1105 W. Peachtree Street, N.E., Suite 1000 Atlanta, Georgia 30309 404-815-3500

# Legal Description & Survey

#### **LEGAL DESCRIPTION**

ALL THAT CERTAIN PARCEL OF LAND LYING AND BEING IN LAND LOTS 147 & 148 OF THE 15<sup>TH</sup> LAND DISTRICT, DEKALB COUNTY, GEORGIA AND BEING DESCRIBED ON A RETRACEMENT SURVEY DATED AUGUST 30, 2022, PREPARED FOR TOLL BROTHERS, BY MAXWELL-REDDICK AND ASSOCIATES WHICH READS AS FOLLOWS:

BEGINNING AT A ONE HALF INCH REBAR FOUND (1/2" RBF) AT THE INTERSECTION OF THE NORTHWESTERN RIGHT-OF-WAY OF FAYETTEVILLE ROAD, SE (R/W VARIES) AND THE NORTHEASTERN RIGHT-OF-WAY OF GRAHAM CIRCLE (60' R/W); THENCE ALONG THE NORTHEASTERN RIGHT-OF-WAY OF GRAHAM CIRCLE NORTH 53°05'15" WEST A DISTANCE OF 526.08' TO A ONE HALF INCH REBAR FOUND (1/2" RBF), THENCE SOUTH 36°50'09" WEST A DISTANCE OF 60.13' TO A ONE HALF INCH REBAR FOUND/2" RBF); THENCE NORTH 53°07'55" WEST A DISTANCE OF 71.42' TO A ONE HALF INCH REBAR FOUND (1/2" RBF) ON THE EASTERN RIGHT-OF-WAY OF INTERSTATE NO. 20; THENCE ALONG THE EASTERN RIGHT-OF-WAY OF INTERSTATE NO. 20 THE FOLLOWING COURSES AND DISTANCES:

NORTH 03°07'13" WEST A DISTANCE OF 158.08' TO A RIGHT-OF-WAY MONUMENT FOUND (RWMF); NORTH 08°56'31" EAST A DISTANCE OF 296.92' TO A POINT;

SOUTH 76°45'51" EAST A DISTANCE OF 17.05' TO A RIGHT-OF-WAY MONUMENT FOUND (RWMF);

NORTH 12°13'51" EAST A DISTANCE OF 102.23' TO A POINT;

NORTH 33°43'12" EAST A DISTANCE OF 109.15' TO A POINT;

NORTH 10°15'45" WEST A DISTANCE OF 104.28' TO A POINT;

NORTH 01°44'18" EAST A DISTANCE OF 81.42' TO A POINT;

NORTH 12°16′12″ EAST A DISTANCE OF 250.78′ TO A ONE HALF INCH REBAR FOUND (1/2″ RBF) ON THE EASTERN RIGHT-OF-WAY OF INTERSTATE NO. 20;

THENCE LEAVING THE RIGHT-OF-WAY OF INTERSTATE NO. 20 NORTH 89°09'22" EAST A DISTANCE OF 433.41' TO A POINT IN THE CENTERLINE OF SUGAR CREEK; THENCE ALONG THE CENTERLINE OF SUGAR CREEK WHICH MEANDERS ALONG A TRAVERSE LINE OF SOUTH 03°49'50" EAST A DISTANCE OF 687.86' TO A POINT; THENCE ALONG THE CENTERLINE OF SUGAR CREEK WHICH MEANDERS ALONG A TRAVERSE LINE OF SOUTH 52°22'08" EAST A DISTANCE OF 252.91' TO A POINT ON THE NORTHWESTERN RIGHT-OF-WAY OF FAYETTEVILLE ROAD SE;

THENCE ALONG THE NORTHWESTERN RIGHT-OF-WAY OF FAYETTEVILLE ROAD SE THE FOLLOWING COURSES AND DISTANCES:

SOUTH 41°15′07" EAST A DISTANCE OF 71.09′ TO A RIGHT-OF-WAY MONUMENT FOUND RWMF); SOUTH 48°29′36" EAST A DISTANCE OF 29.61′ TO A BENT REBAR FOUND (BRBF); SOUTH 35°23′23" WEST COUNTERCLOCKWISE ALONG THE ARC OF A CURVE (ARC = 278.44′, RADIUS = 1687.36′) WHICH SUBTENDS A CHORD OF 278.13′ TO A RIGHT-OF-WAY MONUMENT FOUND (RWMF); SOUTH 31°14′26" WEST A DISTANCE OF 67.69′ TO A POINT;

#### SOUTH 59°13'58" EAST A DISTANCE OF 15.00' TO A POINT;

SOUTH 36°26′12″ WEST CLOCKWISE ALONG THE ARC OF A CURVE (ARC=221.63′, RADIUS = 1028.36′) WHICH SUBTENDS A CHORD OF 221.21′ TO A ONE HALF INCH REBAR FOUND (1/2″ RBF) WHICH IS THE POINT OF BEGINNING.

#### SAID PARCEL BOUND AS FOLLOWS:

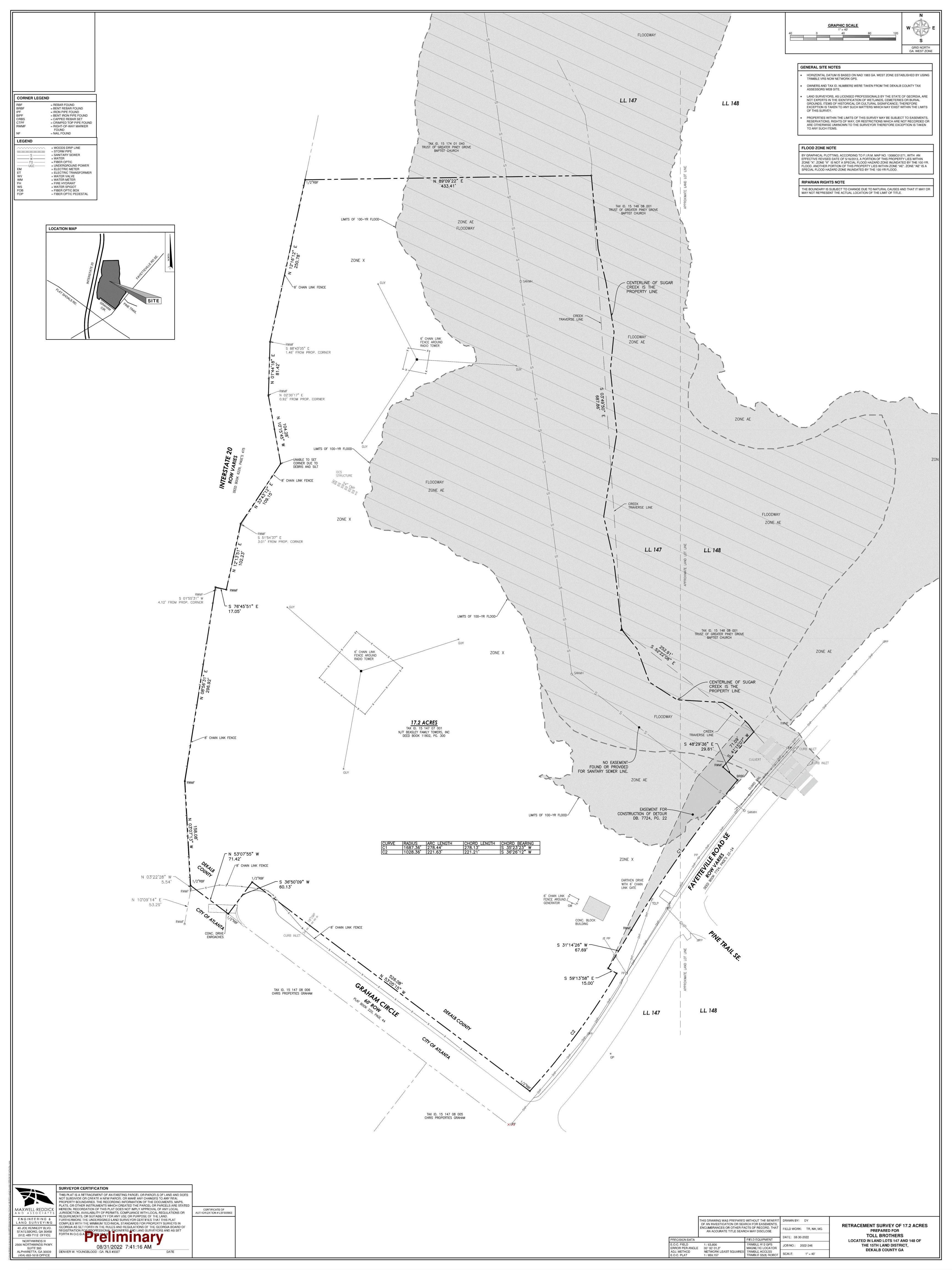
NORTH BY LANDS OF THE TRUST OF GREATER PINEY GROVE BAPTIST CHURCH.

EAST BY LANDS OF THE TRUST OF GREATER PINEY GROVE BAPTIST CHURCH.

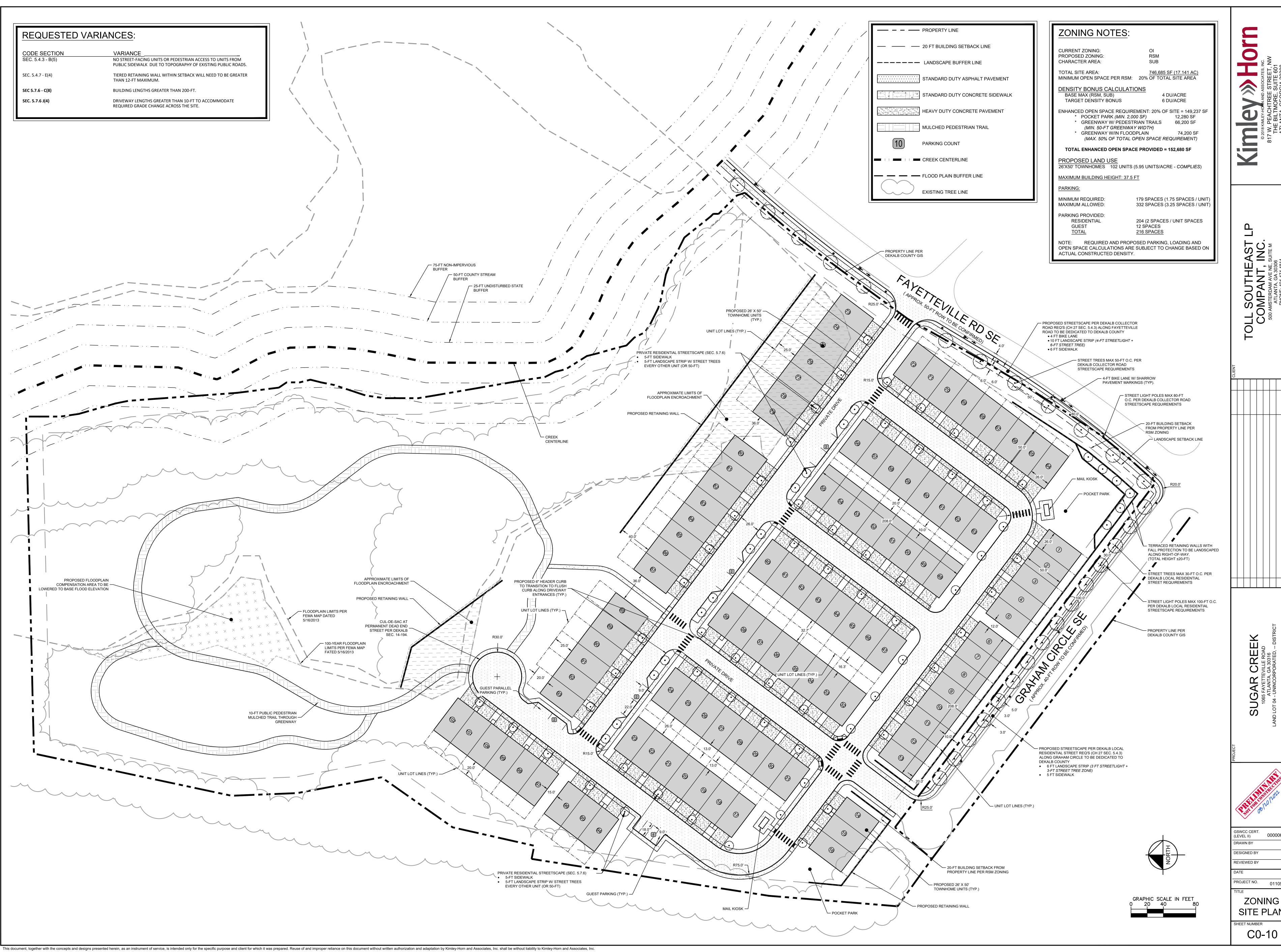
SOUTHEAST BY THE NORTHWESTERN RIGHT-OF-WAY OF FAYETTEVILLE ROAD, SE.

NORTHWEST BY THE NORTHEAST RIGHT-OF- WAY OF GRAHAM CIRCLE.

WEST BY THE EASTERN RIGHT-OF-WAY OF INTERSTATE NO. 20.

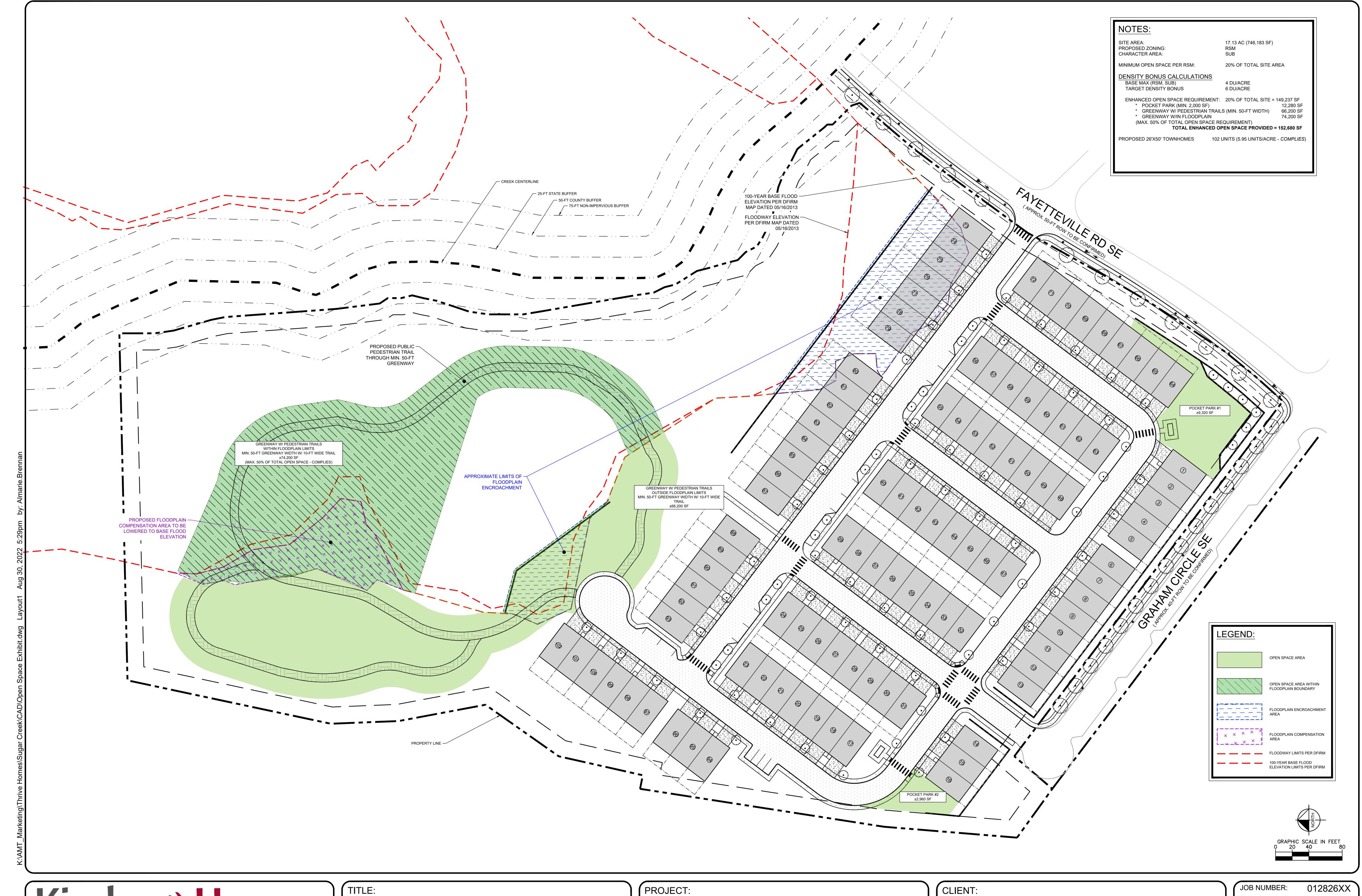


## Site Plan, Open Space Plan, and Tree Impact Plan



011058036

ZONING SITE PLAN





PHONE: (404) 419-8700 I www.kimley-horn.com

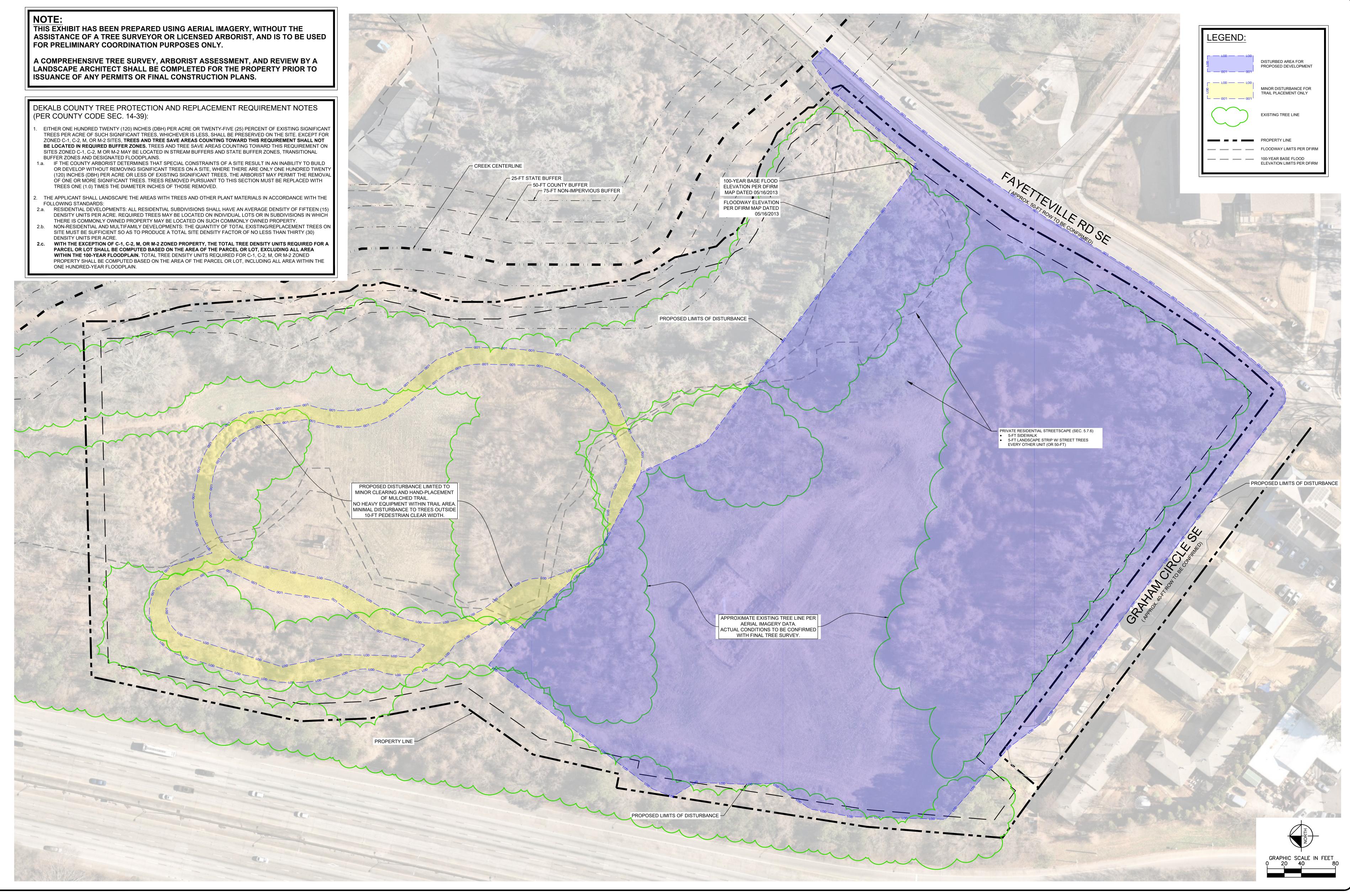
DENSITY BONUS & OPEN

SPACE EXHIBIT

TOLL SUGAR CREEK

TOLL SOUTHEAST LP COMPANY INC.

DATE: SHEET:	8/30/2022 <b>(HIBIT A</b>
SCALE:	1" = 40'
JOB NUMBER:	012826XX





817 W. PEACHTREE STREET, NW, SUITE 601, ATLANTA, GEORGIA 30308 PHONE: (404) 419-8700 | www.kimley-horn.com PRELIMINARY TREE IMPACT
EXHIBIT - EXISTING
CONDITIONS

PROJECT:

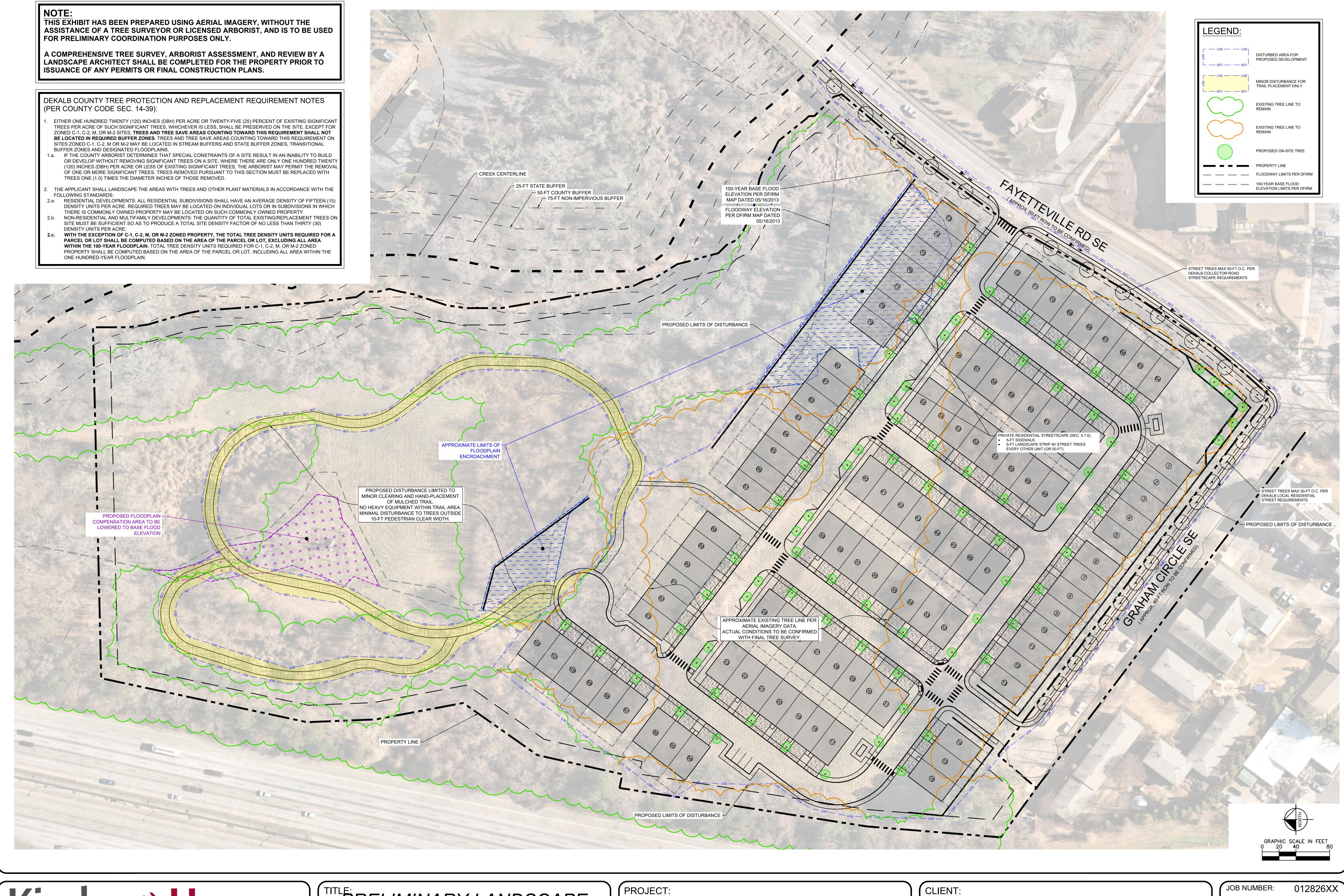
TOLL SUGAR CREEK

TOLL SOUTHEAST LP COMPANY INC.

CLIENT:

EXHIBIT B		
SHEET:		
DATE:	8/31/2022	
SCALE:	1" = 40'	
JOB NUME	BER: 012826XX	

CUMENT, TOGETHER WITH THE CONCEPTS AND DESIGNS PRESENTED HEREIN, AS AN INSTRUMENT OF SERVICE, IS INTENDED ONLY FOR THE SPECIFIC PURPOSE AND CLIENT FOR WHICH IT WAS PREPARED. REUSE OF AND IMPROPER RELIANCE ON THIS DOCUMENT WITHOUT WRITTEN AUTHORIZATION AND ASSOCIATES, INC. SHALL BE WITHOUT LIABILITY TO KIMLEY-HORN AND ASSOCIATES, INC. COPYRIGHT KIMLEY-HORN AND





817 W. PEACHTREE STREET, NW, SUITE 601, ATLANTA, GEORGIA 30308 PHONE: (404) 419-8700 I www.kimley-horn.com

PRELIMINARY LANDSCAPE
EXHIBIT - PROPOSED
CONDITIONS

TOLL SUGAR CREEK

TOLL SOUTHEAST LP COMPANY INC.

SHEET: EXP	HIBIT C
DATE:	8/31/2022
SCALE:	1" = 40'
JOB NUMBER:	012826XX
100.1111110.50	0.400000\(\alpha\)

DOCUMENT, TOGETHER WITH THE CONCEPTS AND DESIGNS PRESENTED HEREIN, AS AN INSTRUMENT OF SERVICE, IS INTENDED ONLY FOR THE SPECIFIC PURPOSE AND CLIENT FOR WHICH IT WAS PREPARED. REUSE OF AND IMPROPER RELIANCE ON THIS DOCUMENT WITHOUT WRITTEN AUTHORIZATION AND ASSOCIATES, INC. COPYRIGHT KIMLEY-HORN AND ASSOCIATES, INC. COPYRIGHT KIMLEY-HORN AND ASSOCIATES, INC. SHALL BE WITHOUT LIABILITY TO KIMLEY-HORN AND ASSOCIATES, INC. COPYRIGHT KIMLEY-HORN AND ASSOCIATES, INC. SHALL BE WITHOUT LIABILITY TO KIMLEY-HORN AND ASSOCIATES, INC. COPYRIGHT KIMLEY-HORN AND ASSOCIATES, INC. SHALL BE WITHOUT LIABILITY TO KIMLEY-HORN AND ASSOCIATES, INC. SHALL BE WITHOUT LIABILI

### Elevations





#### EMAIL OPPOSITION FOR N12-2022-2262 Z-22-1246092

From: Sharon Groves <sdgroves@bellsouth.net>
Sent: Tuesday, November 1, 2022 5:32 PM
Table State of the State

To: Plansustain < plansustain@dekalbcountyga.gov >

Subject: Case N12-2022-2262 Z-22-1246092 15-147-07-001 1065 Fayetteville Rd, Atlanta, GA 30316

SUBJECT: Case N12-2022-2262 Z-22-1246092

15-147-07-001 - 1065 Fayetteville Rd, Atlanta, GA 30316

Dear Mr./Ms.:

The Terry Mill Community Association opposes the townhouse development at 1065 Fayetteville Rd, Atlanta, GA 30316.

We oppose the rezoning and the development of the proposed development for the following reasons:

- 1. The proposed entrance/exit from the townhomes onto Graham Circle (a dead end street) would create a hardship for staff and visitors of Chris Kids, including the meetings of the Terry Mill Community Association. The street is used for parking.
- 2. Traffic. Traffic is already very heavy on Fayetteville Road between Glenwood Avenue and Flat Shoals Road, especially during morning and evening hours. This is because people are commuting to and from work and school buses are carrying children to and from school. Often on Fayetteville Road traffic headed toward Flat Shoals Road is backed up pass Bencal Drive. This also makes it difficult for residents on the side streets to exit onto Fayetteville Road. Cars exiting Graham Circle can have difficulty exiting onto Fayetteville Road during high traffic times, as well.
- 3. The development is too dense. The proposal is for 104 townhomes with two-car garages. That will probably add an additional 200 or more cars. A less dense development is suggested.

Sincerely,

Mrs. Iula Wright, President 404-378-9484 home Terry Mill Community Association 1779 Fayetteville Ct. SE Atlanta, GA 30316

Submitted by Sharon Groves sdgroves@bellsouth.net 770-655-6505 cell



**Board of Directors** 

Julia Houston (Chair)

Jay Bernath (Vice Chair)

Ana Amato (Treasurer)

Cyril Turner (Secretary)

Isys Caffey-Home

**Emily Chambers** 

Lori Chennault

Kathy Colbenson

Lenore Cusick

Dan Diffley

Todd Ellis

April Estes

Deirdra Glover

Bo Keatley

Rob Kight

Michael Lammons

Paula Larson

Marybeth Leamer

Pascal R. Lewis

Maney Mazloom

Terrin McKay Araya Mesfin

Condace Pressley

Sheila Ray

Terry Russell

Maria Smith

Steve Tedder

Rebecca Woods

November 1, 2022

Re:

N12-2022-2262 Z-22-1246092

15-147-07-001

1065 Fayetteville Road Atlanta, GA 30316

Dear Planning Commission,

I am sending this letter to oppose the application by Toll Brothers to re-zone the district to RSM for the construction of 104 single family attached townhomes as currently planned. With each townhome having two cars, an additional 208 cars will be entering and exiting the development each day. This poses a danger to the residents of Summit Trail Apartments who are pedestrians. Summit Trail Apartments is a permanent supportive housing program serving 18 - 24+ year old young adults who are aging out of foster care or who were formerly homeless.

Specifically, we oppose an entrance/exit to the townhome development using Graham Circle which is a short dead-end street. Graham Circle entrance/exit has limited sight distance on Fayetteville Road as cars come over the hill from Flat Shoals Road.

We propose that the one entrance/exit to the development be directly across from Pine Trail which provides excellent sight distance both ways on Fayetteville Road and protects our pedestrian at-risk population.

We have spoken to the applicant's attorney about options which include 1) a <u>permanent restriction</u> of any access to Graham Circle and 2) <u>a reduction of the number of townhomes</u> so that the project requires one entrance/exit only, instead of two.

Thank you for your attention to this really important matter.

Sincerely,

Kathy Colbenson, LMFT President & CEO

ACCREDITED

COUNCIL ON ACCREDITATION
OF SERVICES FOR FAMILIES
AND CHILDREN, INC.