

DeKalb County Department of Planning & Sustainability

330 Ponce De Leon Avenue, Suite 300 Decatur, GA 30030 (404) 371-2155 / plandev@dekalbcountyga.gov

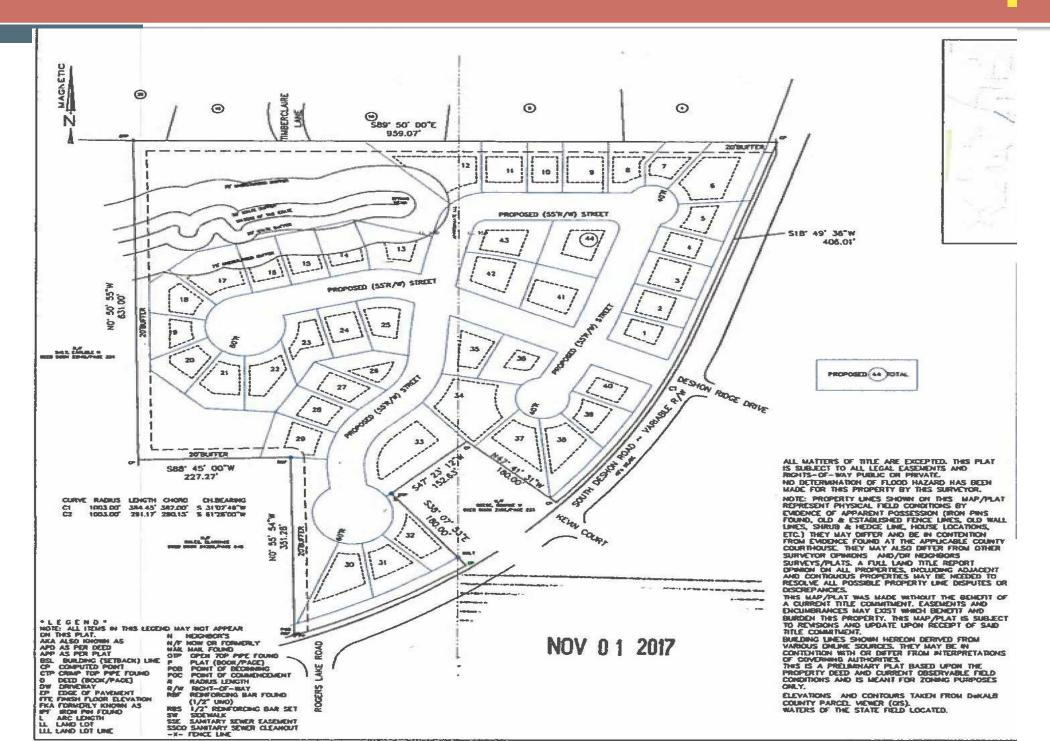
Planning Commission Hearing Date: March 06, 2018, 6:30 P.M. Board of Commissioners Hearing Date: March 27, 2018, 6:30 P.M.

STAFF ANALYSIS

Case No.:	2017-1486/ Z-18-21931		Agenda #: D.3
Location/Address:	The west side of South Road, across from Desh Drive at 1135 South Des Lithonia Georgia.	on Ridge	Commission District: 4 Super District: 7
Parcel ID:	16-130-01-004		
Request:	To rezone property from R-100 (Residential Medium Lot) District to R-60 (Residential Small Lot) District to develop a 44-lot single-family detached residential subdivision.		
Property Owners:	Leada Abushawareb		
Applicant/Agent:	Gail Mooney		
Acreage:	13.66 Acres		
Existing Land Use:	Undeveloped		
Surrounding Properties:	Single-Family Detached Residences & Subdivisions		
Adjacent & Surrounding Zoning:	North, South, West & East: R-100 (Residential Medium Lot) District		
Comprehensive Plan:	Suburban (SUB)	Consisten	t X
Proposed Building Square Feet : Minimum 1,200 square feet per lot		Existing	Building Square Feet: N/A
Proposed Lot Coverage: Lots shall not exceed 35%		Existing	Lot Coverage: N/A

Z-18-21931

Site Plan



D.3

Z-18-21931

Site Elevations





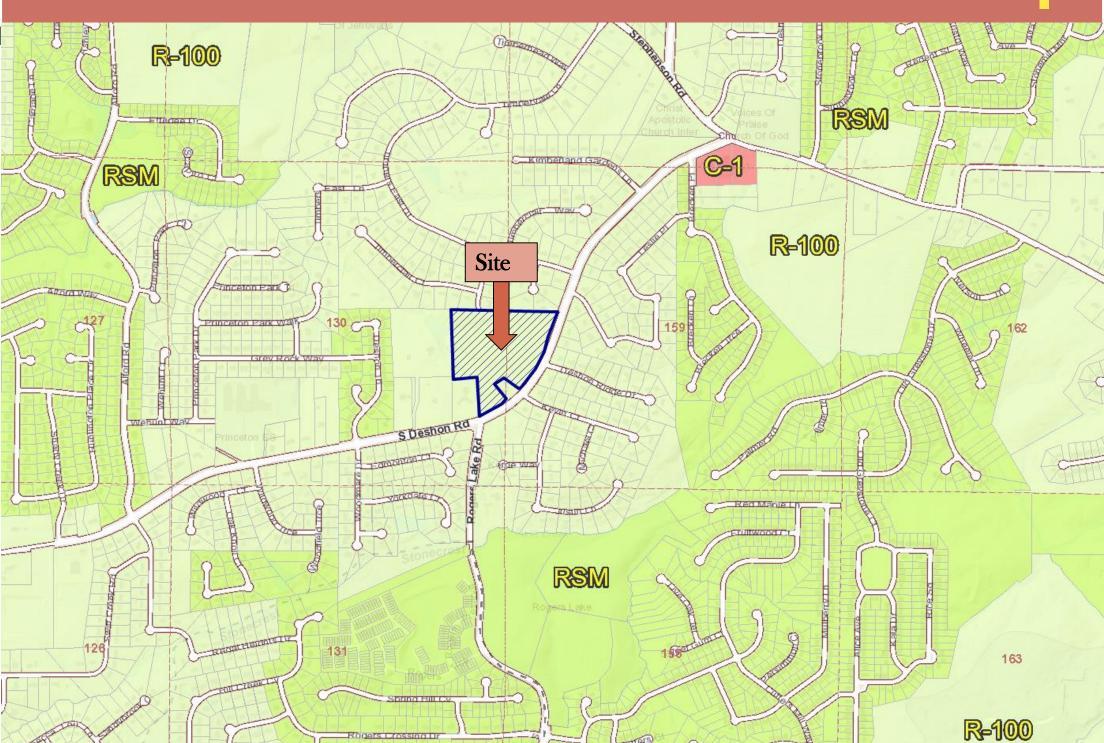






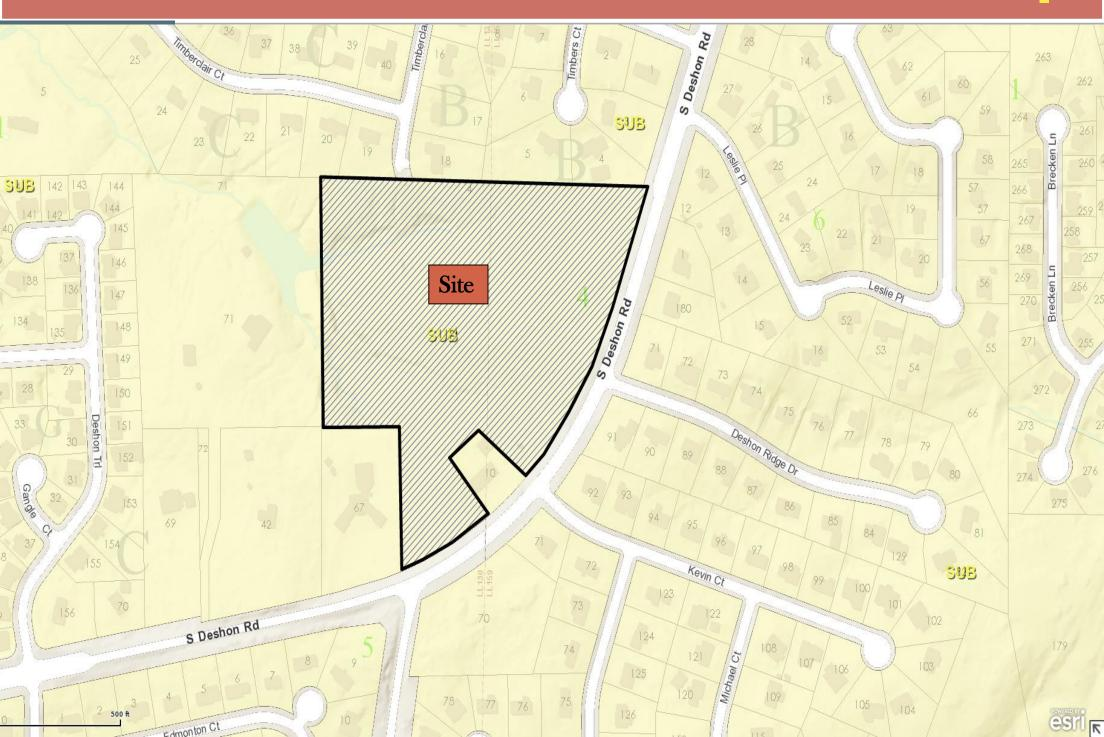
Z-18-21931

Zoning Map



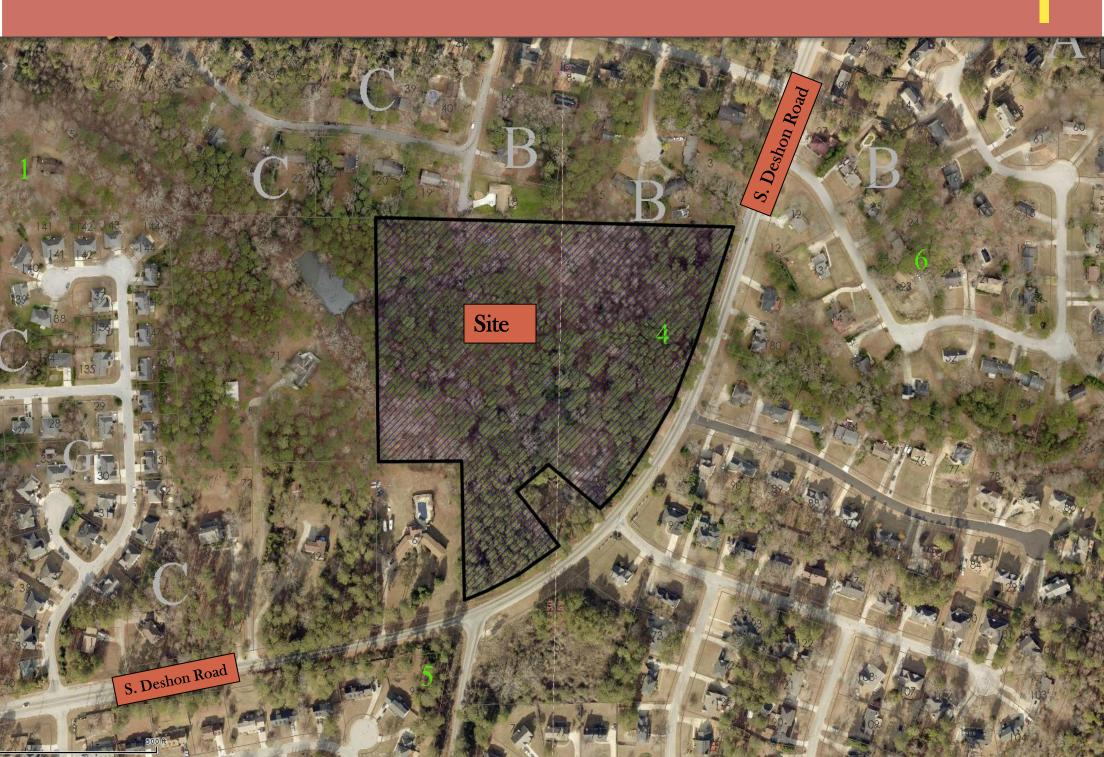
Z-18-21931

Future Land Use Map Suburban



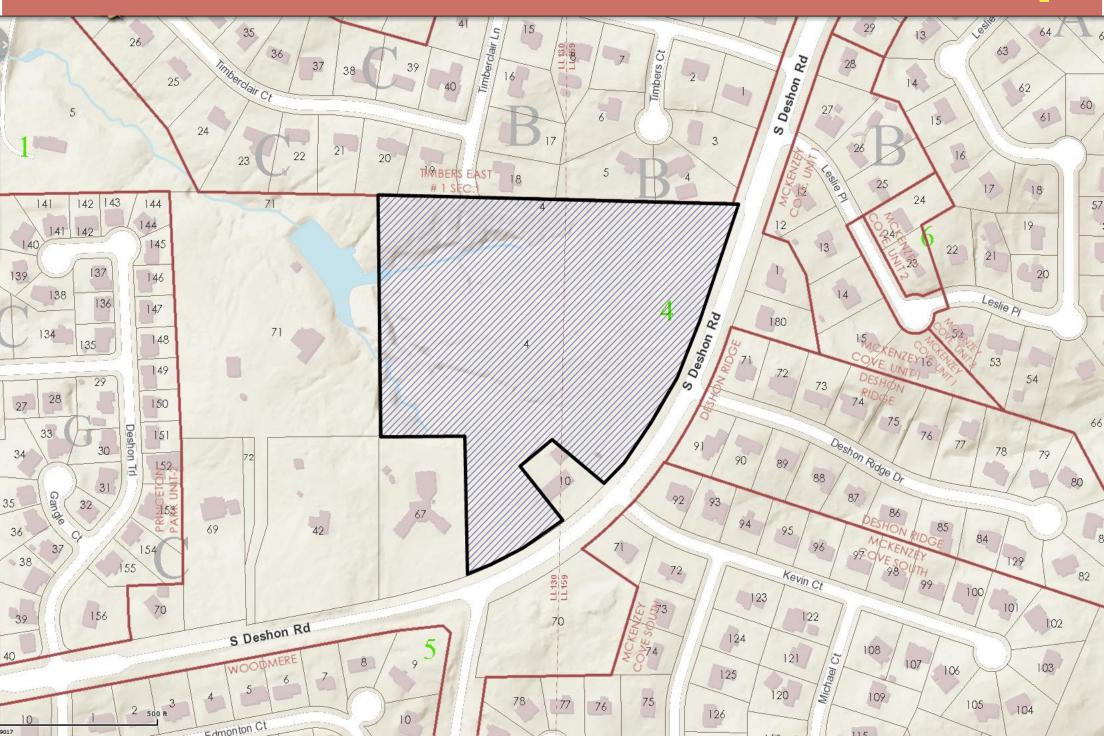
Z-18-21931

Aerial



Z-18-21931

Surrounding Subdivisions Map



D.3





