

#### Mercer University Trail Study

Public Meeting #4 – September 12, 2024









# Welcome

### Agenda

- 1. Welcome
- 2. Planning Process
- 3. Summary of Feedback to Date
- 4. Proposed Trail Segments
- 5. Next Steps

#### Introductions

Caleb Wittenmyer, RPCA Greenspace Manager

Chuck O. Ellis, RPCA Director

Commissioner Robert Patrick - District 1

### Meeting Purpose

- Review the final report and recommendations of the Mercer University Trail Study
- Share next steps

## Using Chat and Asking Questions

- Please use the Q&A icon located at the bottom of the screen to ask questions
- Questions will be answered at the end of the presentation, not during.





## Goals of the Trail Study

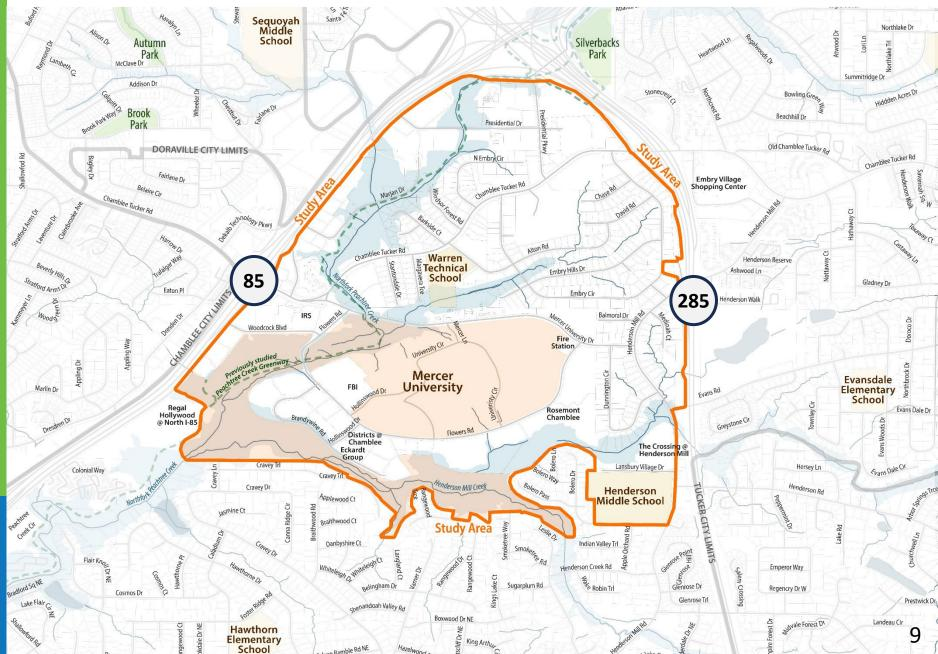
#### **Goals of Study**

- Work with the community to propose a trail centered around Mercer University
- Reconnect neighborhoods separated by interstates
- Enable non-car travel to key destinations and to regional trail network

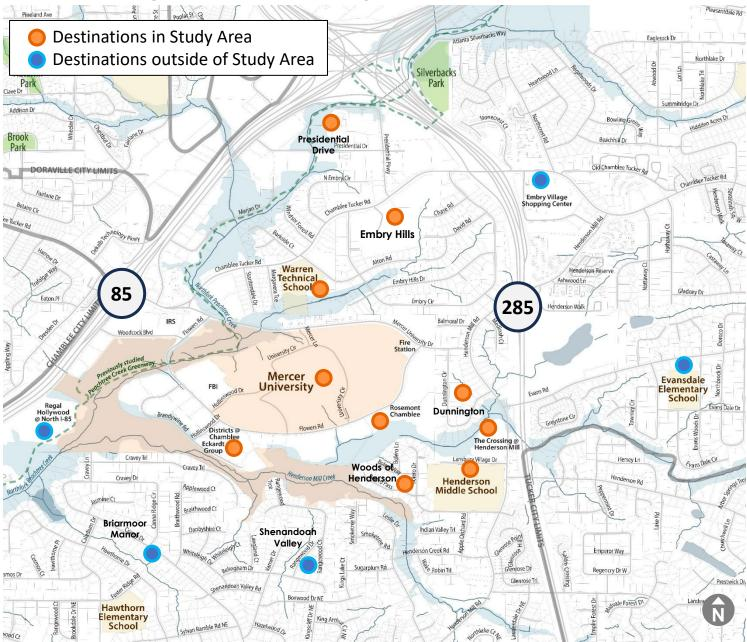
#### **Desired Outcomes**

- Provide neighbors access to the unique ecological areas of Mercer's campus.
- Enhance physical, mental, and social health through outdoor recreation
- Empower people with mobility challenges to enjoy the benefits of trails and natural areas
- Educate residents, workers, and students of all ages about their environment
- Identify and address the privacy and security of residents who live near trails

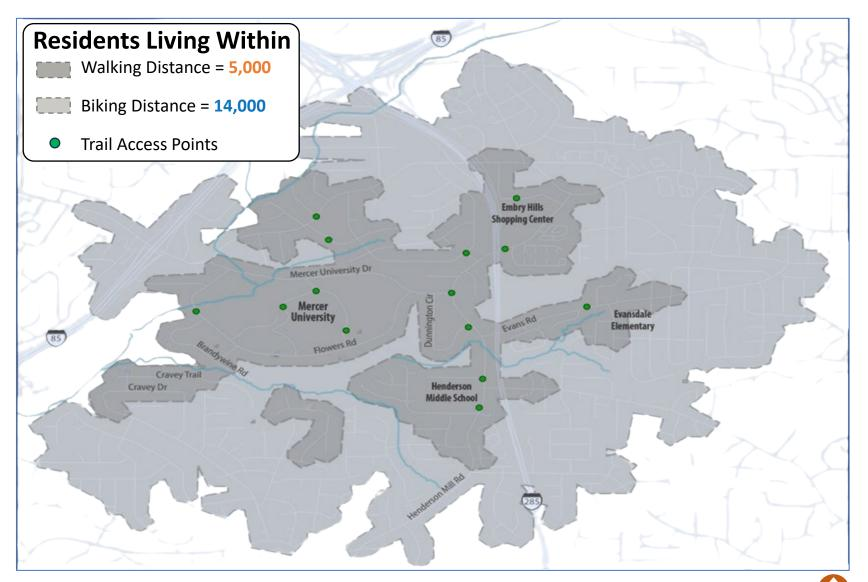
#### Mercer University Trail Study



#### Trail Study Area - Key Destinations



## How Many Could Access Proposed Trails?



#### Mercer Urban Forest and Trails





## Feedback Channels

- Public information open house (Meeting #1: Aug. 24, 2023)
  - Information boards
  - Online survey
- Public presentation (Meeting #2: Sept. 27, 2023)
  - Question cards and comment cards from the meeting



#### Email Questions

- Emails sent to DeKalb County (Commissioner, RPCA)
- Emails to working group members
- Public presentation (Meeting #3: Nov. 2, 2023)
  - Mailers to promote presentation
  - Feedback through pigeonhole
  - Verbal Q&A



## Summary of Feedback

#### Benefits of proposed trail

- Nature access
- Place to safely walk, bike or run
- Get around without driving

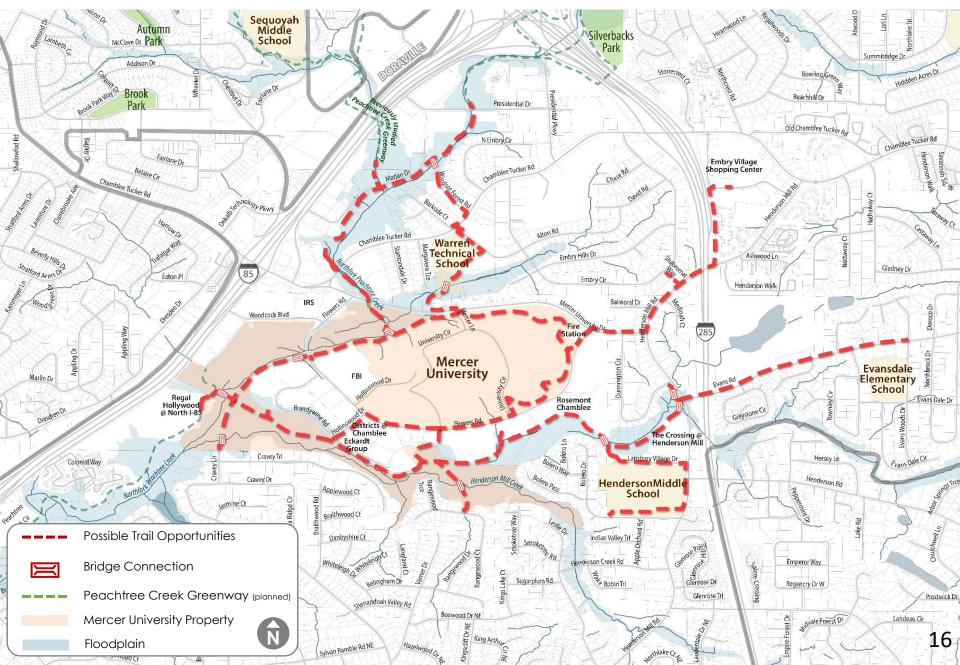
"We love the idea of having trails connected to our neighborhood. Having safe and accessible trails with a natural setting is a huge perk for everyone. Thank you for considering our area."

#### Concerns about proposed trail

- Increased crime
- Loss of privacy
- Damage to environment
- Benefit to community

"Do not want this - does not need to be in our neighborhood - more people - no!"

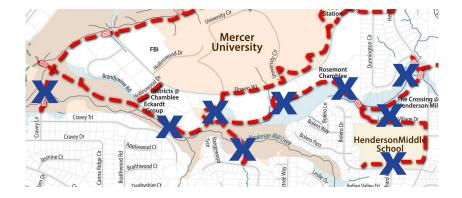
### Original Trail Opportunities in/near Study Area



## Responses to Concerns

Following the third round of public engagement DeKalb RPCA have determined the following changes in the trail.

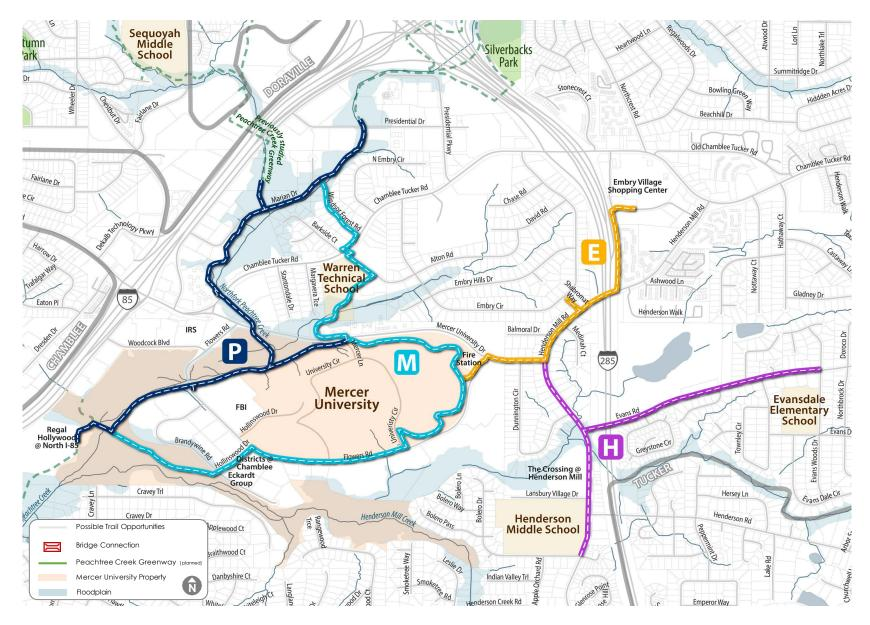
- 1. Cravey Trail Spur Removed
- 2. Henderson Mill Creek Trail east of Hollinswood Drive and Rangewood Trail Spur Removed
- 3. A Flowers Road and Henderson Mill Road sidepath were added to make the trail connection from PCG to Henderson Middle School.

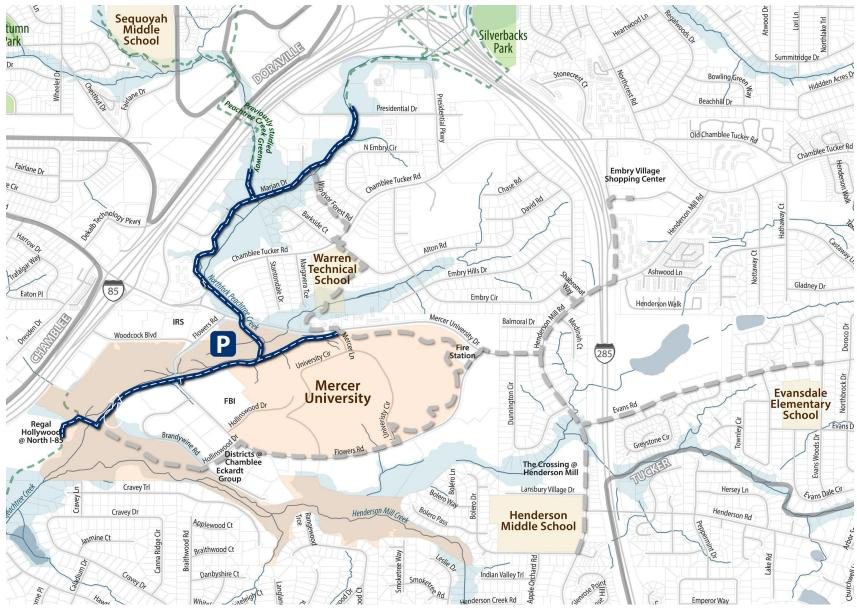




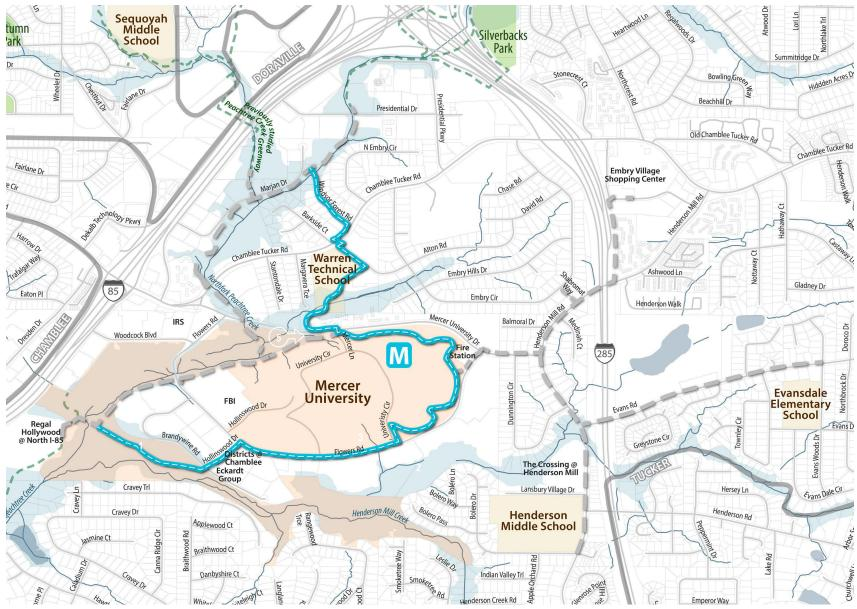


#### **Trail Opportunity Segments**

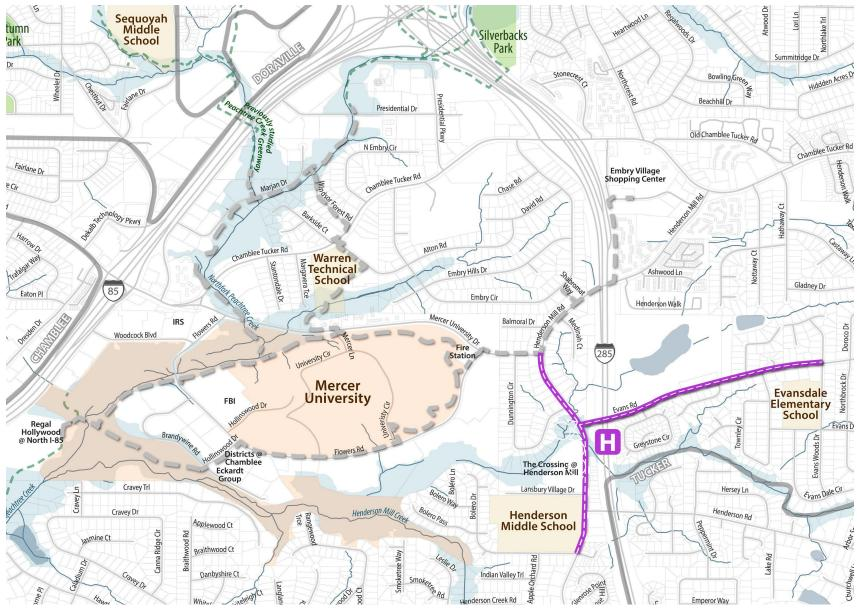




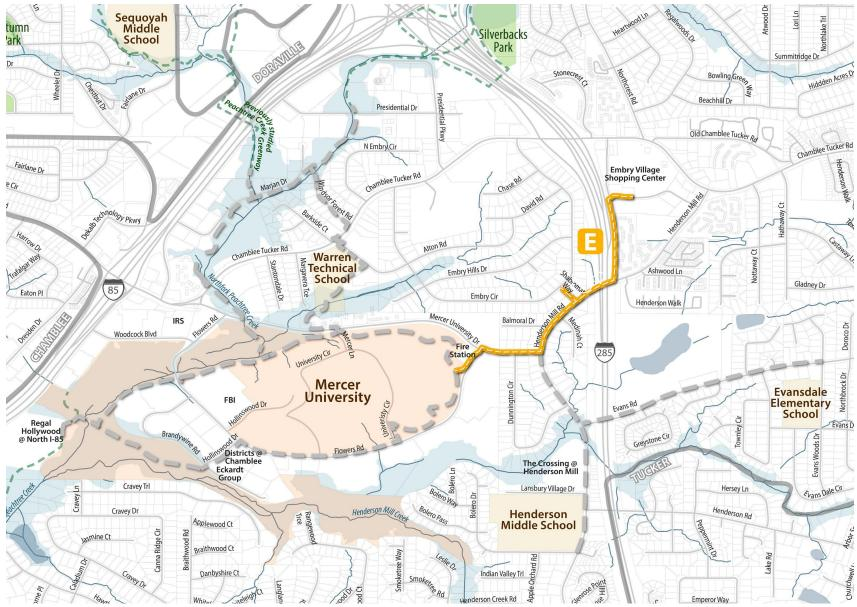
Merver University trail opportunity Segment P (number keys relate to photos on previous page)



Merver University trail opportunity Segment M (number keys relate to photos on previous pages)



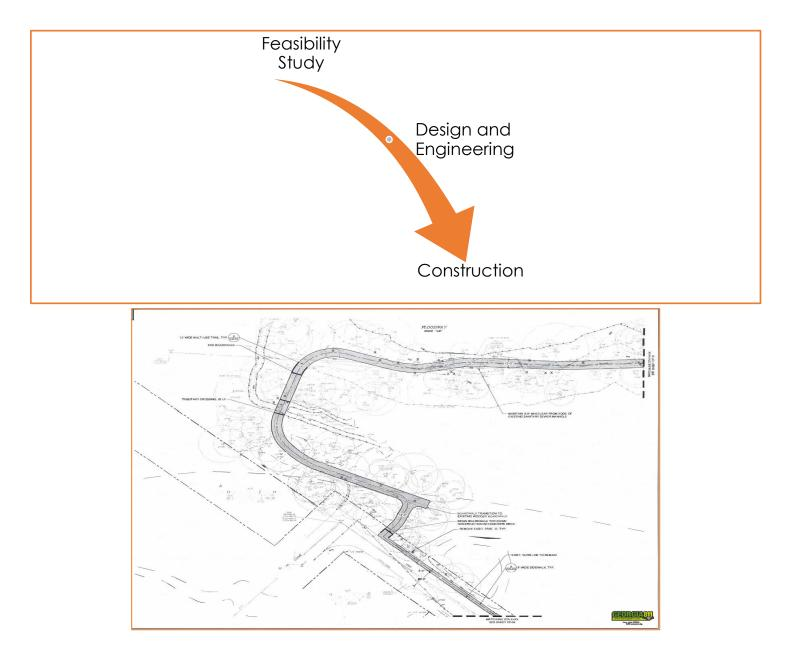
Merver University trail opportunity Segment H (number keys relate to photos on previous pages)



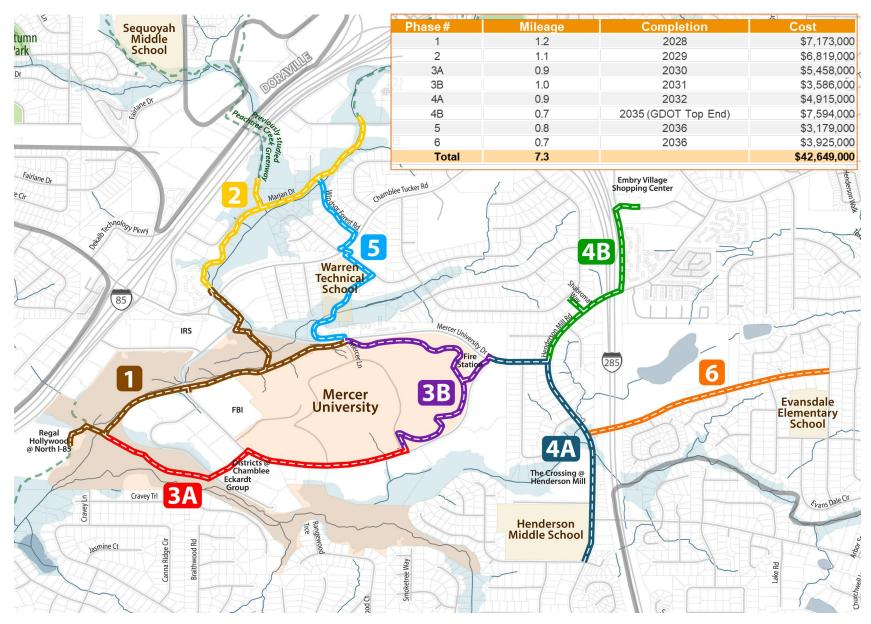
Merver University trail opportunity Segment E (number keys relate to photos on previous page)



#### Phasing and Process



#### **Recommended Construction Phasing**



#### Next Steps

- Present Final Trail Study for County Adoption
- Seek funding for Design and Engineering



Please provide additional questions in the Q&A section of the webinar. Questions will be read aloud and answered.







#### Please send any additional feedback about the Mercer Trail Study to

tmattox@dekalbcountyga.gov

Subject = Mercer Trail Study