DeKalb County

DeKalb County Department of Planning & Sustainability

330 Ponce De Leon Avenue, Suite 500 Decatur, GA 30030

(404) 371-2155 / plandev@dekalbcountyga.gov

Planning Commission Hearing Date: July 9, 2019, 6:30 P.M. Board of Commissioners Hearing Date: July 23, 2019, 6:30 P.M.

STAFF ANALYSIS

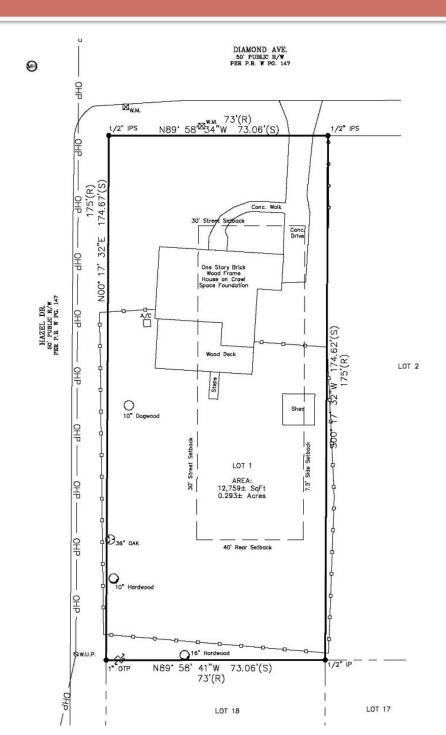
Case No.:	Z-19-1243243	Agenda	#: N. 2
Location/Address:	1357 Diamond Avenue	Commi :	ssion District: 3 Super District:
Parcel ID(s):	15-143-10-001		
Request:	Rezone property from R-75 (Residential Medium Lot-75) to R-60 (Residential Small Lot-60) to allow the property to be split into two lots.		
Property Owner(s):	Hunter Carson		
Applicant/Agent:	Hunter Carson		
Acreage:	.29 acres (12,759 square feet)		
Existing Land Use:	Single-Family Residential		
Surrounding Properties:	To the north, northeast, east, southeast, south, southwest, west, and northwest: single-family residential.		
Adjacent Zoning:	North: R-75 South: R-75 East: R-75 West: R-75 Northeast: R-75 Northwest: R-75 Southeast: R-75 Southwest: R-75		
Comprehensive Plan:	TN (Traditional Neighborhood)	X Consiste	nt Inconsistent
Proposed Density: 6.89 units per acre		Existing Density: 3.44 units per acre	
Proposed Units: two lots suitable for two single-family units		Existing Units: One	
Proposed Lot Coverage: building footprint not known at this time.		Existing Lot Covers	age: (estimated) 10%

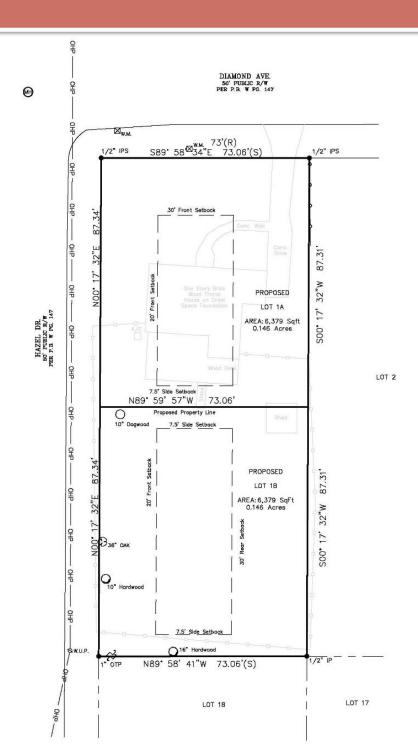


DEPARTMENT OF PLANNING & SUSTAINABILITY

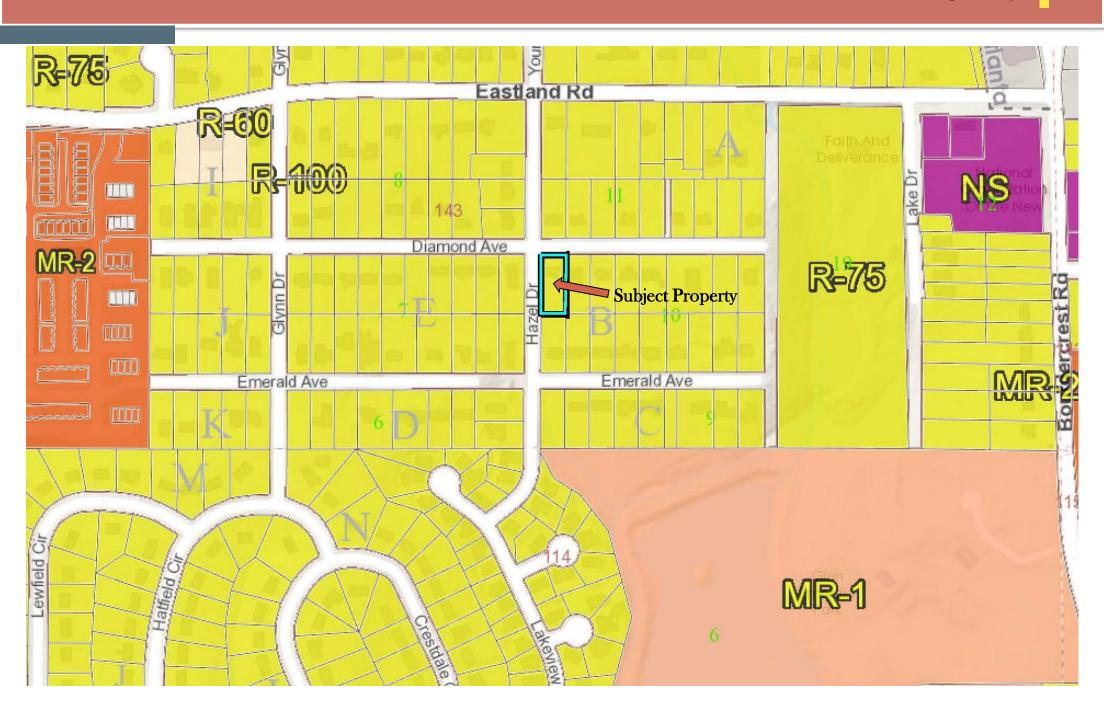
Rezoning Application to Amend the Official Zoning Map of DeKalb County, Georgia				
Date Received: APR 1 0 2019 Application No: Z-19-1243243 BY:				
Applicant Name: Hunter Carson				
E-Mail Address: hunter bearson@gmail.com				
Applicant Mailing Address: 1357 Dinmond Ave Atlanta, GA 30316				
Applicant Phone: 706-847-7662 Fax:				
Owner(s) Name: Huntu Carson If more than one owner, attach as Exhibit 'A'				
Owners Mailing Address: 1357 Dinmmd Ave Atlanta, GA 30316				
Owners Daytime Phone: 706-847-7667				
Address of Subject Property: 1357				
Parcel ID# 15 - 143 - 10 - 001				
Acreages 3 Commission District 3				
Present Zoning District R-75 Proposed Zoning District P-60				
Present Land Use Designation: 5 F K Huvsc				
Proposed Land Use Designation: Lezone to split lot				
(For Office Use) Z/CZ NO				
Filing Fee				

Survey (existing conditions)

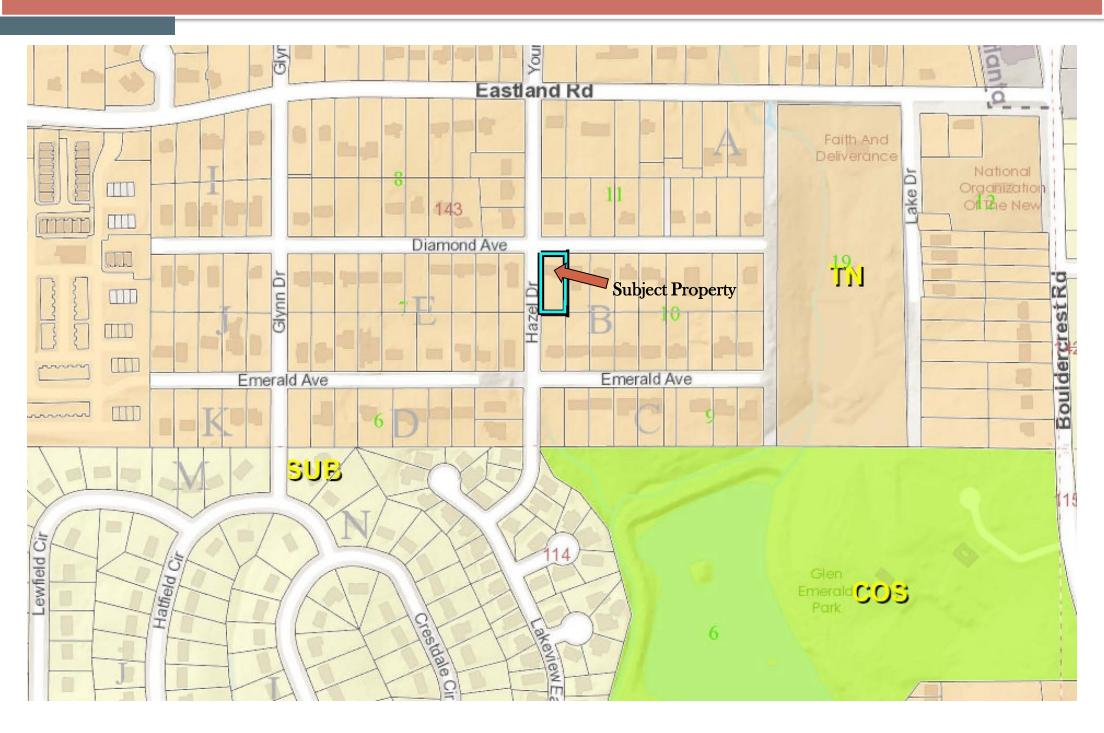




Zoning Map




Land Use Map



N. 2 Z-19-1243243 Aerial View



Site Photos



(left) view from west

