Long Range Planning NEWS

December 2021



DeKalb County
Planning and Sustainability Department
Andrew Baker, AICP, Director

Planning During a Pandemic

During the past year, our transition to a hybrid schedule of 50% in the office and 50% working from home. Long Range has continued to produce at high levels, while keeping everyone safe. Initial teleworking allowed us to provide services in a more efficient way, through the use of technology and using tools and strategies implemented during the pandemic:

- Remote Servicing Page (<u>Click HERE</u>)
- Who to Call Matrix (Click HERE for Planning)
- Microsoft Teams for Meetings & Collaboration
- Microsoft Planner for Managing Projects
- SharePoint and OneDrive for File Storage
- Zoom and Teams for External Customer Meetings



Sylvia Smith
Planning Manager
Long Range Planning
sasmith@dekalbcountyga.gov

INSIDE THIS ISSUE

Accomplishments

New Employees

Memorial Drive

5-Year Comp Plan Update

Sustainability

Glenwood Columbia Plan

Business Registry

Community Action Group

Workforce Housing

Neighborhood Community

101 Project

2050 Unified Plan

Planning News

NEW RANGERS ON BOARD



James Burge!

James has been with the Long Range Planning team for approximately six months as our GIS Specialist. He comes to us as a graduate from Georgia Tech.

His experiences includes using webbased GIS services, updating tax parcel data, and improving data base systems.

As a GIS Specialist with Long Range, he will be primarily responsible for preparing maps for case studies, the Annual Development Report, Commission District Profiles, and special planning projects and reports.

Brianna McCloud!

Brianna is a Planner with the Long Range Planning team. She is a graduate of Prairie View A&M and the University of North Texas (Dallas).

Her experiences includes analyzing geographic relationships among varying types of data using GIS. Prepares various documents (e.g., case write-ups, proposals, docket material, notices, and advertisements for public hearings, updating tax parcel data, and improving data base systems.

As a Planner with the Long Range Planning Division, she will be primarily responsible for preparing maps and analysis for case studies, the Annual Development Report, Commission District Profiles, and special projects and reports.



James Burge
GIS Specialist
Phone: 404-371-2734
djburge@dekalbcountyga.gov



Brianna McCloud Planner Phone: 404-308-6932

bmccloud@dekalbcountyga.gov

Planning News

DeKalb Planning and Sustainability 3

Memorial Drive Revitalization Study

The study recommends three overall strategies that will help encourage revitalization on the Memorial Drive Corridor.

Implementation Happening Now!



CHANGE THE PERCEPTION

While there are many notable and positive things happening on the corridor, this section of Memorial Drive has a perception problem. Initiatives and activities need to take place to encourage people to rethink these perceptions and see the corridor in a different light.



CREATE DEMAND

Because it has effectively been 30 years since there was demand for new development on the corridor, public sector initiatives will need to take place that fill in that gap and create demand where there is currently none by the private sector. By leading the way, private sector investment can follow.



ENCOURAGE HEALTHY REDEVELOPMENT

A positive regulatory environment can make it easier for the private sector to invest in the corridor by offsetting the risk associated with redevelopment.





DeKalb County 2035 Comprehensive Plan 5-Year Update



The adoption of DeKalb County 2035
Comprehensive Update is not a full
update. Department of Community
Affairs (DCA)requires an update of
Comprehensive plan every 5-years. The
update highlights the Report of
Accomplishments and Community Work
Program of new projects from all DeKalb
County Departments.



Larry Washington

Planning Administrator
Project Manager for Memorial Plan


Phone: 404-371-2178

lwashington@dekalbcountyga.gov



Planning News

DeKalb Planning and Sustainability 4





DeKalb County is working on a research analysis to look at ways to enhance DeKalb County's Sustainability Initiatives within our government offices, development and communities. Stay tuned for more information.



Laura Kuehl Sustainability Intern Project Manager



Angelo Teachout
Sustainability Coordinator
(Development Services)
(404) 371-2611 (Direct)
(404) 275-3969 (Mobile)
atteachout@dekalbcountyga.gov





Glenwood Columbia Plan

The purpose was to prepare a plan that provides education and a toolkit for the business community, that builds a consensus on how to strengthen economic development in the area. This project sets the following goals:

- Provides a vision for the re-development of this underutilized commercial node in DeKalb County.
- Focused emphasis on community understanding and buy-in for redevelopment through training.
- Strategy for the education of stakeholders in the community.

This effort was completed in February 2021 and will be incorporated in the 2050 Unified Plan effort presently underway. The project site is still live and can be viewed **HERE**



Brian Brewer
Senior Planner (DeKalb Long
Range Planning)
Project Manager for Glenwood
(404) 371-9883 (Direct)
(404) 275-3969 (Mobile)
BNBrewer@dekalbcountyga.gov



Planning News



The DeKalb Business Registry

The DeKalb County Long
Range Planning Department has
established a Business Registry to get
business owners more involved in
decisions affecting their
communities. Once a company
register as a business with DeKalb
County, they become part of the
Business Registry.



Jaeson BellAdministrative Specialist
Project Manager

Community Engagement! Memorial Drive Community Action Group First Event Of 2021.





Commissioner Bradshaw Speaking on the Memorial Drive Corridor Plan.

Commissioner Johnson unveiling the architectural rendering of the community park. 2021



Planning News



The Workforce Housing is to encourage workforce housing units in DeKalb County housing stock. DeKalb will identify areas in activity centers that promote the concentration of residential spaces and commercial activity, which may serve many communities in order to reduce automobile travel, promote walkability and increase transit usage.

Education and Research

2021 Introductory of Neighborhood Community 101 Project.



The Neighborhood 101 initiative is design to educated unincorporated DeKalb County neighborhoods on community planning.



Laurel Corrao Planner Project Manager



James Burge GIS Specialist Project Manager





Planning News Community Engagement

DeKalb Planning and Sustainability 7





Project Overview

The DeKalb County 2050 Unified Plan will combine two of the County's long-range plans into one: a Comprehensive Transportation Plan that identifies priority transportation projects and policy recommendations and a Comprehensive Land Use Plan that establishes the framework for future growth and development. Transportation and land use investments have a direct impact on one another, so the combined plan will create a more consistent, unified strategy. The combined plan will address arts and culture, housing, health and wellness, public safety, sustainability, retail, and annexation.


The recommendations of this planning process will help DeKalb leadership determine which transportation projects to pursue for both local funding opportunities and state and federal dollars. The Plan will also include recommendations within unincorporated DeKalb activity centers for the types of growth and development that may occur based on new market realities and trends.

2050 Unified Plan

The 2050 Unified Plan kicked off with a series of intercepts at MARTA Stations,
Community Farmers Markets and Exchange Park events to gather input.







Kick Off Meetings



Sylvia Smith
Planning Manager
Project Manager for 2050
Unified Plan
(404) 371-2299 (Direct)
(678) 758-7784 (Mobile)
sasmith@dekalbcountyga.gov

https://dekalb2050unifiedplan.com



Planning News Community Engagement

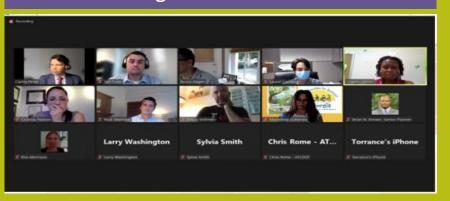
DeKalb Planning and Sustainability 8

Community Engagement



The 2050 Unified Plan team hosted a series of Stakeholders, Focus Groups, Online Surveys, Community Charrettes and Non-English speaking community meetings to gather Land Use, Transportation and Economic Development input from the community to prepare the needs assessment.

Virtual Meetings



Multicultural Fact Sheets

- Fact Sheet in English (PDF, 334 KB)
- Fact Sheet in Spanish (PDF, 334 KB)
- Fact Sheet in Chinese (PDF, 464 KB)
- Fact Sheet in Korean (PDF, 404 KB)
- Fact Sheet in Nepali (PDF, 337 KB)
- Fact Sheet in Burmese (PDF, 3,764 KB)
- Fact Sheet in Hindi (PDF, 1,094 KB)

Ethiopian Community



Hispanic Community





Planning News



2022 Planning Goals

- Annual Development Report
- 2050 Unified Plan Adoption
- Memorial Drive Community Action Group Implementations
- Mercer LCI Application
- Sustainability Implementations







