

conducting run-ups January contribute noise pollution to the surrounding areas. While aircraft are in the air, noise pollution can occur underneath and to the sides of departure and arrival paths.

The primary goal of the **PDK Good Neighbor Program** is to serve as a community-based program with aims to reduce aircraft noise levels in the vicinity of the airport. Since its inception, the program has sought to increase awareness of airport operations and develop airport/community partnerships with the surrounding cities of Chamblee, Doraville, Dunwoody, Brookhaven, North Atlanta (including the Buckhead community), and others. The program is a multifaceted one that uses many approaches to convey information in a succinct manner.

The program strives to reduce overall aircraft noise disturbances by soliciting airport-user involvement. Community and airport participation, learning, and cooperation are the keys to the program's success.

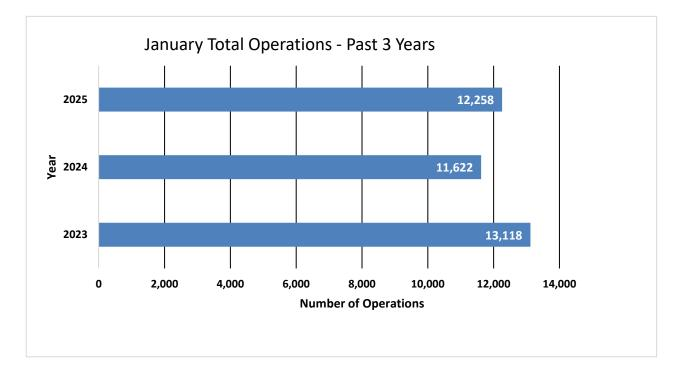
This report provides a monthly summary of airport operations, noise disturbances, and impacts to the surrounding neighborhoods to airport users and the surrounding communities.

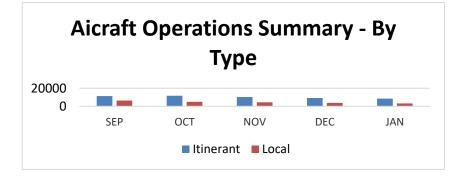
	This Month	This Month, Last Year (January 2025)	% Change from January 2025	5-Year Average for Month
Total Operations	12,258	11,622	5.47%	12,420
Itinerant	8,861	8,528	3.90%	8,691
Local	3,397	3,094	9.79	3,729
Voluntary Curfew Ops	419	255	64.31%	314
Prior Authorization	374	(35) Noise disturbance calls associated with these flights.(14) Voluntary curfew ops were associated with these flights.(141) GLF4 Aircraft		

January 2025 Aircraft Operations:

Prior Authorization	Aircraft certified by the FAA with a max gross take-off weight greater
(Section 6-93 Code)	than 75,000 pounds
Operation	One take-off or landing. Touch-and-go counts as two operations
ltinerant	Non-touch-and-go (regular operations)
Local	Operations within 20 miles of Airport
Voluntary Curfew Ops	Operations that occur between the hours of 11:00 p.m. and 6:00 a.m.

January 2025 Aircraft Operations Summary



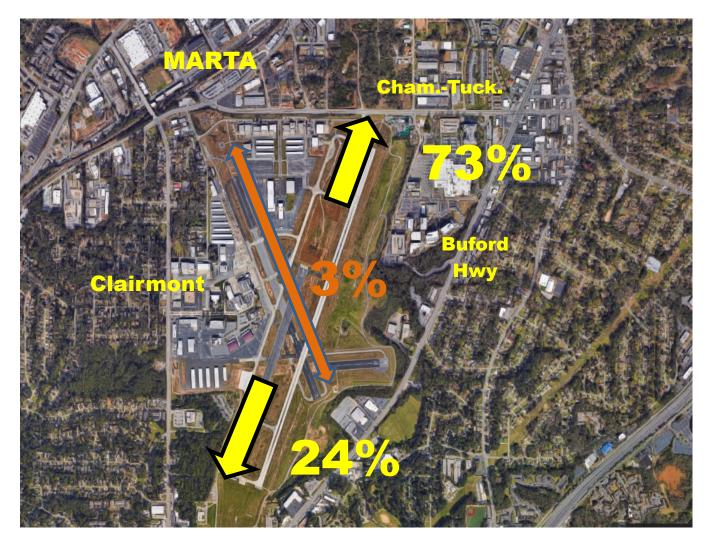


2024 Total Operations	2024 Total Operations as of January 2024	Total 2025 Ops as of January 2025
198,889	11,622	12,285 (5.47%)

	2025 Operations by Month			
	ltinerant	Local	Total Tower- Recorded Operations	Voluntary Curfew
JAN	8,861	3,397	12,258	418
FEB				
MAR				
APR				
MAY				
JUN				
JUL				
AUG				
SEP				
ОСТ				
NOV				
DEC				

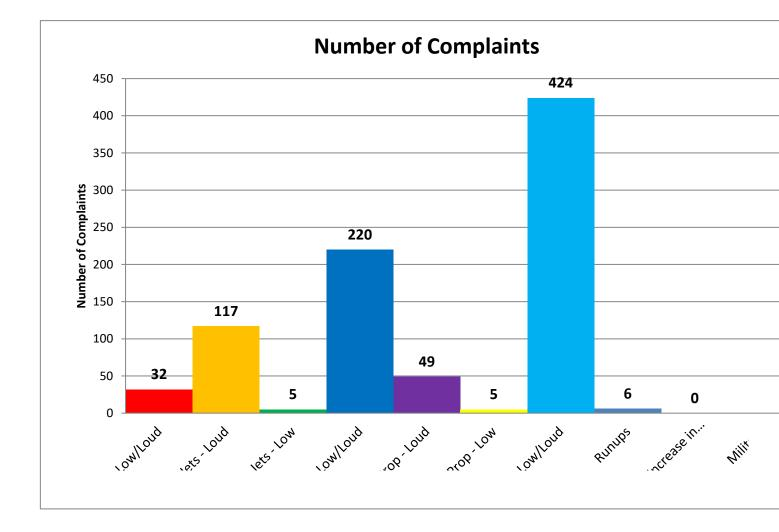
Runway Mode of Operations – January 2025

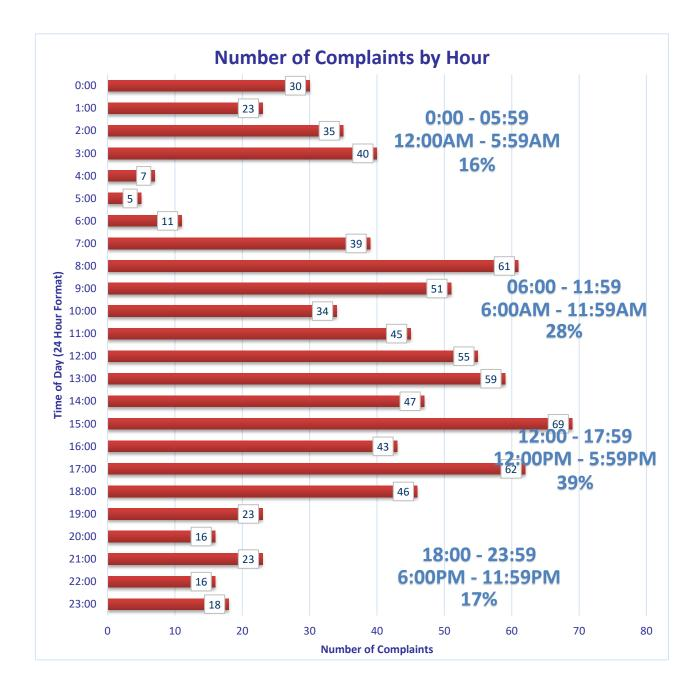
Directional use of runways has a major effect on flight patterns and the areas affected by flight operations. Weather and wind direction generally determines runway selection. When the tower is open, the FAA Air Traffic Control Tower determines the directional use of the runways. When possible, the tower will try to keep operations on a northbound flow (takeoffs and landings *to* the north) for noise abatement.



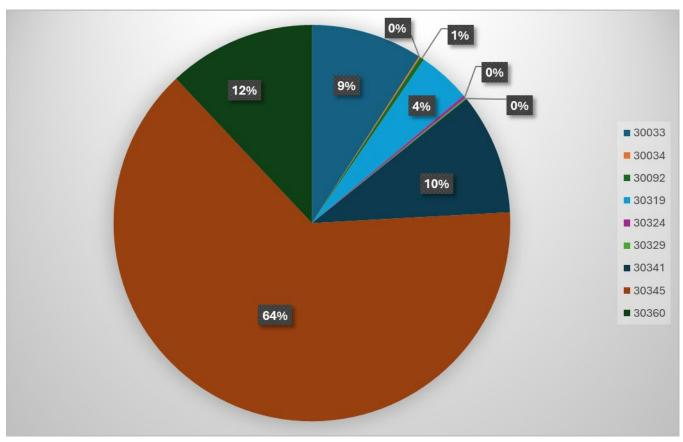
Noise Disturbance Summary

Total complaints for January 2025	Monthly Complaint Average 2025	January 2025 Complaints per Household (minus top two/Households)	January 2025 Complaints per Household All Inclusive
858	858	9.3	33





Zip Code Complaints

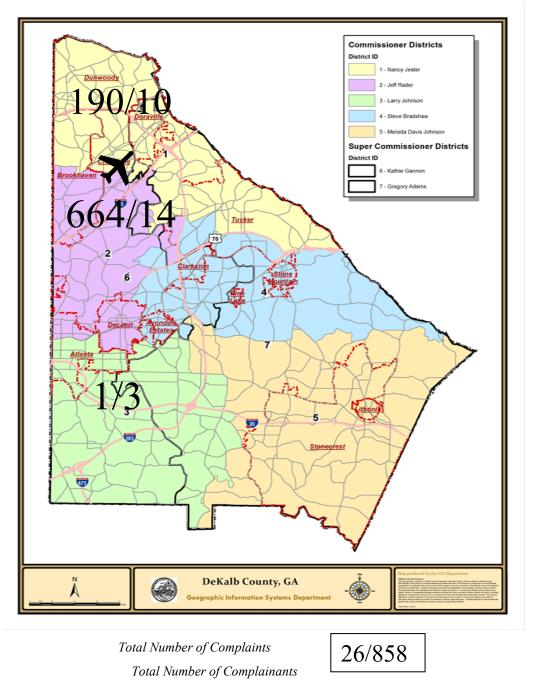


Zip Code Guide			
Zip Code	Community	% of Complaints	
30319	Brookhaven	4%	
30341	Chamblee - North	10%	
30345	Chamblee – South	64%	
30360	Dunwoody	12%	
30033	Decatur	9%	
30092	Peachtree Corners	1%	
30329	Atlanta	<1%	
30324	Atlanta	<1%	
30034	Decatur	<1%	

Complaints by Caller

Name	Address	City	Zip Code	Complaints
Cone	2592 Drew Valley Rd NE	Brookhaven	30319	1
Paskevich	1178 Druid Walk	Decatur	30033	69
Gokce	1955 Fairway Cir NE	Brookhaven	30319	1
Johnson	5200 Peachtree Rd	Atlanta	30341	4
Allen	1501 Woodshire Dr	Decatur	30033	1
Schneeberg	2707 Ashford Rd NE	Brookhaven	30319	2
Claar	1771 Toni Way	Atlanta	30341	1
Anon-1	La Venture Forest	Atlanta	30341	74
Domis	2671 Almshouse Ln NE	Atlanta	30329	1
Bowden	2527 Dering Pl NE	Atlanta	30345	1
Spatafora	5009 Lakeside Dr	Atlanta	30360	2
Welsch	2019 Clairmont Ter NE	Atlanta	30345	534
Baker	1788 Buckhead Valley In NE	Atlanta	30324	2
Lowndes	2416 Dunwoody Hollow Dr	Dunwoody	30360	101
Perry	2841 Leisure Springs Cir	Decatur	30034	1
Townsend	2230 Tanglewood Rd	Decatur	30033	8
Robinson	2586 Warwick Cir NE	Atlanta	30345	2
Dykewicz	2486 Susaleen Ct NE	Atlanta	30345	7
Yates	1895 9th St	Atlanta	30341	2
Bui	5193 Peachtree Blvd	Atlanta	30341	1
Kempter	2431 Skyland Way NE	Brookhaven	30319	31
Fox	2423 Woodacres Rd NE	Atlanta	30345	4
Dengler	1693 Wayland Cir NE	Brookhaven	30319	2
Davidian	1806 Duke Rd	Atlanta	30341	1
Edwards	4201 River Bottom Dr	Peachtree Corners	30092	3
McKay	3222 Clairwood Ter	Atlanta	30341	2

Complaints per Commission District



There were **1** complainant(s) outside of DeKalb County with **3** complaint(s) total. There were **0** complainant(s) with an unknown address with **0** complaint(s) total

Correlation Chart of Noise Complaints to Operations

Chart Legend:

= Complaint + high noise event = Complaint + PDK curfew operation

= Complaint + high noise + PDK curfew operation

The airport correlated 779 (99.2%) out of 858 complaints:

- 740 or 86.2% of the noise complaints were found to be Direct correlations
- 39 or 4.6% were Indirect correlations to operations
- 79 or 9.2% were Not Correlated.
- **Direct** = Linked to a **specific flight operation to/from PDK** over a house/monitor (NOMS or manual correlation).
- Indirect = Not linked to a specific flight operation (take-off thrust, reverse thrust; maintenance runups) OR flight operation not originating or terminating at PDK.
- Not correlated = There was no noise event and/or aircraft track based on either NOMS correlation or manual research.

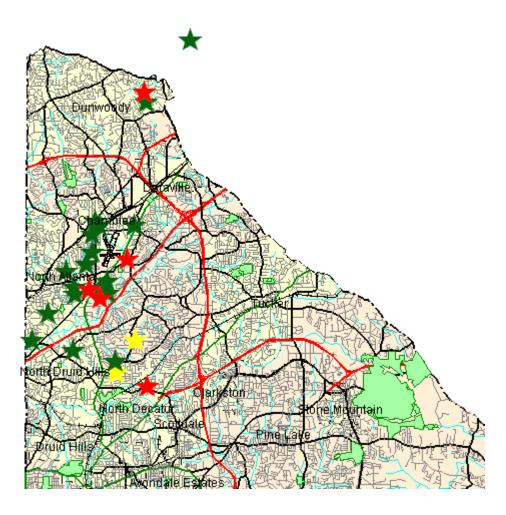
Definitions:

NOMS: Noise and Operations Monitoring System	Op Type: Operation; Approach, Departure, or Overflight	
Name: Name of Complainant		
Offense Start: Date/Time of offense to complainant	Flight ID: Tail number of aircraft or military call sign	
Flight Time: Actual Date/Time of correlated offense	NMS: Noise Monitoring Station	
Rwy: Runway	LMAX: Maximum A-weighted sound level for a given event	

Please contact: *Korey Barnes, Airport Noise and Environmental Analyst*, for more information regarding the PDK Good Neighbor Program at (770) 936-5440 or <u>kbarnes@dekalbcountyga.gov</u>.

PDK maintains a **hotline** that permits residents to report noise concerns by dialing: **(770) 936-5442** or e-mailing: <u>pdknoise@dekalbcountyga.gov</u>

Disturbance Location Pin Map – January 2025






★ 1-5 Complaints☆ 6-10 Complaints 11+ Complaints

Complainants with Complaints Total

(0 Complainant(s) outside of DeKalb County; and 0 unknown)



Noise Terminology

- Decibels (dB) are the unit of measurement on the loudness scale. Decibels that a human can hear are called "A-weighted" or "dBA" on the sound frequency scale.
- The decibel scale is logarithmic, not linear. The smallest detectable change 1 dB; 3 dB for a human is readily detectable; 10 dB seems twice as loud.
- Lmax The maximum A-weighted sound level for a given event the highest level registered on the scale or meter; is not related to the duration for the event.
- DNL A 24-hour time-averaged sound exposure level. It is the noise metric of choice in aircraft sound level measurement. It is also used to define noise contours of equal exposure. All Federal agencies have adopted DNL (LDNA) as the metric for airport noise analysis. (Day Night Level) (Day Night Level A-weighted)
- Leq The steady A-weighted sound level over any specified period. It is used to identify the average sound level over a given period of time.

Voluntary Curfew Operations & Operators Summary/Letter Status

Operations Summary:

The airport identified a total of **418 (100%)** of the 418 operations during the voluntary curfew period (11PM-6AM) during the month of **January 2025**. Of the **418** identified operations, **197 (47.1%)** were classified as **medical transport (e.g., Med-Evac) or other critical flights**. These aircraft are identified in **red bold font** below.

- Out of the *identified* operations, **125 one-time** operations were conducted during this period.
- Out of the *identified* operations, **293 multi-time** operations were conducted during this period, (i.e., sum of all aircraft operations in which an aircraft flew more than once during the voluntary curfew).

Operators Identified / Multi-Use:

193 operators were identified using the airport during the voluntary curfew period (does not include unknown aircraft).

68 operators were identified using the airport during the voluntary curfew period for 2 or more times during the month.

21 multi-use operators were identified as Med-Evac and/or emergency flights.

Complaints received from operations conducted during the voluntary curfew period:

858 complaints were received during January 2025.

158 (18.4%) complaints were received for operations conducted during the voluntary curfew period (**including** those complaints that were found to be non-correlated or indirect).

This Month – January 2025 N#'s (Multi-Use):

48 Aircraft with **2** Operations (N858WK, N6919J, PXG210, N301AZ., N741AM, N156RE, N895CR, N314GT, N623HD, N318DC, N704DA, N325AM, N780GS, N327TW, N240MW, N329GS, N240SH, N133LN, RAX123, N332CA, KFS68, N3337M, N703CA, N16BG, N719AV, N179SF, N75XL, SIS53, N80EA, LXJ469, N858ZK, WUP856, N88UA, GTX502, N971MC. N1EA, PRD71, CYT72, N28VU, N577XW, N296AE, N59FH, N416SF, WUP32, WUP918, WUP891, XLS501, N4840W, XSR361

	<u>1 Aircraft with 5 Operations</u> (N553AE)
9 Aircraft with 3 Operations (OLV915, N165AE, N1065B,	<u>3 Aircraft with 6 Operations (SKQ39)</u>
N332AM, N883AE, PXG691, N306BD, EJA918,	<u>2 Aircraft with 8 Operations (N208LS, N445CH)</u>
TWY2741)	<u>1 Aircraft with 49 Operations (N414CY)</u>
2 Aircraft with 4 Operations (JSL169, N382AM)	<u>1 Aircraft with 72 Operations (SKQ31)</u>

Last Month – December 2024 N#'s (Multi-Use):

<u>40 Aircraft with 2 Operations</u> (N925GW, LBQ783, N72BT, EJA559, N893AU, N332AM, RAX1073, N336AE, N773RC, N362BZ, N179SF, JLG426, N8GU, JTL318 N978TC, N474TT, GTW2, N481AE, N747WL, N500VC, N780GS, JTL409, LBQ825, N560LX, N889MS, N602EE, N895CR, JTL820, EJA749, N63NM, N92CJ, N649AE, FNX930, N650TJ, RAX121, N651WB, LBQ781, N395WJ)

<u>1 Aircraft with 51 Operations (N414CY)</u>

6 Aircraft with 3 Operations (N877PA,N911VU, JLG304,

1 Aircraft with 68 Operations (SKQ31)

N1909M, **N55AE**)

3 Aircraft with 4 Operations (N198LS, N314GT, N329GS)

1 Aircraft with 5 Operations (N63AE)

2 Aircraft with 6 Operations (N800NJ)

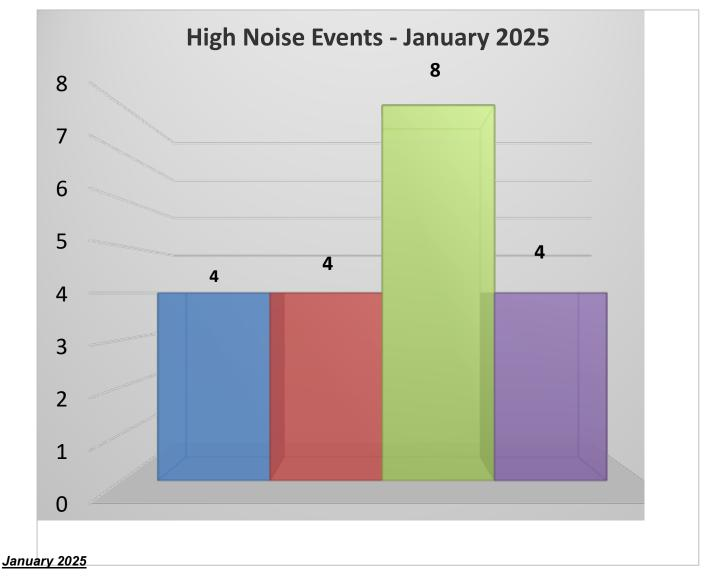
2 Aircraft with 8 Operations (N445CH, PXG691)

1 Aircraft with 9 Operations (N883AE)

A total of **221** advisory letters were sent to aircraft operators flying during the voluntary curfew period in the month of **January** who were not identified as Med-Evac and/or other emergency flights.

High Noise Event Threshold

The high noise event threshold was developed to work with pilots in methods and techniques that could reduce aircraft noise levels in and around PDK and its residential areas. Noise Monitoring Station (NMS) 1 is located in a commercial district and is set at **96 dBA Lmax** or greater. All other monitors, NMS2, 3, & 4 are located in residential areas and are set at **87 dBA Lmax** or greater. A Total of **20** advisory letters were sent out this month for aircraft identified as Exceeding PDK's high noise event threshold.



1 Aircraft with **4** High Noise Event (N165AE)

December 2024

<u>*4* Aircraft with 2 High Noise Event (N385GP,N631JM, N70DT, N724EH)</u>

Comments/Concerns?

Please visit <u>www.pdkairport.org</u> for airport information. You January also contact the airport about noise concerns at <u>pdknoise@dekalbcountyga.gov</u> or call the noise hotline at (770) 936-5442.