DeKalb County

DeKalb County Department of Planning & Sustainability

330 Ponce De Leon Avenue, Suite 500 Decatur, GA 30030

(404) 371-2155 / plandev@dekalbcountyga.gov

Michael Thurmond Chief Executive Officer Planning Commission Hearing Date: May 05, 2020, 6:30 P.M Board of Commissioners Hearing Date: May 26, 2020, 6:30 P.M.

STAFF ANALYSIS

Case No.: Z-20-1243836 **Agenda #:** N.4

Location/Address: 4159, 4179, 4183, 4187, 4195, Commission District: 04 Super District: 06

4203, 4213 Memorial Drive

Parcel ID: 15-230-01-010, 15-230-01-028, 15-230-01-034, 15-230-01-008, 15-230-01-007, 15-

230-01-006, 15-230-01-005

Request: To rezone seven properties from O-I (Office Institutional) District and HR-3 (High

Density Residential – 3) District to HR-3 (High Density Residential -3) District to allow

448-unit multifamily development at a proposed density of 40 units per acre.

Property Owner(s): 4151 Memorial LLC, Michelle Robinson, William Ritchie, Kensington Station LLC

Applicant/Agent: AHS Residential

Acreage: 11 acres

Existing Land Use: Office buildings, wooded land

Surrounding Properties: To the north of the subject properties is wooded land, to the south is Avondale

Alliance Church, to the west across Memorial Drive is a parking lot and Shell gas

station and to the east is multifamily apartments.

Adjacent Zoning: North: O-I South: R-75 East: MR-2 West: C-1 and R-75

Comprehensive Plan: Regional Activity Center (RC)

Consistent Inconsistent

Proposed Density: 40 units/acre

Proposed Square Ft.: 650 SF per unit (minimum)

Existing Units/Square Feet: N/A

Proposed Lot Coverage: 79%

Existing Lot Coverage: N/A

Prepared 4/1/2020 by: MCW Page 1 Z-20-1243836/N.4

PC 05-05-2020

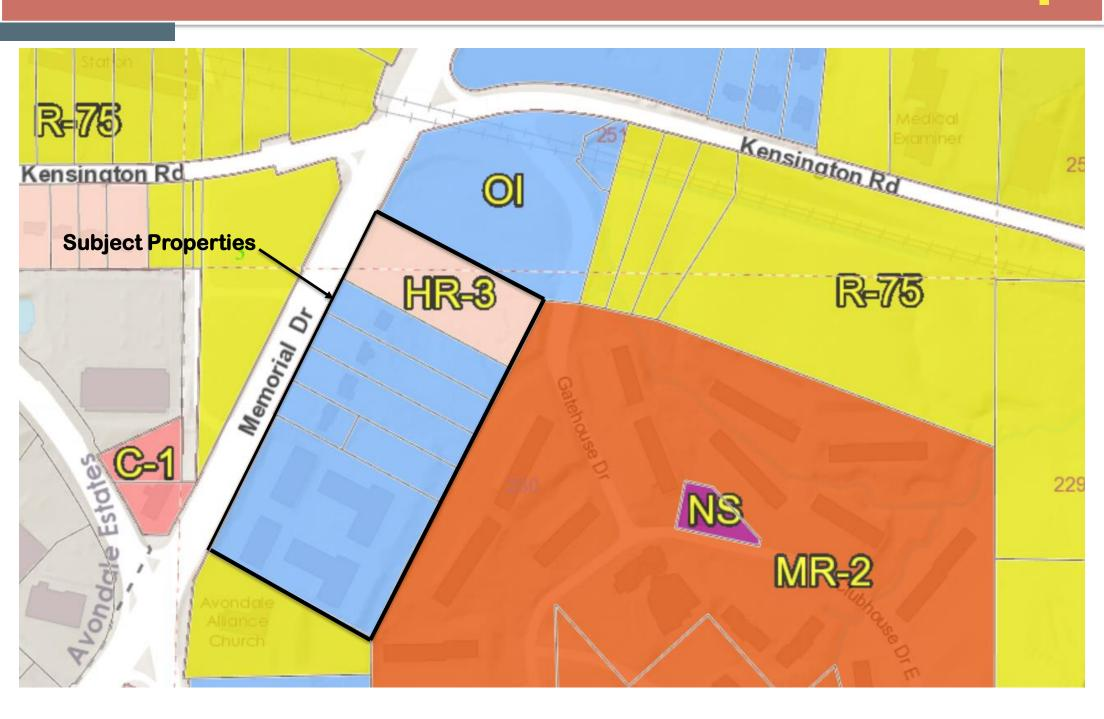


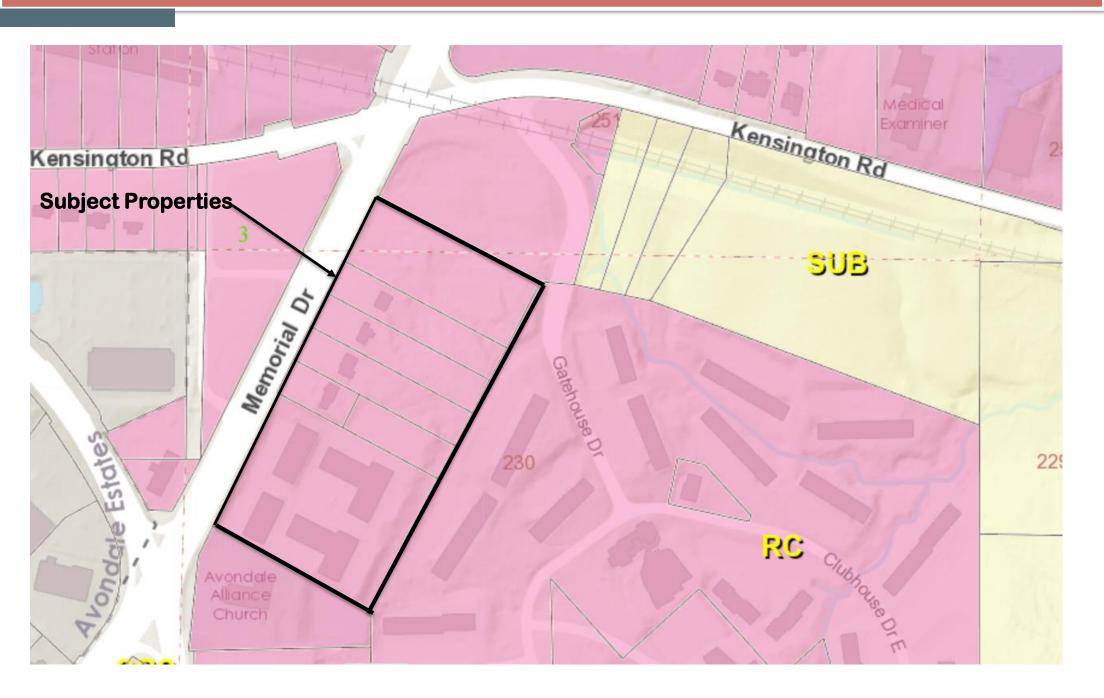
404.371.2155 (o) 404.371.4556 (f) DeKalbCountyGa.gov Clark Harrison Building 330 W. Ponce de Leon Ave Decatur, GA 30030

DEPARTMENT OF PLANNING & SUSTAINABILITY

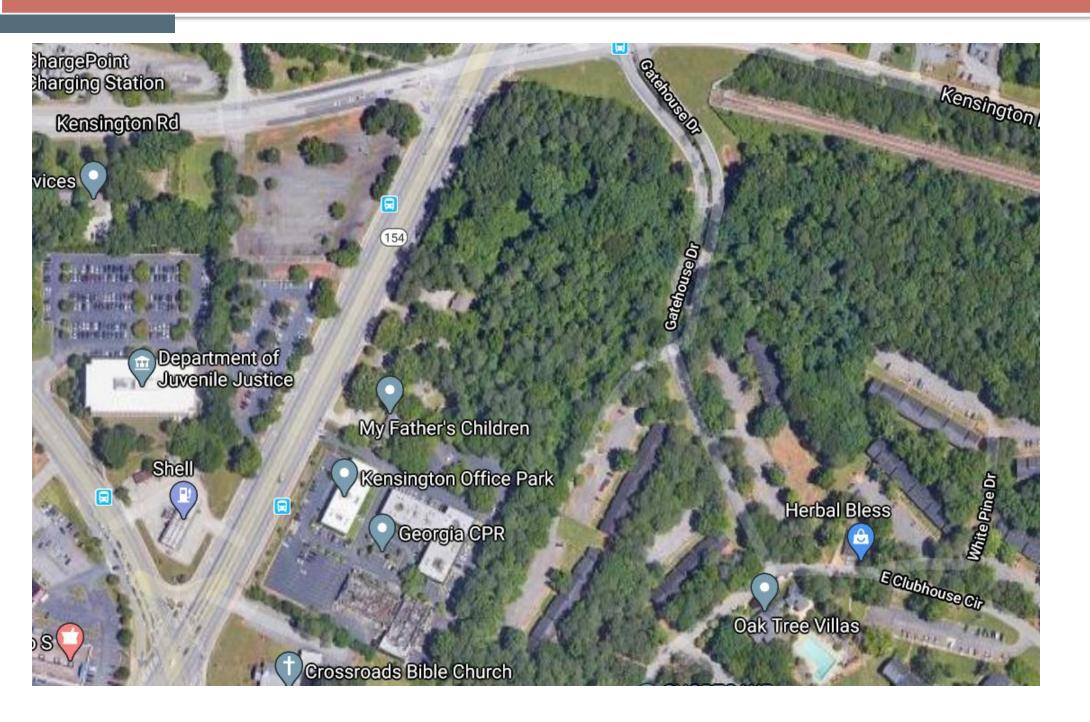
Rezoning Application to Amend the Official Zoning Map of DeKalb County, Georgia

Date Received:	
Applicant Name: AHS Residential (Contact: Juan G. Fernandez / Engineer Contact: Kimley Horn - Alexapplicant E-Mail Address:igf@ahsresidential.com (Engineer E-Mail: alex.hensley@kimley-horn.com)	
Applicant Mailing Address: 12895 SW 132nd Street, Suite 202	
Miami, FL 33186	
Applicant Daytime Phone: 786-701-8729 Fax: 305-255-5589 [Engineer Phone: 770-545-6107]	
Owner Name: See Exhibit A Attached If more than one owner, attach list of owners. Owner Mailing Address: See Exhibit A Attached	
Owner Daytime Phone: See Exhibit A Attached	
Address of Subject Property: 4159, 4179, 4183, 4187, 4195, 4203 & 4213 Memorial Drive Decatur, GA 30032	
Parcel ID#:15 230 01 010, 15 230 01 028, 15 230 01 034, 15 230 01 008, 15 230 01 007, 15 230 01 006 & 1	5 230 01 005
Acreage:11.25 (all seven parcels) Commission District:4 & 6	
Present Zoning District(s): OI & HR3 (Zoning Condition CZ-18-22285)	
Proposed Zoning District: HR3	
Present Land Use Designation: RC (Regional Center)	
Proposed Land Use Designation (if applicable): N/A	






Ariel Map / Existing Conditions



N. 4 Z-20-1243836 Site Photos



View from Memorial Drive

