

DeKalb County Department of Planning & Sustainability

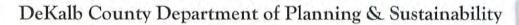
330 Ponce De Leon Avenue, Suite 300 Decatur, GA 30030 (404) 371-2155 / www.dekalbcountyga.gov/planning

Michael ThurmondPlanning Commission Hearing Date: September 01, 2020Chief Executive OfficerBoard of Commissioners Hearing Date: September 24, 2020

STAFF ANALYSIS

Case No.:	Z-20-1244113	Agenda #: N.6			
Location/Address:	The property is located along the north side of Pleasant Hill Way at 8400 Pleasant Hill Way, Lithonia, GA.	Commission District: 5 Super District: 7			
Parcel ID:	16-252-02-002				
Request:	To rezone properties from R-85 (Residential Medium Lot) District to RNC (Neighborhood Conservation) District to develop 36 single-family detached residences at a density of 4.21 units per acre.				
Property Owner/Agent:	Mountainprize, Inc. & RaceTrac Petroleum, Inc.				
Applicant/Agent:	D.R. Horton-Crown, LLC – c/o Battle Law P.C.				
Acreage:	8.548 Acres				
Existing Land Use:	Pleasant Hill Park				
Surrounding Properties Adjacent Zoning:	South and West: Single-Family Detached Residences North and East: Undeveloped				
Comprehensive Plan:	Conservation Open Space (COS)	XConsistentInconsistent			

Proposed Building Sq. Ft.: N/A	Existing Building Sq. Footage: None. Pleasant Hill Park
Proposed Lot Coverage: 35% Per Lot	Existing Lot Coverage: N/A





Michael L. Thurmond Chief Executive Officer Andrew A. Baker, AICP Director



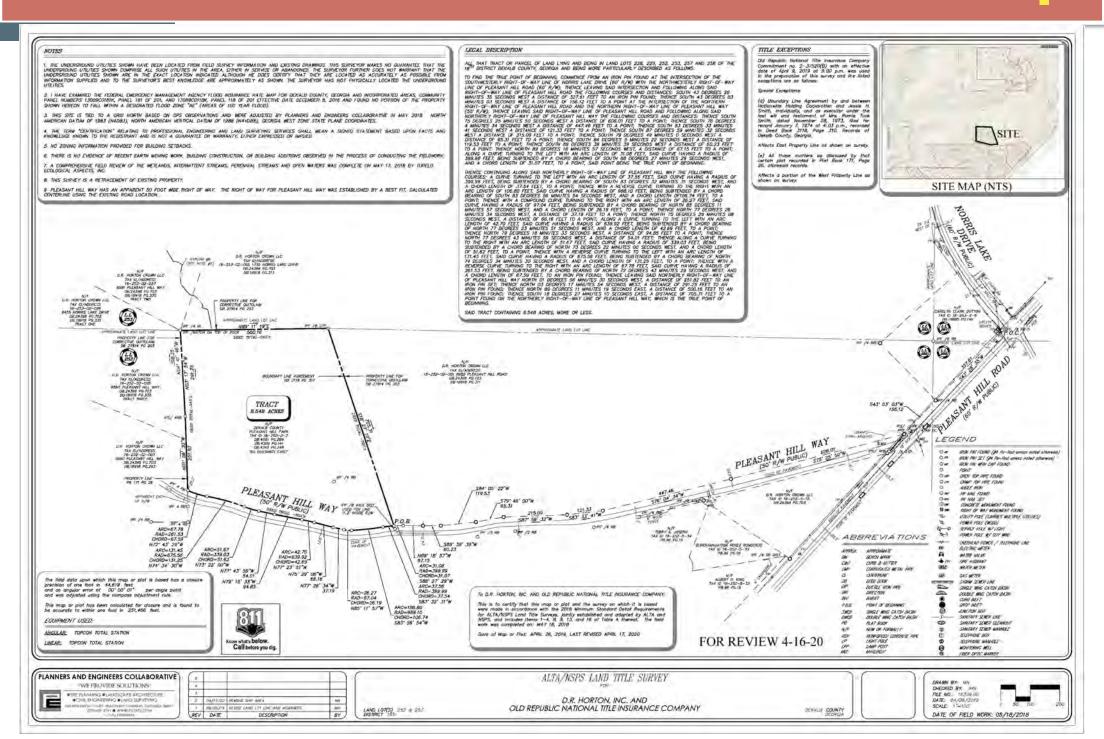
APPLICATION TO AMEND OFFICIAL ZONING MAP OF DEKALB COUNTY, GEORGIA

		Z/CZ No
Date Received:	Application No.:	Filing Fee:
Applicant: D.R. Horton - Crown, LLC		mlb@battlelawpc.com
Applicant Mailing Address: 		
Applicant Phone:404.601.7616		404.745.0045
Owner(s): D.R. Horton - Crown, LLC (If more than one owner, attach as E Owner's Mailing Address: 1371 Dogwood Drive, SW, Conyers, GA 300	E-Mail: xhibit "A")	****
Owner(s) Phone:678.509.0555		866.658.1753
Address/Location of Subject Property: 8400 P District(s): 16th Land Lot(s): 252	leasant Hill Way, Lith	nonia, GA 30058 Parcel(s: <u>16-252-02-002</u>
		ng Category:RNC
Present Land Lise Category Suburban	******	****************
This form must be completed in its entirety before attachments and filing fees identified on the at attachments, shall be determined as incomplete	ore the Planning Dep tachments. An applic and shall not be acco Campaign Contribu	partment accepts it. It must include the cation, which lacks any of the required epted.
must be answered: Have you the applicant made \$250 or more in two years immediately preceding the filling of thi	campaign contributio	ns to a local government official within
contribution was made. 2. The dollar amount and descriptior immediately preceding the filing of	of the local govern n of each campaign o this application and t	ment official to whom the campaign contribution made during the two years he date of each such contribution.
The disclosure must be filed within 10 days after C.E.O. and the Board of Commissioners Dekel	the application is firs County, 1300 Comr	it filed and must be submitted to the merce Drive, Decatur, Ga. 30030.

E.O. and the	Board of Commiss	IODALE TEMAD	Jounty, 1300 Commerce	e Drive, Decatur	r, Ga. 30030.
RObu	nrundo	FUNDERS	in law u	1 6/20	1/2020
NOTARY	59	SALASION ELS	SIGNATURE OF A	PPLICANT / DA	TE
	50	0	02		
03 01 20	20 20	S NOTARL ?	Check One: Owner	XX Agent	
EXPIRATION I	DATE / SEAL		1_2	Contraction of the local data	
	50	Aun O	135		
	330 West Ponce	le Leon Avenue	Soller 100-500 - Decatur	. Georgia - 30030)
	[voice] 404.371.2355	Planning Fakl (4	047 321-4556 [Developme		
	Vieb		w dekalbcountyga.gov/pla		
	Email Ad		development@dekalbcou		
Dago 1 of 2	Chiai At		are veropriner interation of	intyga.gov	Douland 1/1/17
Page 1 of 3					Revised 1/1/17

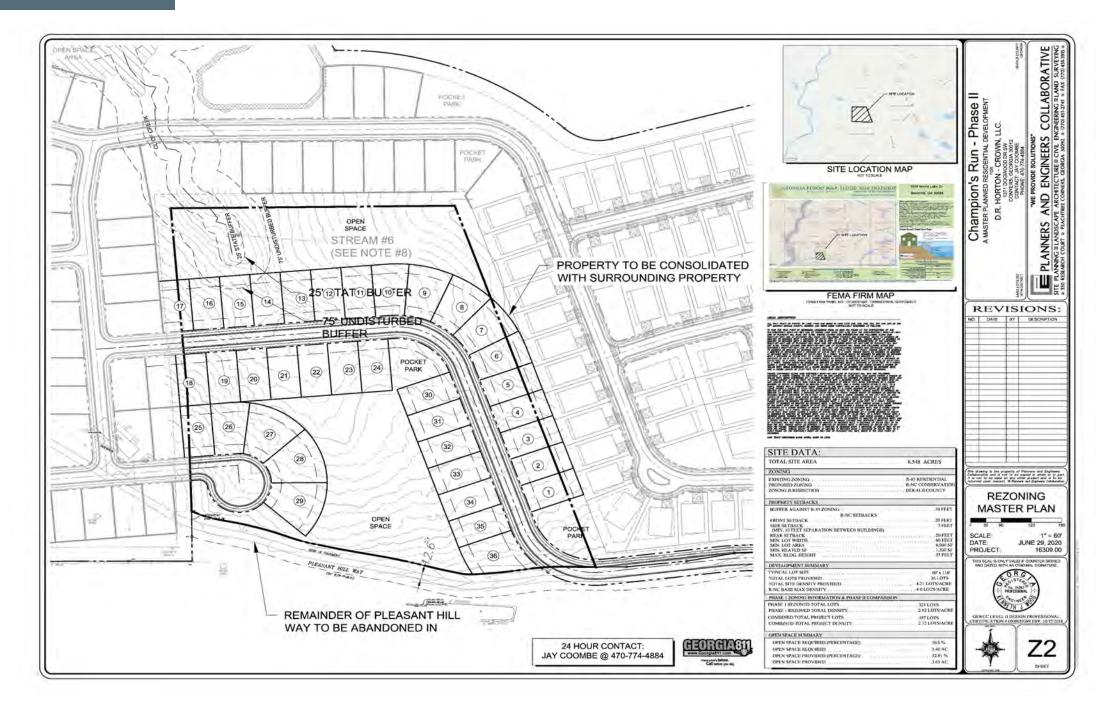
Z-20-1244113

Site Survey



Z-20-1244113

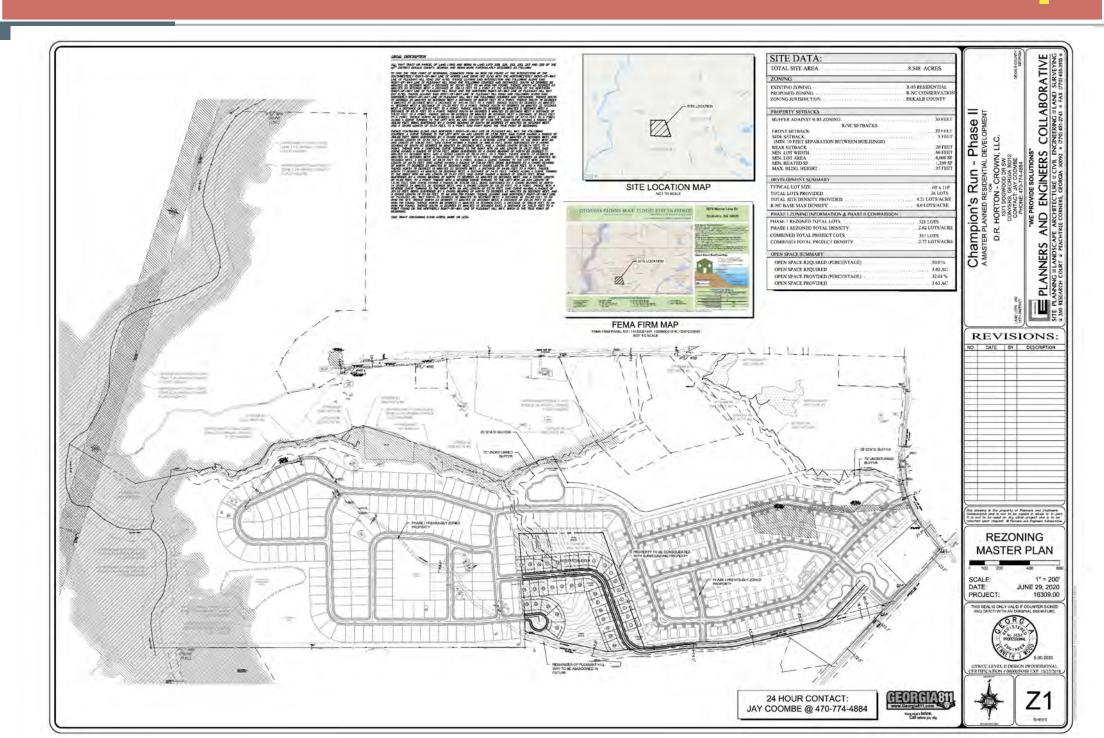
Site Plan



N.6

Z-20-1244113

Overall Site Plan



Z-20-1244113 Proposed Site Elevations











N.6

Z-20-1244113

Aerial

